

Innovative Methods and Products of the "Urbanization and Artificialization" Scientific Expertise Centre

Anne Puissant, Arnaud Le Bris, Vincent Thiérion, Thomas Corpetti, Thibault Catry, Sébastien Gadal, Xavier Briottet, Rémy Cression, Nicolas Baghdadi, Arnaud Sellé

▶ To cite this version:

Anne Puissant, Arnaud Le Bris, Vincent Thiérion, Thomas Corpetti, Thibault Catry, et al.. Innovative Methods and Products of the "Urbanization and Artificialization" Scientific Expertise Centre. Living Planet Symposium 2019, May 2019, Milan, Italy., 2019. hal-02135846

HAL Id: hal-02135846 https://amu.hal.science/hal-02135846v1

Submitted on 21 May 2019

HAL is a multi-disciplinary open access archive for the deposit and dissemination of scientific research documents, whether they are published or not. The documents may come from teaching and research institutions in France or abroad, or from public or private research centers.

L'archive ouverte pluridisciplinaire **HAL**, est destinée au dépôt et à la diffusion de documents scientifiques de niveau recherche, publiés ou non, émanant des établissements d'enseignement et de recherche français ou étrangers, des laboratoires publics ou privés.

Innovative Methods and Products of the "Urbanization and Artificialization" Scientific Expertise Centre

living planet MILAN Symposium 2019

Anne Puissant¹, Arnaud Le Bris², Vincent Thierion³, Thomas Corpetti⁴, Thibault Catry⁵, Sébastien Gadal⁶, Xavier Briottet⁷,

Rémi Cression⁸, Nicolas Baghdadi⁹, Arnaud Sellé¹⁰

- 1. LIVE, CNRS/Univ. Strasbourg, Strasbourg, France.
- 2. LASTIG, CNRS/Univ. Paris-Est, IGN, ENSG, Saint-Mandé, France.
- INRA-USC CESBIO, CNRS/CNES/UPS/IRD, Toulouse, France.
 LETG-Rennes, CNRS/Univ. de Rennes 2, Rennes, France.
- 5. ESPACE-Dev / IRD, Montpellier, France
- 6. ESPACE, CNRS/Univ. Aix-Marseille
- 7. ONERA, Toulouse, France.
- TETIS, CNRS/IRSTEA, Montpellier, France
 Pôle THEIA, IRSTEA / TETIS, Montpellier, France
- 10. Pôle THEIA, CNES, Toulouse, France

1. Background and Objectives of THEIA

The THEIA data and services centre (www.theia-land.fr) is a consortium of 12 French public institutions involved in Earth observation and environmental sciences (CEA, CEREMA, CIRAD, CNES, IGN, INRA, CNRS, IRD, Irstea, Météo France, AgroParisTech, and ONERA). THEIA initiated in 2012 with the objective of increasing the use of space data by the scientific community and the public actors. The first years allowed structuring the national science and user communities, to pool resources to facilitate access to data and processing capacities, to federate various previously unrelated initiatives, and to disseminate the French achievements nationally and internationally.

THEIA is structuring the science community through 1) Scientific Expertise Centres (SEC) to provide the community with tools and treatment methods adapted to different thematic fields; 2) Regional Animation Networks (RAN) to federate users (scientists and public / private actors); 3) the setup of a mutualized Service and Data Infrastructure (SDI) distributed between several centers, allowing access to a variety of products (Figure 1).

The THEIA centre is one of the component of the "Earth System" Research Infrastructure with ODATIS (Data and Service for the Ocean), ForM@Ter (Data and Service for the Solid Earth) and AERIS (Data and Service for the Atmosphere).

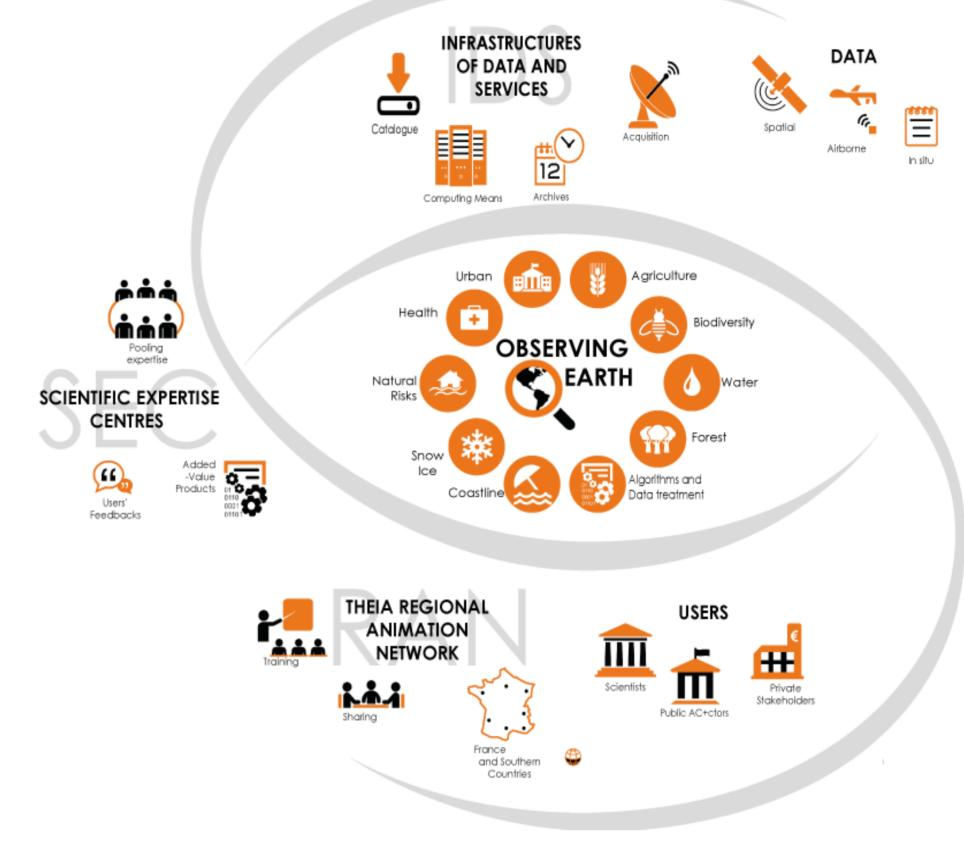


Fig. 1. THEIA's structure and governance scheme

2. Activities of the 'Urban' Scientific Expertise Centres (SEC)

Theid

The "Urban" SEC brings together teams from several research laboratories in France that carry out research and develop innovative data processing methods



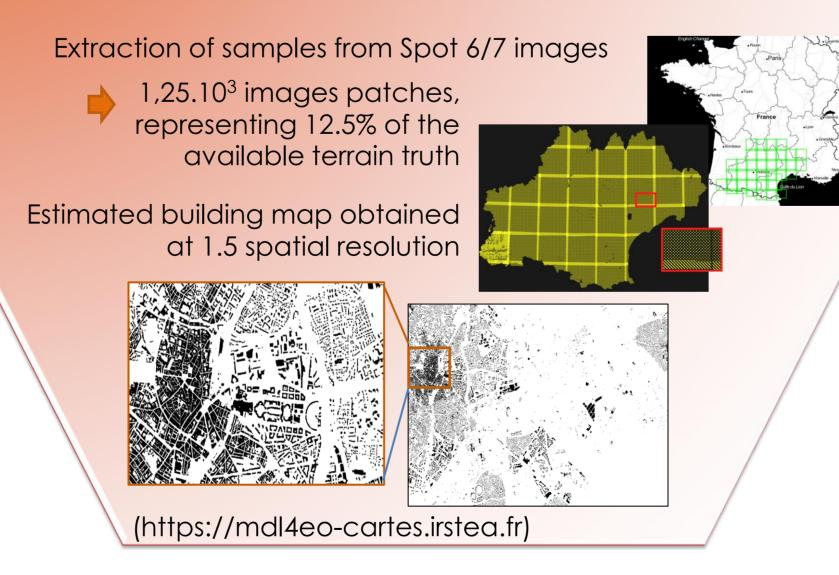
for **urban remote sensing** using optical and SAR sensors. They are working on validation of the urban products provided by the THEIA SDI, and try to demonstrate usertailored applications.

Mapping urban footprint with machine learning algorithm based on object-oriented approach and times series \$2 URB -OPT Classe Nonurbain Urbain Nonurbain (http://a2s-platform.unistra.fr)

Urban footprint

Urban footprint at large scale (1-2m)

Mapping urban buildings with semantic segmentation of **Spot 6/7 images** using deep convolutional neural networks



Relationships between Urban SEC and RANs

to disseminate the outputs to the user communities and to aggregate user needs

...towards a portefolio of complementary urban products,



Urban Vegetation At large scale (50 cm)

Mapping "low "and "high"
vegetation at large scale with Pléiades
imagery combined with LiDAR data and
using deep convolutional neural networks or
machine learning algorithms



(http://www.kermap.com/montpellier/)

Several research developments

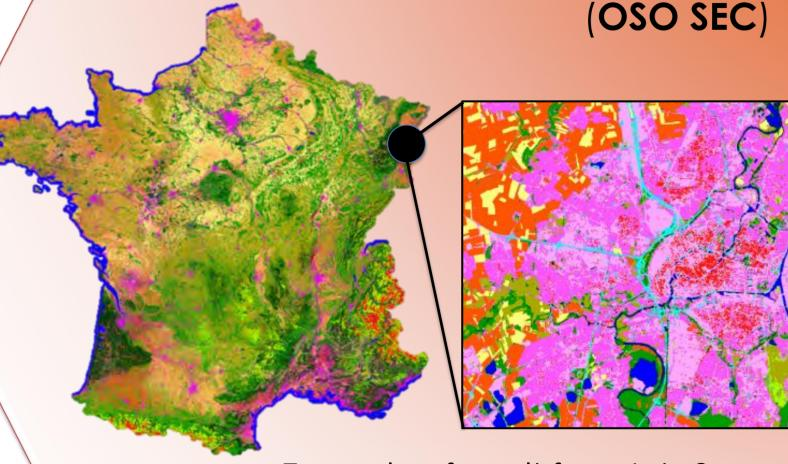
- * Integration of \$1 & \$2 times series in the processing chain for mapping:
- Urban foot print at medium scale
- Urban fabrics

Fusion of Sentinel 2 & SPOT6/7 imagery *

- * Development of a chain to detect changes (bi-date / imCLASS) and to produce automatically Digital Surface Model by using stereoscopic imagery (DSM-OPT).
 - Adaptation to the South *
 Countries with others
 thematic classes

Urban fabric classes

Links with the SEC for land cover (OSO SEC)



Example of result from Iota2
Land cover map on Strasbourg
with urban atlas as samples
to improve the classification
(http://osr-cesbio.ups-tlse.fr/~oso/)