

Impact of drought and site characteristics on vitality and radial growth of Cedrus atlantica Manetti in the Ouarsenis massif (Algeria)

Mohamed Sarmoum, Rafael Navarro-Cerrillo, Frédéric Guibal, Fatiha Abdoun

► To cite this version:

Mohamed Sarmoum, Rafael Navarro-Cerrillo, Frédéric Guibal, Fatiha Abdoun. Impact of drought and site characteristics on vitality and radial growth of Cedrus atlantica Manetti in the Ouarsenis massif (Algeria). AGROFOR - International Journal, 2019, 4 (3), pp.42-52. 10.7251/AGRENG1903042S . hal-02467999

HAL Id: hal-02467999 https://amu.hal.science/hal-02467999

Submitted on 5 Feb 2020

HAL is a multi-disciplinary open access archive for the deposit and dissemination of scientific research documents, whether they are published or not. The documents may come from teaching and research institutions in France or abroad, or from public or private research centers. L'archive ouverte pluridisciplinaire **HAL**, est destinée au dépôt et à la diffusion de documents scientifiques de niveau recherche, publiés ou non, émanant des établissements d'enseignement et de recherche français ou étrangers, des laboratoires publics ou privés.

IMPACT OF DROUGHT AND SITE CHARACTERISTICS ON VITALITY AND RADIAL GROWTH OF *CEDRUS ATLANTICA* MANETTI IN THE OUARSENIS MASSIF (ALGERIA)

Mohamed SARMOUM^{1*}, Rafael NAVARRO-CERRILLO², Frédéric GUIBAL³, Fatiha ABDOUN⁴

 ¹Laboratory of Plant Physiology and Out Soil Culture, Faculty of Natural and Life Sciences, Ibn Khaldoun Tiaret University, Algeria
²Department of Forest Engineering, Group of Evaluation and Restoration of Agricultural and Forestry Systems, DendrodatLab - University of Córdoba, Spain
³Mediterranean Institute of Biodiversity and Marine and Continental Ecology (IMBE), UMR 7263 CNRS-IRD, Aix-Marseille University (AMU), Aix-en-Provence, France
⁴Laboratory of Plant Ecology and Environment, Faculty of Biological Sciences, University of Science and Technology Houari Boumediene (USTHB), Algiers, Algeria *Corresponding author: sarmoum.med82@gmail.com

ABSTRACT

This work investigates the impact of drought and site characteristics on vitality and radial growth of Atlas cedar (Cedrus atlantica Manetti) in Ouarsenis cedar forests (Algeria). The choice of this zone was dictated by the appearance of the phenomenon of decline since the 1980s and the lack of study on this subject. Our hypothesis seeks to understand how climatic factors interacted with site characteristics affected radial growth and vitality of Atlas cedar. We used the dendroecological approach where 09 populations of Atlas cedar distributed on the two cedars of Ouarsenis (Theniet El Had and Ain Antar) and covering a varied range of environmental conditions (substrate, altitude, exposure) were studied. The climatic signal recorded in ring-width series of Atlas cedar trees was investigated by bootstrapped response function over the period 1936-2010. The results show a good agreement between the individual curves and those of mean site chronologies, which reflects the influence of climatic factors on tree radial growth. Atlas cedar is very sensitive to rainfall fluctuations throughout the year. This sensitivity is more pronounced for populations located at low altitude, on steep slopes and on sand stone or marl substrates. The dry years induced a significant radial growth decline and triggered massive tree mortality, particularly in 1983, 1984, 1988, 1994 and 2002. The vitality of the species seems to be conditioned by the frequency of drought years.

Keywords: Atlas cedar, decline, Algeria, radial growth, drought.

INTRODUCTION

There is now a broad consensus that climate change has already affected or is affecting the functioning and production of plant cover, including forest stands (Spathelf *et al.*, 2014). However, the response of forest species is complex and the impact of changing climate conditions on mortality rates observed during the last decade in several species remains poorly understood (Allen et al., 2010). In North Africa, climate has been dominated by drought over recent decades (Touchan et al., 2008). Reduced rainfall during the wet period (October-May) and increased temperatures during the same period would result in an increase in the dryness and summer drought (Dai, 2011). This situation may jeopardize the existence of several species including those that are sensitive to drought (Linares et al., 2011). The Atlas cedar is an endemic species in the highest mountains of Algeria and Morocco where it occupies a very fragmented area (Benabid, 1994). This species fits better in humid and sub-humid bioclimate and is averse to the long and repeated droughts (Ladial et al., 2007). Currently, this species is experiencing severe deterioration marked by a lack of natural regeneration and massive tree mortality, and the absence of silvicultural practices has worsened the situation (Messaoudene et al., 2013). The phenomenon of Atlas cedar decline was first observed in the 1980s, but has become alarming in recent years (Bentouati et Bariteau, 2006). Although the causes of this problem remain uncertain, the hypothesis of impacts of climate change cannot be excluded (Linares et al., 2011; Kherchouche et al., 2013). Drought impact on vitality and radial growth of Atlas cedar has been recently studied (Linares et al., 2013; Slimani et al., 2014). However, these studies have focused on one site, without taking into account the environmental variability. Our project assessed the impact of drought, in addition to other the environmental variables, on the vitality and the radial growth of Atlas cedar through a retrospective approach using tree rings as a recorder of climate signals. We seek to determine whether the impact of drought can be influenced by some site conditions such as altitude, slope and substrate. We also attempt to highlight a possible correlation between drought and the observed cedar decline during several decades.

MATERIAL AND METHODS

Description of the study area

The study was conducted in the Ouarsenis Massif (North West of Algeria) (Figure 1), which houses two cedar forests: "Theniet El Had" (1000 ha) and "Ain Antar" (500 ha). These are natural stands of Atlas cedar developing in substantially variable environmental conditions. The current climate trend is characterized by a decrease in the annual precipitation by ca. 25% and the increase in temperature throughout of the year (Figure 1). This would have increased the length of the dry period and resulted in a shift of bioclimate from sub-humid to semi-arid.

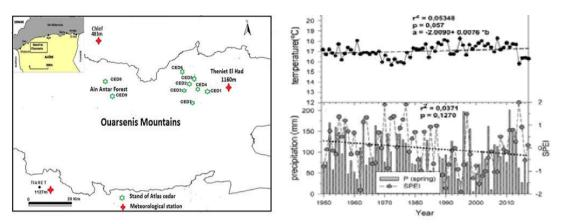


Figure 1.Location of the study area, sites sampled, annual climate trends of mean temperature and total precipitation in the study area and for the period 1950-2010.

Study Material

Nine sites were sampled and analyzed, seven from "Theniet El Had" forest cedar (CED1 to CED7) and two from "Ain Antar" (CED8 and CED9). Site selection was based on the following variables: altitude, slope, exposure and soil type (Table I). At each site, 15 trees from dominant and co-dominant trees were selected and sampled. Two cores were extracted from each tree at a height of 1.30m. The collected samples were processed and analyzed according to standard procedures in dendroecology (Fritts et Swetnam, 1989).

Data processing and analysis

Following fine-sanding, the cores were crossdated by visual comparison under a dissecting microscope using standard dendrochronological techniques (Fritts, 1976).Ring widths were measured using a LINTAB6 measuring table with a resolution of 0.001 mm and the TSAP software (Rinntech [®])to obtain elementary core ring-width series.

Chronology descriptive statistics

For each series, the statistical parameters traditionally implemented in dendrochronology were calculated (Fritts, 1976; Cook et Kairiukstis, 1990):

Expressed population signal (EPS): an EPS value at least 0.85 constitutes an indicator of agreement of the simple chronology variance with that of theoretical population chronology.

Mean sensitivity (MS): calculated for each individual tree and site chronology, considering the absolute relative difference in width from one ring to the next. According to Fritts (1976), threshold of 0.20 defines sensitive (MS >0.20) and complacent (MS<0.20) population.

First-order autocorrelation coefficient (AC): used to estimate the degree of persistence in time series, by calculating the correlation between the time series lagged in time with a lag equal to one year (Fritts, 1976).

Table 1. Site description, geographic coordinates, elevation, aspect, slope, soil and samples. The cedar forest of "Theniet El Had" contains 07 sites (CED1 to CED7) and that of "AinAntar" two sites (CED8 and CED9).

Sites	Coordinates	Elevation (m)	Exposure	Slope %	Soil type	Trees (cores)
CED1	35°53'23''N2°00'02''E	1460	NNE	20-30	Vertisoil	15 (29)
CED2	35°51'44''N1°59'18''E	1520	NE	50-60	Colluvial soil	15 (27)
CED3	35°51'08''N1°57°08''E	1700	Ν	50-60	Colluvial soil	15 (28)
CED4	35°52'06''N1°58'01''E	1325	NE	10-20	Colluvial soil	15 (30)
CED5	35°52'24''N1°58'25''E	1420	NNW	30-40	Colluvial soil	15 (25)
CED6	35°52'35''N1°56'00''E	1420	NW	20-30	Colluvial soil	15 (30)
CED7	35°51'50''N1°57'27''E	1550	SW	50-60	Colluvial soil	15 (23)
CED8	35°53'34''N1°39'25''E	1150	NW	20-30	Lithosoil	15 (29)
CED9	35°53'30''N1°38'48''E	1450	NNW	50-60	Lithosoil	15 (27)

Rings-width standardization

The intent of standardization is to remove non-climatic age trends from ring-width series (Cook *et al.*, 1990). In this paper, we applied two standardization methods; the first one uses a detrending filter with a 20-year window (low-pass filter) to generate indexed series for each population. The second involves Autoregressive modeling (ARMA) and the bootstrapped method to calculate response functions (Guiot, 1986). Standardizations methods were applied using the package PPPbase (Guiot et Goeury, 1996).

Climate-growth relationship

To understand the relationship between tree growth and climate, response functions were developed (Fritts, 1976; Cook et Kairiukstis, 1990). An autoregressive model (ARMA) was selected to prewhiten the series before computing bootstrapped response functions using the package PPPBase (GuiotetGoeury, 1996).

Climate regressors included monthly precipitation (P),maximal (TM) and minimal temperatures (Tm) over a period of 12 months from October of year *t*-*I*toSeptember of year *t*. Climate data used are those of meteorological stations of Tiaret (1936-2010).

Results with the highest correlation coefficients and statistical significance merit further interpretation. Statistical significance depends on the "R / S" ratio which expresses the ratio between the correlation coefficient of the period of verification and its standard deviation. Based on the "R / S" value, four significance levels are defined (Table II). Only response functions whose "R / S" is greater than or equal to 1.96 are significant (p>0.05) and will be discussed in terms of tree-ring to climate relationships.

Table 2. Overall significance of the response functions. (R/S is the ratio between the correlation coefficient of the period of verification and its standard deviation). Are considered significant, the response functions where R / S > 1.98 (95%).

R/S	Code	signification
1.65-1.96	1	90%
1.96-2.58	2	95%
2.58-3.29	3	99%
>3.29	4	99.9%

RESULTS AND DISCUSSION

Ring-width chronologies

The samples were successfully crossdated. During this step, we found difficulties related to the presence of very narrow, incomplete or missing rings, especially near the bark (Figure3). False rings are very rare in chronologies of Atlas cedar. Raw ring-width series show a clear decreasing trend with age and diameter increase. The mean site chronologies exhibit similar growth patterns emphasizing growth increase sequences (1883-1891, 1909-1912, 1928-1932, 1972-1976) and growth decrease sequences (1867-1872, 1876-1881, 1920-1925, 1942-1947, 1958-1961, 1983-1994, 1999-2002). These variations are common to Atlas cedar populations and caused by a common factor (e.g.climate).

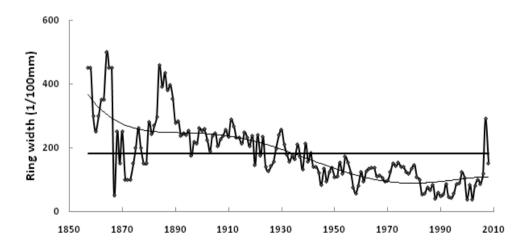


Figure 2.Example of ring-width chronologies of Atlas cedar in Ouarsenis Mountains.

Chronology descriptive statistics

Expressed population signal (EPS) values exceed the threshold of 0.85, suggesting the samples are capturing a common signal at the site. These results support strong correlation and coherence between the chronologies (Table III).

The mean sensitivity (MS) ranges from 0.18 to 0.43 for the individual series and from 0.17 to 0.30 for site chronologies (TableIII). Higher values of mean sensitivity (MS>0.20) are recorded especially at low elevation and/or sandstone and marl substrates (CED1, CED2, CED3, CED4) and high slope (CED9).

First-order autocorrelation coefficients (AC) range from 0.13 to 0.20, indicating a low dependence of current growth on previous year's growth. The longest tree-ring series is 221 years (CED8) and it covers the period 1789-2010.

Radial growth of Atlas cedar in the Ouarsenis Massif seems to be modulated by several environmental factors, including climate, elevation, slope and soil. These factors operate mainly on the water balance in the soil and hence the length of the growing season (Khatouri et Denis; 1990). Considering the agreement between the growth curves of several stands, we can suggest that the factors that govern Atlas cedar radial growth are common and mainly related to climatic factors. These studies support results obtained for this species in Morocco (Till, 1986) and southeastern France (Guibal, 1985).

Sites	Chronology (age)	EPS	Cores MS (Mean)	Site MS	AC
CED1	1857-2010 (153)	0.94	0.25-0.40 (0.32)	0.25	0.162
CED2	1850-2010 (160)	0.87	0.18-0,36 (0.25)	0.19	0.158
CED3	1877-2010 (133)	0.89	0.19-0,27 (0.22)	0.17	0.173
CED4	1930-2010 (81)	0.93	0.29-0.43 (0.33)	0.30	0.203
CED5	1870-2010 (140)	0.89	0.25-0.38 (0.29)	0.27	0.171
CED6	1860-2010 (150)	0.95	0.25-0.41 (0.32)	0.29	0.162
CED7	1891-2010 (119)	0.89	0.19-0.28 (0.23)	0.19	0.186
CED8	1789-2010 (221)	0.92	0.21-0.29 (0.24)	0.20	0.167
CED9	1866-2010 (144)	0.87	0.22-0.29 (0.25)	0.21	0.134

Table 3. Statistical parameters calculated for each site (chronology; Expressed population signal: EPS; mean sensitivity: MS; first order autocorrelation coefficient).

Climate-growth relationship

In all populations precipitation from $October_{t-1}$ to $April_t$ positively correlates ringwidth. Growth is also positively related to August and September precipitation. In contrast, negative relationships are found between May to June precipitation and ring width. Lowland populations (CED1, CED4, CED5 and CED6) are more sensitive to precipitation throughout the year. Minimal temperatures are positively related to radial growth in December and January (CED1, CED3, CED7, and CED9), February (CED2, CED4, CED5, CED6 and CED7) and March (CED5 and CED6) but negatively in November (CED5 and CED7). As for maximum temperatures, they are negatively related to ring width, especially in summer (Figure3).

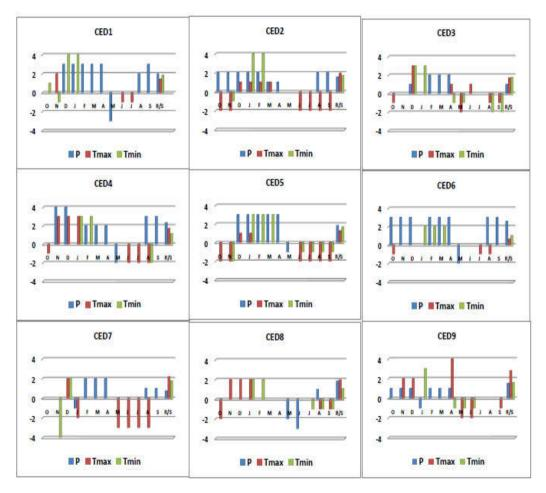


Figure 3. Response functions of Atlas cedar at the 9 sites (1936-2010). Bootstrap values (v) are significant at v > 2. The black bar indicates the relationship with monthly precipitation (P), stoneware with maximum temperatures (Tmax) and the white with the minimum temperatures (Tmin)

Atlas cedar shows a positive relation with precipitation, especially those that precede and coincide with the ring formation. This relationship shows that cedar radial growth is mainly limited by water supply during both the months prior to cambial activity (November to February) and the period of cambial activity (March-April).The positive relation with winter precipitation could be attributed to

water storage in the soil for use during the growing period (Till, 1986). An ongoing cambial activity from August to September could be a possible cause of the positive relationship shown between precipitation and ring width (Ladjal et al., 2007). Temperature, perhaps play a decisive role in Atlas cedar radial growth. Its role is positive in winter but negative in summer. The positive role of winter temperatures can be explained by its influence on photosynthesis during mild sunny winter days. In contrast, the negative effect of high temperatures during the summer underlines the importance of water balance deficit as a result of low precipitation and high temperature (Till, 1986). Touchan et al. (2017) showed that Atlas cedar has positive relationships with winter and spring precipitation and a negative response with spring and summer temperatures. In addition, compared to other species in the study area (Sarmoum et al., 2016; Hibbani et Abdoun, 2018), Atlas cedar growth is closely related to precipitations and appears more sensitive to drought. We found also that populations located at low altitude and/or marl and sandstone substrate are more sensitive to precipitation. This sensitivity is demonstrated by high mean sensitivity coefficients (MS) and a positive relation with precipitation throughout the year.

Impact of drought on radial growth and stands health

The dry years cause a sudden and prolonged decrease in soil water reserves and expose trees at a high risk of water stress, which finds its peak in summer (Ladjal et al., 2007). Several studies have shown that site characteristics help to increase the effect of drought (Kane et al., 2014). We suggest that responses of growth to drought were conditioned by the local site characteristics related to the variability in soil water-holding capacity. The effects of water stress on trees are multiple: combination of a high water deficit and high evapotranspiration may cause a malfunction of the water supply and lead to xylem embolism and cavitation (Meinzer et McCulloh 2013).In species well adapted to high levels of water stress such as Aleppo pine, evapotranspiration is controlled by the opening and closing of stomata when water stress occurs (Borghetti et al., 1998); in this case, the risk of cavitation and embolism of xylem is limited (Martinez-Vilalta et Pinol 2002). However, Atlas cedar continues its physiological activities under high levels of water stress, which increase the risk of xylem embolism (Ladjal et al., 2007; Gaba-Chahboub et al., 2016). The vulnerability of xylem may also change with the age of the tree; older trees are more vulnerable to xylem embolism which could contribute to a gradual loss of functionality of the xylem and thus the mortality of the tree (Linares et al., 2013).Loss of the tree vitality due to water stress decreases tree resistance to pathogens and parasite attacks (Raouault et al., 2006). It therefore seems logical that after long periods of drought, high mortality in forest stands is observed (Cailleret et al., 2014). In the future, the importance of drought as a limiting growth factor is expected to increase in North Africa (Barkhordarian et al., 2013) and extreme events such as droughts will be more frequent (Vizy et Cook 2012). The vitality of Atlas cedar seems to be conditioned by the frequency of drought years.

CONCLUSION

This work was able to highlight the relationship between drought and site characteristics to explain the decline in growth and the loss of vitality in Atlas cedar in the Ouarsenis massif. As a result, the years of drought adversely affected cedar growth, particularly on marl and sandstone substrate and/or low altitude, where massive tree mortalities were recorded over the years 1983, 1984, 1988, 1994 and 2002. It is necessary to establish a surveillance network in all cedar forest affected by decline.

ACKNOWLEDGMENTS

This work was funded by the Algerian Minister of Higher Education and Scientific Research (PNR project). We are also very grateful to Abdelkader MASLOUB from the National Park of Theniet El Had, Algeria, for his valuable assistance during the fieldwork and Khaled TAÏBI from the Ibn Khaldoun University of Tiaret, Algeria, for the revision of the manuscript.

REFERENCES

- AllenC.D., Macalady A.K., Chenchouni H., Bachelet D., McDowell N., et al., (2010). A global overview of drought and heat-induced tree mortality reveals emerging climate change risks for forests. Forest Ecology andManagment,259: 660-684.
- Barkhordarian A., Von Storch H., BhendJ., (2013). The expectation of future precipitation change over the Mediterranean region is different from what we observe. Climatedynamic, 40 : 225-244.
- Benabid A., (1994). Biogéographie, phytosociologie et phytodynamique des cédraies de l'Atlas *Cedrus atlantica* (Manetti). Annales des recherches forestieres du Maroc, 27 : 33-60.
- Bentouati A, Bariteau M. (2006).Réflexion sur le dépérissement du cèdre de l'Atlas dans les Aurès (Algérie). Forêt Méditerranéenne, 27: 317- 322.
- Borghetti M., Cinnirella S., Magnani F., Saracino A., (1998).Impact of long-term drought on xylem embolism and growth in *Pinushalepensis* Mill. Trees,12: 187-195.
- Cailleret M., Nourtier M., Amm A., Durand-Gillmann M., Davi H., (2014).Drought-induced decline and mortality of silver fir differ among sites in southern France. Annals Forest Sciences,71 : 643-657.
- Cochard H. (1992). Vulnerability of several conifers to air embolism. Tree Physiology, 11: 73-83.
- Cook E., Briffa K., Shiyatov S., Mazepa V.(1990).Tree rings standardization and growth-trend estimation. InMethods ofdendrochronology: Applications in the environmental sciences, EdsCook E.andKairiuktis A.Kluwer Academic Publ, New York, pp104-123.
- Dai A. (2011).Characteristics and trends in various forms of the Palmer Drought Severity Index during 1900–2008. JGeoRes, 116: D12115,doi:10.1029/2010JD015541.

Fritts H. C., (1976). Tree-rings and Climate. Academic Press, London, 534p.

- Fritts H. C., Swetnam T. W., (1989).Dendroecology: A tool for evaluating variations in past and present forest environments. Advances Ecology Research, 19: 111-188.
- Gaba-Chahboub H., Lamhamdi M.S., Abrous-Belbachir O., (2016). Effet de l'inoculation ectomycorhizienne en pépinière sur la croissance et la nutrition des plants du cèdre
- de l'Atlas en Algérie. Bois et forêts des tropiques, 330 (4) : 57-67.
- Génova M., (2012). Extreme pointer years in tree-ring records of central Spain as evidence of climatic events and the eruption of the Huaynaputina Volcano (Peru, 1600 AD).Climate Past, 8: 751-764.
- Guibal F.(1985). Dendroclimatologie du cèdre de l'Atlas (*Cedrusatlantica*Manetti) dans le Sud-Est de la France. EcologieMediterranéen, 11: 87-03.
- Guiot J., Goeury C. (1996).PPPBase, a software for statisticalanalysis of paleoecological and paleoclimatological data. Dendrochronologia, 14 : 295-300.
- Hirche A., Boughani A., Salamani M. (2007). Evolution de la pluviosité annuelle dans quelques stations arides algériennes. Sécheresse, 18 : 314-320.
- Ificene-Habani N., Abdoun F. (2018). Croissance radiale et réponse au climat du pistachier de l'Atlas (PistaciaatlanticaDesf.) dans le Parc national de Theniet El Had (Algérie). Bois et forêts des tropiques, 335 : 3-13.
- Kane J. M., Kolb E. T., McMillinD. J. (2014).Stand-scale tree mortality factors differ by site and species following drought in southwestern mixed conifer forests. Forest Ecologyand Management,330: 171-182.
- Khatouri M., Dennis B. (1990).Growth-and-yield model for uneven-aged *Cedrusatlantica* stands in Morocco. ForestEcology andManagement,36: 253-266.
- KherchoucheD., Kalla M., Gutiérrez E., Briki A., Hamchi A. (2013).La sécheresse et le dépérissement du cèdre de l'Atlas (*Cedrusatlantica*Manetti) dans le massif du Belezma (Algérie). Sécheresse, 24: 129-137.
- Ladjal M., Delouche N., Huc R., Ducrey M. (2007). Effects of soil and air drought on growth, plant water status and leaf gas exchange in three Mediterranean cedar species: *Cedrus atlantica*, *C. brevifolia* and *C. libani*. Trees,21: 201.
- LefebvreH., (1900) .Les forêts de l'Algérie. University of California Library, 246p.
- Linares J. C., Taïqui L.,Sangüesa-Barreda G., Ignacio Seco J., Camarero J. J. (2013).Age-related drought sensitivity of Atlas cedar (*Cedrusatlantica*) in the Moroccan Middle Atlas forests.Dendrochronologia, 31: 88-96.
- Martinez-Vilalta J., Sala A., Pinol J. (2002). The hydraulic architecture of Pinaceae a review. Plant ecology, 171: 03-13.
- Meinzer F.C., McCulloh K.A. (2013).Xylem recovery from drought-induced embolism: where is the hydraulique point of no return? Treephysiology 33: 331-334.

- Messaoudene M., RabhiKh., Megdoud A., Sarmoum M., Dahmani-Megrerouche M. (2013). Etat des lieux et perspectives des cédraies algériennes. ForetMediterranéenne, 34:1-8.
- Navarro-Cerrillo R. M., Manzanedo R. D., Bohorque J., Sánchez R., Sánchez J., de Miguel S., Solano D., Qarro M., Griffith D., Palacios G. (2013).Structure and spatio-temporaldynamics of cedar forests along a management gradient in the Middle Atlas, Morocco.ForestEcology and Management,289 : 341-353.
- Raouault G., Candau J. N., Lieutier F., Nageleisen L.M., Martin J. C., Warzée N., (2006).Effects of drought and heat on forest insect populations in relation to the 2003 drought in Western Europe.Annals Forest Sciences, 63: 613-624.
- Sari Dj. (1977). L'Homme et l'érosion dans l'Ouarsenis. SNED, Alger, 648p.
- Sarmoum M., Guibal F., Abdoun F. (2016). Effet des facteurs stationnels sur la croissance radiale et la réponse du pin d'Alep au climat dans le massif de l'Ouarsenis, Algérie. Bois et Forêts des Tropiques, 329 (3) : 17-27. http://bft.cirad.fr/cd/BFT_329_17-27.pdf
- Schweingruber F. H., Eckstein D., Serre-Bachet F., Bräker O. U. (1990).Identification, presentation and interpretation of event years and pointer years in dendrochronology.Dendrochronologia, 8: 9-38.
- Slimani S., Derridj A., Gutierrez E. (2014). Ecological response of *Cedrusatlantica*to climate variability in the Massif of Guetiane (Algeria). Forest Systems, 23(3): 448-460.
- Spathelf P., MaatenE.V. D., Maaten-Theunissen M.V. D., Campioli M., Dobrowolska D., (2014). Climate change impacts in European forest: the expert views of local observers. Annals Forest Sciences,71: 131-137.
- Till C., (1986). L'influence des facteurs écologiques sur l'épaisseur des cernes du Cèdre de l'Atlas (*Cedrusatlantica* (End.) Carrière) au Maroc. EcologieMediterranéene, 12: 33-47.
- Touchan R., Anchukaitis K. J., Meko D. M., Attalah S., BaisanC., Aloui A., (2008).Long term context for recent drought in northwestern Africa, GeographicResearch Letters35: doi:10.1029/2008GL034264.
- Touchan R., Anchukaitis K. J., Meko D. M., Kerchouche D., Slimani S. *et al.*, (2017). Climate controls on tree growth in the Western Mediterranean. The Holocene, 27: 1429-1442.
- VizyE. K., CookK. H., 2012. Mid-twenty-first-century changes in extreme events over northern and tropicalAfrica. Journal of Climate, 25 : 5748-5767.