

Coding for Life: Designing a Platform for Projecting and Protecting Global Biodiversity

Mark C. Urban, Justin M. J. Travis, Damaris Zurell, Patrick L. Thompson, Nicholas W. Synes, Alice Scarpa, Pedro R. Peres-Neto, Anne-Kathleen Malchow, Patrick M. A. James, Dominique Gravel, et al.

▶ To cite this version:

Mark C. Urban, Justin M. J. Travis, Damaris Zurell, Patrick L. Thompson, Nicholas W. Synes, et al.. Coding for Life: Designing a Platform for Projecting and Protecting Global Biodiversity. Bioscience, 2022, 72 (1), pp.91-104. 10.1093/biosci/biab099. hal-03426486

HAL Id: hal-03426486 https://amu.hal.science/hal-03426486

Submitted on 12 Nov 2021

HAL is a multi-disciplinary open access archive for the deposit and dissemination of scientific research documents, whether they are published or not. The documents may come from teaching and research institutions in France or abroad, or from public or private research centers.

L'archive ouverte pluridisciplinaire **HAL**, est destinée au dépôt et à la diffusion de documents scientifiques de niveau recherche, publiés ou non, émanant des établissements d'enseignement et de recherche français ou étrangers, des laboratoires publics ou privés.

Coding for Life: Designing a Platform for Projecting and Protecting Global Biodiversity

MARK C. URBAN®, JUSTIN M. J. TRAVIS, DAMARIS ZURELL®, PATRICK L. THOMPSON, NICHOLAS W. SYNES, ALICE SCARPA, PEDRO R. PERES-NETO, ANNE-KATHLEEN MALCHOW, PATRICK M. A. JAMES, DOMINIQUE GRAVEL, LUC DE MEESTER, CALUM BROWN, GRETA BOCEDI, CÉCILE H. ALBERT, ANDREW GONZALEZ, AND ANDREW P. HENDRY

Time is running out to limit further devastating losses of biodiversity and nature's contributions to humans. Addressing this crisis requires accurate predictions about which species and ecosystems are most at risk to ensure efficient use of limited conservation and management resources. We review existing biodiversity projection models and discover problematic gaps. Current models usually cannot easily be reconfigured for other species or systems, omit key biological processes, and cannot accommodate feedbacks with Earth system dynamics. To fill these gaps, we envision an adaptable, accessible, and universal biodiversity modeling platform that can project essential biodiversity variables, explore the implications of divergent socioeconomic scenarios, and compare conservation and management strategies. We design a roadmap for implementing this vision and demonstrate that building this biodiversity forecasting platform is possible and practical.

Keywords: biodiversity, forecasting, global change, modeling, mechanistic

degradation, overexploitation, and species invasions threaten biodiversity worldwide (Ceballos et al. 2015, Urban 2015). These threats are reorganizing biological communities, threatening a million species with extinction, and altering ecosystems through loss of key species and altered nutrient and energy flows (Ceballos et al. 2015, Urban 2015, IPBES 2019). The resultant biodiversity loss and ecosystem collapse are reducing nature's contributions to human health, wellbeing, and economy (Costanza et al. 2014) and causing a growing sense that humankind has surpassed the planetary boundaries for maintaining life on Earth (Rockström et al. 2009). Therefore, protecting and restoring biodiversity constitutes one of the greatest challenges for science in the twenty-first century.

The Intergovernmental Science-Policy Platform on Biodiversity and Ecosystem Services (IPBES 2019) recently issued a dire assessment of global biodiversity and the efforts required to protect it. The assessment concluded that efforts to conserve biodiversity are falling far short of international goals and needs. Furthermore, the IPBES expressed low confidence in the current capacity to project biodiversity changes and their responses to divergent future scenarios and mitigation strategies (IPBES 2019). Unlike climate science, biologists have not devoted substantial resources

to developing shared and comprehensive modeling frameworks to project future biodiversity change (Urban 2019). Therefore, the world lacks the predictive infrastructure needed to address a rapidly accelerating biodiversity crisis.

An important action urgently needed to prevent further biodiversity loss entails developing accurate models to forecast future biodiversity change, highlight data needs, guide effective conservation strategies, and prioritize conservation of the most threatened species and ecosystems. Owing to the manifold, multiscale, and nonlinear ways humans disrupt nature (Gilman et al. 2010), process-based modeling efforts are particularly needed to unravel the complex feedbacks between threats and biodiversity responses and reveal unrecognized threats to biodiversity. Such knowledge can inform effective conservation strategies and prevent wasting limited resources (Barbier et al. 2018) on otherwise resilient species and ecosystems (Parmesan 2014). Whereas most conservation efforts currently respond to short-term threats (Baillie et al. 2004, Pereira et al. 2013), conservation also needs to focus on evidence-based, proactive measures that prevent biodiversity from becoming critically endangered in the first place.

We review current efforts to model, project, and mitigate biodiversity loss and find critical deficiencies in modeling efforts and forecasting accuracy that increase uncertainty and contribute to inaction. To address these shortcomings, we design and present a comprehensive platform for predict-ing and preventing biodiversity loss, define essential stan-dards, and outline practical recommendations for effective implementation. We argue that investing in a biodiversity projection platform now would facilitate the design of strat-egies that protect most of the remaining biodiversity and critical ecosystem services despite accelerating threats.

Current efforts to predict nature

To understand the current state of biodiversity prediction, we review models readily accessible to scientists, conservation professionals, managers, and policymakers for projecting future biodiversity change under different human distur-bance scenarios by gathering information via a systematic keyword literature search (see the supplemental material), expert knowledge, and published reviews (Hoban et al. 2012, Evans et al. 2013, Lurgi et al. 2015, Cabral et al. 2017, Norberg et al. 2019). We define biodiversity projection models as algo-rithms that project biological responses to external drivers such as land use and greenhouse gas emissions. We include models that predict a wide range of biological responses, including genetics, traits, population abundances, species diversity, and ecosystem properties. These responses are modeled in ways that range from highly complex and mecha-nistic (e.g., physiological models) to simple and correlational (e.g., species distribution models), which are then altered to explore future outcomes. We exclude system-specific frame-works that inform particular questions or species but cannot be easily modified to address others, but acknowledge their important insights for individual questions.

We found 50 models that met our search criteria (see the supplemental material). Two evaluators independently read pertinent publications and manuals on each model, catego-rized them along multiple dimensions, and then resolved any conflicts. We evaluated the degree to which models incorporated six key biological processes that enhance real-ism and predictive accuracy (Gilman et al. 2010, Hoffmann and Sgro 2011, Urban et al. 2016), including physiology, demography, dispersal, species interactions, evolution, and other responses to environmental variation (Urban et al. 2016). We next evaluated if model outputs aligned with the essential biodiversity variables (EBVs) developed to define key measurements needed for global monitoring efforts (Pereira et al. 2013). We also evaluated the degree to which inexperienced users can adapt models to new species, systems, and questions.

We found that most biodiversity models omit key bio-logical processes (figure 1) such as species-specific disper-sal, biotic interactions, or adaptations that could mediate biodiversity responses to perturbations such as climate change (Buckley et al. 2010, Gilman et al. 2010, Urban et al. 2016). However, models lacking these key processes are routinely used to inform decision-making. The most popular and accessible approaches apply species distribution models (e.g., Maxent-based approaches; Phillips et al. 2006),

to extrapolate correlations between contemporary species distributions and environments to project future responses. Phenomenological models that use algorithms such as Maxent are simpler to fit with existing data and can perform sufficiently well for short time horizons or when little is known about an organism's biology. These simple models have been widely adopted by managers that need readily accessible tools to make conservation decisions. However, models that incorporate even limited biological information generally outperform correlative approaches over longer time horizons and as underlying mechanisms become more diverse or interactive (Zurell et al. 2016). For example, mechanistic models consistently predicted species' range dynamics over longer horizons, whereas statistical models became increasingly inaccurate (Pagel and Schurr 2012).

Despite their many advantages, mechanistic models remain underused. Existing mechanistic models usually focus on one or a few key processes (figure 1), with a few exceptions incorporating multiple biological mechanisms, including sPEGG (Okamoto and Amarasekare 2017), Nemo (Guillaume and Rougemont 2006), and RangeShifter (Bocedi et al. 2014, Bocedi et al. 2021). Many mechanistic models cater to specific taxa (e.g., trees), include few essential processes, or require specialized programming skills to modify them (figure 1). General mechanistic models of biomass and energy have been created that depict ecosystem functioning (Harfoot et al. 2014), but their outputs cannot easily be resolved into finer biodiversity details, such as species abundances, diversity, and interactions.

Most biodiversity models address specific questions for particular species and ecosystems and do not interact with each other, nor are they easily modified to apply to other systems. Such models were not designed to interface with Earth system models. Consequently, existing biodiversity models cannot be applied effectively to investigate large-scale and dynamic interactions among biodiversity and drivers such as climate and land-use change (Clark et al. 2001, Gilman et al. 2010, Hoffmann and Sgro 2011, Urban et al. 2016).

Most models predict only a subset of the EBVs expected to encapsulate the major dimensions of biodiversity change. For instance, genetic models project future genetic variation and adaptations, demographic models project population abundances of single species, and community models project community richness and composition. A few more sophisticated models predict a greater range of dimensions but are often restricted to particular taxa (e.g., trees in TreeMig, Lischke et al. 2006). Understanding how humans shape the many layers of biodiversity currently requires multiple models, each with different data needs, modeling languages, and configurations, and substantial postprocessing of outputs.

If diverse users cannot access, adapt, integrate, and apply models to new problems, then even the best models are unlikely to be adopted widely to promote the best conservation and management solutions. We found that model platforms vary in their accessibility to nonexperts and adaptability for alternative species, ecosystems, and questions. For

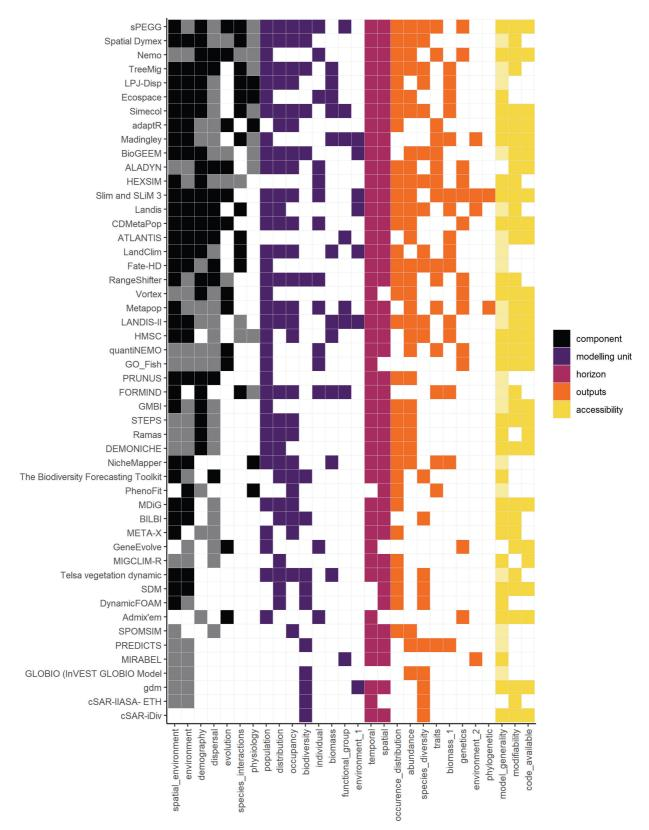


Figure 1. Current biodiversity projection models and their characteristics. We assessed from left to right how models incorporated six important biological processes, the levels of biodiversity modeled, incorporation of spatial or and temporal components, essential biodiversity indicators returned as outputs, and model generality, modifiability, and open access. More sophisticated incorporation of mechanistic components and greater accessibility indicated by darker shading. Models are ordered from bottom to top on the basis of the number of components incorporated and their sophistication.

example, some species distribution and genetic models can be modified for any species or system and are applied widely. However, potentially more accurate mechanistic models are often specific to particular species or taxonomic groups, and modifying them to apply to new systems or circumstances is usually difficult. Therefore, the current penchant for phenomenological, correlative models likely reflects not just missing biological data for parameterization (Urban et al. 2016) but also the limited availability of flexible and easily modified mechanistic models.

Overall, we find that current biodiversity models generally lack the biological realism, adaptability, interoperability, and integration needed to address the complexities of the biodiversity crisis. We propose one universal modeling platform that would facilitate seamless integration and application to a multitude of systems, species, and uses.

Toward a universal biodiversity projection platform A

universal biodiversity projection platform is needed to advance biodiversity understanding, prediction, conservation, management, assessment, and policy solutions (figure 2). Like the trusty Swiss Army knife and its diverse tools, this platform would harmonize existing modeling frameworks and enable projections that are both sophisticated and adaptable to the full range of fundamental and applied biodiversity questions. We envision that such a platform would be a quantum leap forward compared with our current toolbox of individual models. First, one is more likely to use an existing, comprehensive Swiss Army knife rather than cobble together various independent tools. Second, users can select from the most relevant tools to meet individual needs rather than always needing to recreate existing tools. Third, integrating tools into one platform promotes their interactions and feedbacks with each other and with external drivers. Fourth, differences among divergent modeling types (e.g., correlative and mechanistic) can suggest information about underlying process and inspire more sophisticated approaches. Fifth, combining the available model types into ensembles often increases predictive accuracy. Sixth, by having an open-access platform, a diverse community of developers and users can efficiently contribute to building and integrating models and sharing data, parameterizations, and intellectual developments.

We next define a set of objectives for this platform. A unified biodiversity projection platform should improve projection accuracy and certainty relative to existing approaches; flexibly adapt to any species, system, scale, or region; facilitate model optimization and comparison; prioritize data needs; integrate model validation and monitoring; facilitate transparency and collaboration; and enable cost-effective design and evaluation of management solutions. To support these seven objectives, we delineate 16 design principles found in bold throughout the text and outlined in table 1.

Improving accuracy and certainty. A biodiversity platform that integrates diverse modeling types, including statistical and

mechanistic biological models and Earth systems models, can improve both accuracy and certainty, by which we mean high precision and confidence in projections. Therefore, our first design principle (table 1) is that biodiversity models should be made realistic by including biological mechanisms and understanding. We define realism as incorporating biological processes into models as opposed to using correlations. Incorporating realism is challenging when faced with model structural uncertainty and when biological parameters are scarce or uncertain (Urban et al. 2016). We aim to advocate for mechanistic representations as much as possible but realize that, at times, correlative approaches will be useful and perhaps the only way forward when we do not yet know how to model key biological processes. The platform could address this issue, however, by combining insights from both statistical and mechanistic approaches (Buckley et al. 2010, Hartig et al. 2011).

A biodiversity projection platform should also enable seamless integration with Earth system drivers, such as climate, land-use change, and socioeconomic models (Clark et al. 2001, Rounsevell et al. 2014, Adam et al. 2015). Few biodiversity models currently account for such drivers even though these drivers interact strongly with biodiversity change (Lovejoy and Nobre 2018, Newbold 2018). Figure 3 illustrates one example for how to couple models of land-use drivers and biodiversity, and how feedbacks between the two can generate substantially different outcomes than when modeled individually. This integrated model of climate change, land use, and a climate-sensitive crop pollinator produced stronger impacts from climate change on biodiversity relative to projections from uncoupled models. As climate change reduced pollinator abundances, crop yields decreased. Lower crop yields increased demand for agricultural land, prompting subsequent conversion of natural lands into agriculture and reduced biodiversity in natural areas. The takeaway from this exercise is that interactions between biodiversity and land-use decisions generate different outcomes than when modeled separately, but these interactions are usually ignored (Albert et al. 2020). For example, although 35% of global food production depends on pollinators, most risk assessments neglect feedbacks between pollinator dynamics and agricultural land-use decisions (Prestele et al. 2021). Even if these specific results require validation with future data, integrating drivers and biodiversity models will be necessary to project their joint dynamics accurately.

An integrated platform also can account for error propagation across all steps of the predictive process so as to represent uncertainties more faithfully (Yates et al. 2018). Otherwise, errors at one stage do not affect or interact with errors at later stages, often providing an overly optimistic and unrealistic interpretation of model certainty (Nicol et al. 2019).

Enhancing flexibility. A universal biodiversity projection platform should be flexible enough to model all species, ecosystems, regions, and socioeconomic scenarios. Modularity

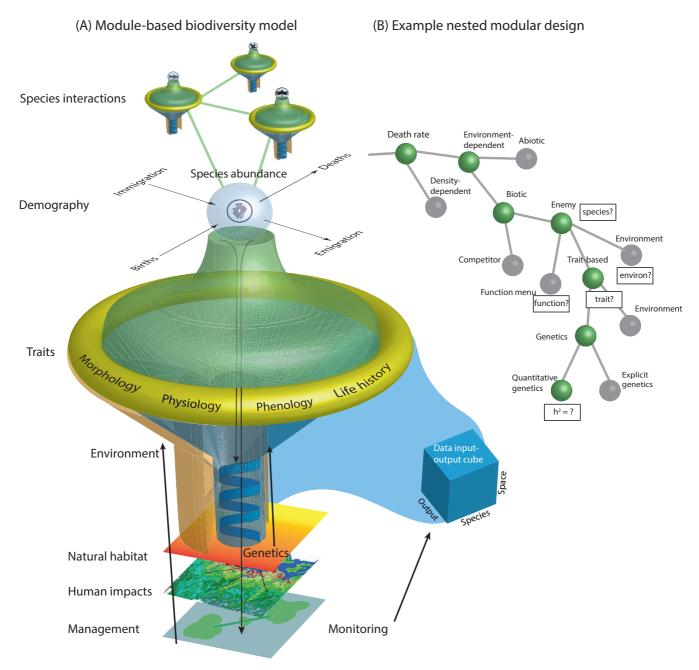


Figure 2. A universal biodiversity projection platform would project changes in species abundances, traits, genetics, and associated environmental impacts. The basic model begins with the environment, which varies in space (the bottom orange to yellow heat map) and can change through time naturally but also through human impacts and management actions with bottom layers indicating human impacts (e.g., urbanization) and management strategies (e.g., reserve design). The environmental layers interact with the genome (the blue funnel) to determine traits from the yellow ring (e.g., physiology and phenology) as shown by arrows. These traits in turn combine (the green funnel) to determine demographic inputs (births, immigration) and outputs (deaths, emigration). Each species is embedded in an interaction network (a). Arrows inside the funnel indicate how changes in species abundances feed back to alter genetics and the environment. Managers can design mitigation measures and test them with the modeling framework (e.g., corridors linking green habitats). Essential biodiversity variables are entered from monitoring and recorded in a data cube (light blue). The platform would follow a nested modular design (b), such that users can choose from multiple options that then reveal additional options and ultimately input parameters. An example nested set of options is presented here to inform the death rate of a focal species. In this case, a user selected the green-highlighted nodes to model a species with a death rate that depended on an enemy species. This interaction was also determined by trait variation in the prey species that was underlain by quantitative genetic variation, which has the potential to evolve through a nonzero heritability (h²).

Design principle	Design objectives	Description	Enables	Requires
Biological realism	Accuracy and certainty, flexibility, optimization and comparison	Incorporates key biological processes that shape how biodiversity responds to environmental variation	Projections that include biological processes, and therefore capture causation, rather than relying on correlations which might be specific to current observations	Mechanistic sub-models that can be used when data is available; should interact with statistical models to provide enhanced flexibility
Error propagation	Accuracy and certainty, transparency and collaboration, solutions	Errors often interact with other errors during model runs, and therefore, models should propagate errors appropriately, which might not be possible when combining standalone model outputs	An accurate representation of uncertainty	Platform that propagates errors across submodules
Cointegration with Earth system drivers	Accuracy and certainty, flexibility, transparency and collaboration, solutions	Models feedbacks with major Earth-systems models, including climate, land use, and other ecosystem models	Modeling of feedbacks between biodiversity, Earth- system, and socioeconomic models and broad-based optimization and feasibility assessments	Common input and output currencies and other coordinated features (e.g. spatial/temporal scales)
Nested modularity	Accuracy and certainty, flexibility, optimization and comparison, transparency and collaboration	Submodels can be easily added, exchanged, expanded, simplified, or removed	Model comparison and ensemble-forecasting	Hierarchical submodels that can be turned on or off according to user needs
Scalability	Accuracy and certainty, flexibility, validation	Data and processes that are available or operate at different scales can be scaled appropriately to operate within the modeling framework	Input of data and processes of varying resolutions	Procedures to upscale and downscale state variables
Optimization	Accuracy and certainty, optimization and comparison, validation, solutions	Optimal model structure and parameterization for maximal accuracy and minimal uncertainty based on validation with observed data; it might include procedures to optimize unknown parameters	Finding the model and parameters that produce the most accurate and certain projections	Platform that produces models of varying structure and complexity. Might include adaptive management and artificia intelligence.
Ensemble projections	Accuracy and certainty, validation, transparency and collaboration	By enabling models of varying structure and complexity, a platform can produce multiple models that can be compared and combined to improve accuracy	Ensemble projections that often demonstrate enhanced performance over independent models	Platform that easily produces models of varying structure and complexity
Simplification	Optimization and comparison, solutions	Model structure is simplified on the basis of user-defined criteria, including performance, parameter or structural sensitivity or uncertainty, and costs of parameter estimation	Sensitivity, cost-benefit, and validation analyses	Multi-model system and techniques to assign cost to additional complexity
Prioritizing data needs	Supporting and informing data collection	Model sensitivity and uncertainty is used to prioritize which parameters should be collected or improved	Cost-effective data collection	Multiple parameterizations to assess model sensitivity
Essential biodiversity variables	Optimization and comparison, validation, transparency and collaboration, solutions	A standardized data hyper- cube of biodiversity state variables developed in tandem with monitoring outputs	Standardized model inputs and outputs and adaptive feedbacks with validation from global monitoring networks	Standardized "data hyper- cube" of predictions that are designed for inter- model interoperability
Open access	Transparency and collaboration	Users can run, share, modify, and contribute their own subroutines	Widespread use, coordinated enhancement of modeling effort, efficient development by users, and transparent understanding of model outcomes	Open use standards
Reproducibility	Accuracy and certainty, optimization and comparison, transparency and collaboration	Version control practices implemented such that the same code can be run and re-run and obtain the same outcomes	Outcomes can be repeated and traced back to model structure	Version control
Community	Optimization and comparison, transparency and collaboration, solutions	An organizing structure for biodiversity projections and the scientists that contribute them	Collaboration and synthetic understanding of global impacts and intersectoral impacts	Platform and organization that unites research and researchers

Design principle	Design objectives	Description	Enables	Requires
Codesigned with users	Transparency and collaboration, solutions	Platform is codeveloped with land managers, policymakers, and stakeholders from the start to promote its usefulness for finding biodiversity solutions	Rapid adoption by conservation practitioners	Co-development of platform structure, outputs, and user-enabled features
Facilitate global assessments	Optimization and comparison, transparency and collaboration, solutions	Enables standardized comparisons across scenarios and joint biodiversity-socioeconomic scenario development	A more cohesive and accurate assessment of global trends and policies	Standardized use and development of scenarios
Design and test conservation strategies	Solutions	Modules allow for creating and comparing different conservation strategies in silica	Effective, efficient, and less costly exploration of conservation solutions	Ability to construct conservation strategies within the modeling framework; use decision theory and artificial intelligence for particularly complex problems

addresses this objective by providing users with a toolbox of modeling options to adapt to their individual needs and to facilitate intermodel comparisons (figure 2b; Golding et al. 2018). For instance, one application might combine modules on land use, species interactions, and demography, whereas another application links statistical species distributions to a mechanistic dispersal module to project range dynamics during climate change (Engler et al. 2009). A nested design further enhances flexibility by offering a hierarchy of modular choices (figure 2b). For example, within a biotic interaction module, users might also choose competition, predation, or mutualism. Within each interaction type, users might choose among different ways to model that interaction and whether the environment or genetics affects the interaction. Therefore, a biodiversity platform with nested modularity allows users to combine, exchange, expand, simplify, and exclude available modules and submodules to enable projections finely tuned to particular species, ecosystems, regions, and scenarios.

Biological processes operate at divergent spatial and temporal scales, and data are often available at different temporal and spatial resolutions. A universal biodiversity platform should feature scalability so that it can accommodate these scale mismatches via downscaling or upscaling of data layers.

Facilitating optimization and comparison. By providing diverse models, a universal platform facilitates model optimization. An optimal model depends on the question of interest but is generally the one that best predicts out-of-sample observations from different regions or time periods and therefore relies on causal mechanisms rather than correlations (Dietze et al. 2018, Urban 2019). Model projections become more accurate and precise when the modeling process includes dynamic feedbacks among the processes of model development, validation, and revision (Urban et al. 2016, Dietze et al. 2018). Therefore, the initial model reveals data needs, scientists improve estimates of sensitive or poorly defined parameters, models are reparameterized or revised and rerun, and the cycle continues as new observations challenge

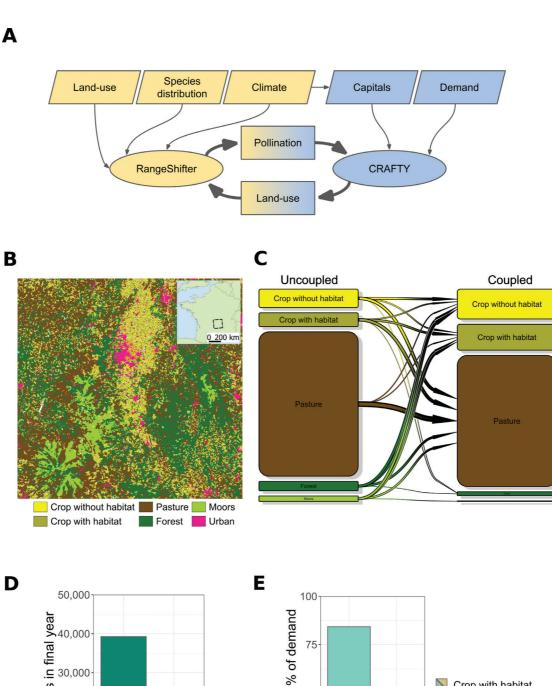
model outcomes, much the same way as weather forecasting proceeds every day. Although forecasts might initially be highly uncertain, this dynamic modeling feedback can rapidly improve projections.

Ready access to diverse models also can promote a more accurate solution to predicting biodiversity change than relying on a single model alone. By combining projections from multiple models, so-called ensemble projections have become standard in weather and climate forecasting given their forecasting advantages (Murphy et al. 2004). For example, the United States predicts the track and intensity of hurricanes using an ensemble of 20 model outcomes (Hamill et al. 2012). However, biologists lag behind in adopting ensemble modeling, particularly for process-based models, largely owing to the difficulties in developing multiple models simultaneously (Araújo and New 2007). By allowing many models to be developed at once, a universal platform would facilitate multimodel development and potentially more accurate ensemble projections from divergent model types (Leroux et al. 2017).

Given the high price of collecting or refining model parameters (e.g., through costly experiments and measurements), users often want simpler models that can still generate accurate and certain outcomes. One way to reduce model complexity while retaining predictive capacity is to assess the sensitivity of model outcomes to parameters and remove those that do not enhance accuracy or precision during validation and prioritize those that do (Canessa et al. 2015). Forecasters can then simplify models to facilitate cost-effective projections that provide similarly reliable projections while also gaining insights about the complexity needed to model biodiversity dynamics.

A comprehensive biodiversity projection platform is needed for all these objectives because we cannot optimize, combine, or simplify models to their essential ingredients without first beginning with all the potentially important ingredients.

Prioritizing data needs. Despite increasing efforts to collect biodiversity data and make them accessible through synthetic databases (Meyer et al. 2015, Kattge et al. 2020), we still lack



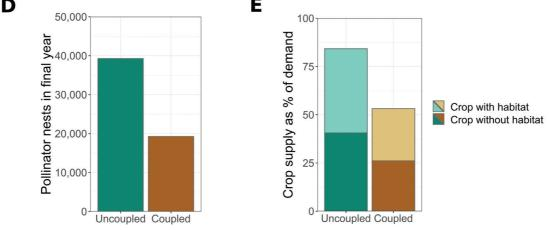


Figure 3. Uniting biodiversity and Earth system models. We coupled the RangeShifter (Bocedi et al. 2014) and CRAFTY (Murray-Rust et al. 2014) biodiversity and land-use models (a) to represent feedbacks between climate-induced changes in habitat quality, land use, and a simulated pollinator species in the French countryside surrounding Clermont-Ferand, classified by habitat type, including crops that do or do not support the pollinator (b). In panel (c), we demonstrate changes in habitat types from the uncoupled to the coupled model with arrows and icon size proportional to habitat area. The coupled model predicts higher conversion rates of pasture and natural areas to cropland (c) than uncoupled models because fewer pollinators (d) reduce crop yields, increasing demand for agricultural land and decreasing crop supply (e). For details, see the supplemental material.

critical biological data for most species (Urban et al. 2016). A unified biodiversity projection platform can play an impor-tant role in prioritizing data collection by providing a means to assess the sensitivity of outcomes to various parameters and structural elements and indicate which information is most needed to improve predictions rapidly. For instance, let's assume we want to model a species for which we only have good physiological and demographic data but not a good understanding of dispersal distances. We could build a model with a range of dispersal kernels and evaluate how sensitive responses are to this uncertain parameter relative to other unknown parameters. If the responses are highly sensi-tive to differences in dispersal, then we could advocate for collecting dispersal data. Alternatively, if that is not possible, then model outputs could span the range of possible dis-persal kernels. Focusing on collecting information on these sensitive parameters can produce the largest gains in model accuracy and precision while doing so in the most cost-effec-tive and efficient manner. Therefore, model development and biodiversity data collection are best done concurrently whereby models inform what data are most needed, and new data inform model design and implementation.

Simultaneous validation and monitoring. EBVs support the devel-opment of standardized indicators of biodiversity trends that inform policy objectives such as the Aichi targets (Pereira et al. 2013). EBVs capture the major dimensions of biodiver-sity change, ranging from genetics to ecosystem properties. Until now, EBVs have been poorly connected to modeling efforts (figure 1), but forecasters need them to validate, refine, and update model structure and parameters, and monitoring networks need to know what variables are most useful in model projections.

We recommend explicitly incorporating the EBV frame-work within the biodiversity modeling platform to harmo-nize observations and predictions and form a more coherent system of, and adaptive feedbacks among, biodiversity pro-jection, validation, monitoring, and assessment. A standard-ized data hypercube of EBVs would form the core outputs of a universal platform (figure 2). This standardized and consistent output matrix with agreed up on naming con-ventions would provide ready-made interconnections with external models and promote validation with data stream-ing in from global monitoring networks (Fer et al. 2021). As monitored input variables change, model predictions would change, enabling real-time assessments of biodiversity change. Coordinating the joint development of measurable biodiversity indicators between projection and monitoring efforts to assess progress toward biodiversity and sustainable development targets would thereby provide early warnings of impending catastrophic changes (Mace et al. 2018).

Open forecasting. A biodiversity projection platform should support the creation of open-access, reproducible, and trace-able code; promote user contributions; and facilitate an interconnected and diverse community of modelers.

In short, we support the call for building the communitybased cyber infrastructure needed for biodiversity science (Fer et al. 2021). Open access ensures that anyone can acquire model code without paying fees or awaiting author permis-sion. Specifically, the platform should adhere to the copyleft license standards, which guarantees that users can run, share, modify, and contribute their code to software. Moreover, these standards require that code cannot be used in propri-etary software and must stay under the same license to pro-mote collaboration. By facilitating user-contributed code, the platform could tap into the global expertise, knowledge, and innovation needed to expand the platform; keep it relevant in the face of changing knowledge; and build an interactive community of biodiversity forecasters. This active commu-nity of software developers would efficiently distribute the massive workload of this complex global project. For exam-ple, the open-access R software environment has become a universal platform for statistical modeling, which has been expanded and kept relevant by a large user community. The LANDIS-II forest landscape model also exemplifies these open-source principles for biology. LANDIS-II comprises a large community of users and developers and includes customizable libraries that allow exploration of climate, land use, and forestry changes (www.landis-ii.org).

The platform should adopt version control practices that require the inclusion of structural metadata and build a repository to maintain future access to the entire version history. This repository ensures reproducibility because analyses can be repeated from the original model version (Golding et al. 2018). Any altered code would receive a unique version number, and each model run would record version numbers for subsequent use.

A universal biodiversity platform should support a globally connected community of biodiversity and Earth system mod-elers, not unlike that facilitated by the climate and ecosystem modeling communities (Harfoot et al. 2014, Urban 2019). The platform could act as a community portal to capitalize on the extensive but all too often unconnected expertise required to create biodiversity forecasting models. This platform would not only integrate biologists, but also mathematicians, statisticians, computational scientists, geographers, and atmospheric software engineers, scientists, to name a few. The Inter-Sectoral Impact Model Intercomparison Project already brings together scientists to compare diverse impacts from the same climate change and socioeconomic scenarios (Warszawski et al. 2014) but often lacks contributions from biologists.

Purpose built for solutions. We suggest that any biodiver-sity projection platform should be codesigned with users, including land managers, policymakers, and stakeholders. Therefore, the platform should support an interactive pro-cess among stakeholders, modelers, and monitoring net-works to codesign analyses that solve real-world problems (Clark et al. 2001, Land et al. 2017). This way the platform can be conceptualized as a modeling environment within a human decision-making process. An important part of this

Real world and computer-aided adaptive management

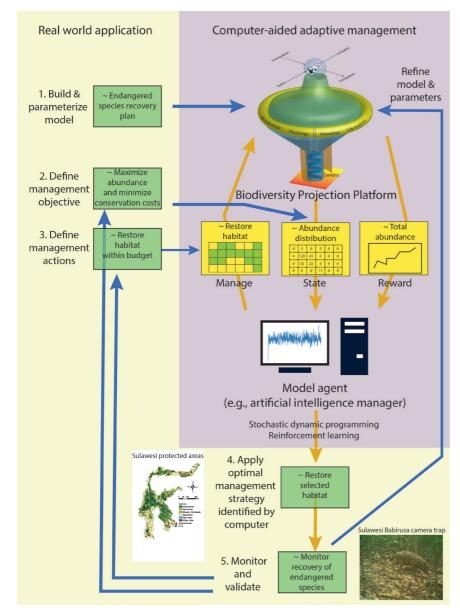


Figure 4. Real-world and computer-aided adaptive management using Markov decision processes and artificial intelligence. A human manager (outer box; (1) develops a biodiversity projection (e.g., for an endangered species) and defines (2) management objectives (maximize abundances with lowest cost) and (3) potential management actions (specific habitats to restore). The computer agent or manager (the inner box) evaluates biodiversity outputs from divergent management actions by receiving information on model states (landscape distribution of abundances) and rewards translated from management objectives (total abundance). The computer manager maximizes rewards relative to management actions. Methods for optimization include stochastic dynamic programming or reinforcement learning. The optimal management strategy (restore habitat at certain locations) would be applied in nature and its effects monitored. Monitoring then informs the original management model and validates the parameters and structure of the biodiversity projection platform.

process will be conveying both outcomes and uncertainties so that policymakers can make decisions that hedge against uncertain and undesirable outcomes.

A universal platform should facilitate global assessments of biodiversity impacts of shared socioeconomic scenarios (Rosa et al. 2017) to enable accurate, targeted, and agile assessments by international agencies (e.g., IPBES, the Intergovernmental Panel on Climate Change) tasked with recommending global political and economic strategies for mitigating global changes in climate, biodiversity, and ecosystem services. A biodiversity platform should also contribute to cross-sectoral syntheses of global impacts for assessment purposes. Such a platform can also help define new scenarios focused on biodiversity that more strongly link to local social-ecological dynamics (Kok et al. 2017). For example, although replacing natural, nonforested ecosystems with tree monocultures might seem an efficient approach to climate mitigation, it can negatively affect biodiversity (Seddon et al. 2019). By jointly evaluating climate and biodiversity impacts, better nature-based solutions can be found that optimize both climate and biodiversity solutions.

Just as importantly, this platform should inform the design and testing of specific management strategies—for example, by using corridor and reserve design to promote climate change resilience (Albert et al. 2017). The platform should promote joint adaptive modeling and adaptive management (learn by doing while reducing uncertainty), by including an adaptive management cycle, whereby management interventions are designed to maximize model outcomes. These management actions then can be incorporated into model projections to reduce uncertainty and update observations, thus informing subsequent actions (Walters 1986). In addition to facilitating advanced simulations, an integrated biodiversity platform should allow for scenario testing and the identification of optimal management approaches. These optimization approaches should permit users to ask sophisticated questions and to identify solutions that concurrently maximize biodiversity, climate change mitigation, and

socioeconomic benefits (Alagador and Cerdeira 2020). For instance, models might use real estate values to guide reserve design during climate change, thus minimizing both financial and biodiversity losses.

Although we view biodiversity modeling as becoming more mechanistic, artificial intelligence technologies could help design mitigation strategies that optimize management criteria, including socioeconomic outcomes, on the basis of outputs from biodiversity models (figure 4). Artificial intelligence solves problems through adaptive algorithms that optimize target criteria and is increasingly applied to natural resource management and conservation decision-making (Pichancourt et al. 2012, Chadès et al. 2017). Recent advances such as deep reinforcement learning are enhancing its wider application (Silver et al. 2016). For example, artificial intelligence could optimize the spatial design of land-use patterns across complicated socioecological landscapes to maximize both benefits and practicality, where complex socioecological dynamics (e.g., figure 3) can generate millions of alternative management strategies that surpass human intuition. By incorporating artificial intelligence techniques, the platform can identify globally optimal and feasible management solutions more readily.

Implementing the vision

One of the greatest challenges of the twenty-first century is to make informed predictions that will enable us to design strategies to protect life on Earth, despite historic threats (Mace et al. 2018). Forty years ago, atmospheric scientists also faced a similar task of predicting climate and weather, but lacked a cohesive modeling platform (US National Academy of Sciences 1975). Rising to the challenge, scientists created multiple dynamic and mechanistic climate models, established shared socioeconomic scenarios, and developed a framework to integrate and compare model outcomes. These collaborative modeling platforms enabled more cohesive and evidence-based assessment for climate and enhanced confidence in projections of future climate change to support policy decisions (Edwards 2011). Biology needs such a tool if we hope to bend the curve of biodiversity loss upward in coming years.

Predicting biodiversity is not easy on the best of days, and even the most sophisticated model projections are likely to be frustrated by high uncertainty and ecological surprises (Doak et al. 2008, Berger and Smith 2019). Given the many complexities of biology, prediction might not ever reach the accuracy levels attained for weather or physical particles. However, we argue that substantial gains in predictive accuracy are possible even with modest gains in model development, given the current state of the field. The scientific community has not developed many mechanistic biodiversity predictions, and even fewer have been validated with monitoring data. But those that have been tested demonstrate considerable promise. For instance, mechanistic models have successfully been used to predict population

declines, pest population dynamics, species distributions from phenological traits, forest carbon dioxide exchanges, and fire dynamics in nature (Wilder 1999, Brook et al. 2000, Amthor et al. 2001, Chuine and Beaubien 2001, Emmett et al. 2021). These examples suggest that accurate predictions for biodiversity and ecosystems are possible especially when more mechanistic models and data are available. Finally, even if only modest gains are possible, we will still have gained fundamental insights about the limits to predictability in biology.

Although we still too often lack the basic biological data needed to inform biodiversity models, new data efforts are rapidly filling these data gaps. Governments, organizations, and scientists are collecting and compiling these data at an accelerating rate and storing them in repositories, including species distributions (e.g., the Global Biodiversity Information Facility and Ocean Biodiversity Information System), historical abundances (e.g., the Global Population Dynamics Database, Projecting Responses of Ecological Diversity in Changing Terrestrial Systems [PREDICTS] project, and the BioTIME database), and traits (e.g., TraitBank, TRY database). A biodiversity projection platform could begin using these resources immediately and also facilitate the further sharing and integration of data. Even where data gaps continue to exist, models will be crucial in directing efforts toward more efficient data collection (Ficetola et al. 2018). Waiting until we collect all relevant data would prove too late for such models to be useful. Therefore, we need a comprehensive platform both to make use of the increasing big data of biodiversity (Wüest et al. 2020), but also to guide and streamline the monumental effort of collecting relevant data to support model development and parameterization.

A universal modeling platform could develop either by building from basic principles (figure 2) or by tethering together existing models (figure 3). Building a new platform would be desirable from the standpoint of consistency and ensuring rapid operation and integration. However, limited resources for biodiversity science might make this approach impractical. The alternative is to link existing programs, such as those listed in figure 1. This alternative approach would prove efficient from the standpoint of using existing, error-checked models, and we illustrated the feasibility and usefulness of this approach in figure 3. Moreover, multimodel integration could enable substantial gains with relatively little effort by normally ignored model interactions. However, substantial work is needed to ensure that coupled models correctly interpret inputs and outputs from one another and include appropriate linking functions across spatial and temporal scales. Moreover, these Frankenstein models usually run slowly given the computing overhead of cross-program communication and translation. Likely the best course of action is to link existing models now, while working toward recoding models in a common language and framework to speed up future analyses.

Several options exist for integrating models and building a modular system for coupling code into a biodiversity projection platform. One option is to create a package that acts as a wrapper for submodules written within the popular R programming environment. For instance, the zoon R package allows users to choose species distribution modules from those contributed to an open, versioncontrolled online repository and then generate reproducible workflows that combine results from the chosen modules (Golding et al. 2018). A complementary approach is to take advantage of software containers, such as the Docker virtualization platform (www.docker.com), that create standalone packages that can integrate multiple applications that require different data and computational environments and encapsulate all software dependencies that might otherwise change through time (Huang et al. 2019, White et al. 2019). Already this system has been used to automate ecological forecasting, including processing new data, fitting, calibrating, and running multiple different process-based models, analyzing the outputs, and creating an ensemble forecast. For instance, Docker has been used to create periodically updated and interactive projection platforms for both rodent abundances and forest carbon sinks (Huang et al. 2019, White et al. 2019). Docker also can create interfaces between biodiversity and land use or Earth system models that often operate on different platforms (Robinson et al. 2018, Millington et al. 2021).

Building on the design principles outlined in table 1, the next step is to form a governing board of global scientists, modelers, and biodiversity professionals to coordinate platform development and explore financing options. Once a version is available, the next phase would be to demonstrate its abilities on simulated and real data sets. Simulated data sets with known drivers and outcomes provide effective tools to test and refine projection tools because validation is immediate (Zurell et al. 2010). Providing a common set of real and simulated benchmark data sets with the platform could enable standardized tests of performance for new and revised models in order to support model quality control and comparison (Fer et al. 2021). Monitoring data are also needed for future validation. During this stage, the platform can be improved and enhanced on the basis of the feedbacks with monitoring data and end users. Another objective at this stage would be to demonstrate and teach its applications to potential users, including in academia, governments, nongovernmental organizations, and businesses.

If designed properly and of demonstrable utility, the platform will grow in accordance with the changes implemented by the global community, similarly to other open-access platforms. The governance council can update the platform according to changing norms and to take advantage of computing advancements.

Although developing this platform is likely beyond funding available from traditional national scientific grants, a consortium of science foundations or a public–private funding scheme could prove sufficient. Funding this platform requires only a minor shift in global scientific funding priorities. The International Space Station costs approximately

\$4 billion dollars yearly, governments fund climate change modeling at approximately \$4 billion per year (Stanhill 2001, Urban 2019), and the Large Hadron Collider, which has greatly advanced physics theory, cost \$4.75 billion to build and \$1 billion to run annually. We estimate that less than 0.2% of the costs of these projects (\$15 million per year) would support an international team of professors, researchers, programmers, and students to build a comprehensive biodiversity projection platform over the next 10 years (see assumptions in supplemental table S4). These outlays would quickly be recouped through the savings reaped from improved biodiversity forecasts and mitigation efforts. For instance, we lose an estimated \$20 trillion dollars per year in ecosystem services from land-use change alone (Costanza et al. 2014). Preventing just one-millionth of these losses would pay for the program.

Conclusions

Most biodiversity forecasters either rely on more generalizable, but less accurate, models or undergo the time-consuming and costly process of developing process-based models specific to particular questions. Consequently, biodiversity science is less efficient, accurate, integrated, and equitable than it could be with a universal platform. We now find ourselves in the middle of the Anthropocene and ill equipped to predict and prevent biodiversity and ecosystem change. However, advances in biology, computer science, artificial intelligence, and computing power now exist to address this challenge quickly. Scientists now have the capacity to recreate the complexities of diverse interacting species within the silicon brain of the computer, replicate it in servers throughout the world, and implement artificial intelligence to find optimal management schemes. Such tools will allow us to decrease uncertainties and develop better evidence-based mitigation and adaptation strategies. With bold innovation coupled with appropriate coordination and support, this grand deficiency in global science can and should be solved this decade.

Acknowledgments

This article originates from a working group supported by the Quebec Centre for Biodiversity Science and the University of Connecticut Center of Biological Risk. National Science Foundation grants no. DEB-1555876 and no. PLR-1417754 and the Arden Chair in Ecology and Evolutionary Biology supported MCU. The German Science Foundation DFG grant no. ZU-361/1–1 supported DZ and AKM.

Supplemental material

Supplemental data are available at *BIOSCI* online.

References cited

Adam JC, Stephens JC, Chung SH, Brady MP, Evans RD, Kruger CE, Lamb BK, Liu M, Stöckle CO, Vaughan JK. 2015. BioEarth: Envisioning and developing a new regional Earth system model to inform natural and agricultural resource management. Climatic Change 129: 555–571.

- Alagador D, Cerdeira JO. 2020. Revisiting the minimum set cover, the maximal coverage problems and a maximum benefit area selection problem to make climate-change-concerned conservation plans effective. Methods in Ecology and Evolution 11: 1325–1337.
- Albert C, Herve M, Fader M, Bondeau A, Leriche A, Monnet A-C, Cramer W. 2020. What ecologists should know before using land use/cover change projections for biodiversity and ecosystem service assessments. Regional Environmental Change 20: 1–12.
- Albert C, Rayfield B, Dumitru M, Gonzalez A. 2017. Applying network theory to prioritize multi-species habitat networks that are robust to climate and land-use change. Conservation Biology 31: 1383–1396.
- Amthor JS, Chen J, Clein JS, Frolking S, Goulden M, Grant RF, Kimball J, King A, McGuire A, Nikolov NT. 2001. Boreal forest CO2 exchange and evapotranspiration predicted by nine ecosystem process models: Intermodel comparisons and relationships to field measurements. Journal of Geophysical Research: Atmospheres 106: 33623–33648.
- Araújo MB, New M. 2007. Ensemble forecasting of species distributions. Trends in Ecology and Evolution 22: 42–47.
- Baillie JEM, Hilton-Taylor C, Stuart SN. 2004. 2004 IUCN Red List of Threatened Species: A Global Species Assessment. International Union for Conservation of Nature.
- Barbier EB, Burgess JC, Dean TJ. 2018. How to pay for saving biodiversity. Science 360: 486–488.
- Berger JO, Smith LA. 2019. On the statistical formalism of uncertainty quantification. Annual Review of Statistics and Its Application 6: 433–460.
- Bocedi G, Palmer SCF, Malchow AK, Zurell D, Watts K, Travis JMJ. 2021. RangeShifter 2.0: An extended and enhanced platform for modelling spatial eco-evolutionary dynamics and species' responses to environmental changes. Ecography. doi:10.1111/ecog.05687.
- Bocedi G, Palmer SCF, Pe'er G, Heikkinen RK, Matsinos YG, Watts K, Travis JMJ. 2014. RangeShifter: a platform for modelling spatial eco-evolutionary dynamics and species' responses to environmental changes. Methods in Ecology and Evolution 5: 388–396.
- Brook BW, O'Grady JJ, Chapman AP, Burgman MA, Akcakaya HR, Frankham R. 2000. Predictive accuracy of population viability analysis in conservation biology. Nature 404: 385–387.
- Buckley LB, Urban MC, Angilletta MJ, Crozier L, Rissler LJ, Sears MW. 2010. Contrasting correlative and mechanistic models of species ranges: Putting concepts into practice. Ecology Letters 13: 1041–1054.
- Cabral JS, Valente L, Hartig F. 2017. Mechanistic simulation models in macroecology and biogeography: State-of-art and prospects. Ecography 40: 267–280.
- Canessa S, Guillera-Arroita G, Lahoz-Monfort JJ, Southwell DM, Armstrong DP, Chadès I, Lacy RC, Converse SJ. 2015. When do we need more data? A primer on calculating the value of information for applied ecologists. Methods in Ecology and Evolution 6: 1219–1228.
- Ceballos G, Ehrlich PR, Barnosky AD, García A, Pringle RM, Palmer TM. 2015. Accelerated modern human-induced species losses: Entering the sixth mass extinction. Science Advances 1: e1400253.
- Chadès I, Nicol S, Rout TM, Péron M, Dujardin Y, Pichancourt J-B, Hastings A, Hauser CE. 2017. Optimization methods to solve adaptive management problems. Theoretical Ecology 10: 1–20.
- Chuine I, Beaubien EG. 2001. Phenology is a major determinant of tree species range. Ecology Letters 4: 500–510.
- Clark JS, et al. 2001. Ecological forecasts: An emerging imperative. Science 293: 657–660.
- Costanza R, de Groot R, Sutton P, van der Ploeg S, Anderson SJ, Kubiszewski I, Farber S, Turner RK. 2014. Changes in the global value of ecosystem services. Global Environmental Change 26: 152–158.
- Dietze MC, Fox A, Beck-Johnson LM, Betancourt JL, Hooten MB, Jarnevich CS, Keitt TH, Kenney MA, Laney CM, Larsen LG. 2018. Iterative near-term ecological forecasting: Needs, opportunities, and challenges. Proceedings of the National Academy of Sciences 115: 1424-1432.
- Doak DF, et al. 2008. Understanding and predicting ecological dynamics: Are major surprises inevitable? Ecology 89: 952–961.

- Edwards PN. 2011. History of climate modeling. Wiley Interdisciplinary Reviews: Climate Change 2: 128–139.
- Emmett KD, Renwick KM, Poulter B. 2021. Adapting a dynamic vegetation model for regional biomass, plant biogeography, and fire modeling in the Greater Yellowstone Ecosystem: Evaluating LPJ-GUESS-LMfireCF. Ecological Modelling 440: 109417.
- Engler R, Randin CF, Vittoz P, Czaka T, Beniston M, Zimmermann NE, Guisan A. 2009. Predicting future distributions of mountain plants under climate change: Does dispersal capacity matter? Ecography 32: 34–45.
- Evans MR, Bithell M, Cornell SJ, Dall SR, Díaz S, Emmott S, Ernande B, Grimm V, Hodgson DJ, Lewis SL. 2013. Predictive systems ecology. Proceedings of the Royal Society B 280: 20131452.
- Fer I, Gardella AK, Shiklomanov AN, Campbell EE, Cowdery EM, De Kauwe MG, Desai A, Duveneck MJ, Fisher JB, Haynes KD. 2021. Beyond ecosystem modeling: A roadmap to community cyberinfrastructure for ecological data-model integration. Global Change Biology 27: 13–26.
- Ficetola G, Romano A, Salvidio S, Sindaco R. 2018. Optimizing monitoring schemes to detect trends in abundance over broad scales. Animal Conservation 21: 221–231.
- Gilman SE, Urban MC, Tewksbury J, Gilchrist GW, Holt RD. 2010. A framework for community interactions under climate change. Trends in Ecology and Evolution 25: 325–331.
- Golding N, August TA, Lucas TCD, Gavaghan DJ, van Loon EE, McInerny G. 2018. The zoon r package for reproducible and shareable species distribution modelling. Methods in Ecology and Evolution 9: 260–268
- Guillaume F, Rougemont J. 2006. Nemo: An evolutionary and population genetics programming framework. Bioinformatics 22: 2556–2557.
- Hamill TM, Brennan MJ, Brown B, DeMaria M, Rappaport EN, Toth Z. 2012. NOAA's future ensemble-based hurricane forecast products. Bulletin of the American Meteorological Society 93: 209–220.
- Harfoot MB, Newbold T, Tittensor DP, Emmott S, Hutton J, Lyutsarev V, Smith MJ, Scharlemann JP, Purves DW. 2014. Emergent Global Patterns of Ecosystem Structure and Function from a Mechanistic General Ecosystem Model. PLOS Biology 12: e1001841.
- Hartig F, Calabrese JM, Reineking B, Wiegand T, Huth A. 2011. Statistical inference for stochastic simulation models: Theory and application. Ecology Letters 14: 816–827.
- Hoban S, Bertorelle G, Gaggiotti OE. 2012. Computer simulations: Tools for population and evolutionary genetics. Nature Reviews Genetics 13: 110.
- Hoffmann AA, Sgro CM. 2011. Climate change and evolutionary adaptation. Nature 470: 479–485.
- Huang Y, Stacy M, Jiang J, Sundi N, Ma S, Saruta V, Jung CG, Shi Z, Xia J, Hanson PJ. 2019. Realized ecological forecast through an interactive Ecological Platform for Assimilating Data (EcoPAD, v1. 0) into models. Geoscientific Model Development 12: 1119–1137.
- IPBES. 2019. Global assessment report on biodiversity and ecosystem services of the Intergovernmental Science-Policy Platform on Biodiversity and Ecosystem Services. IPBES Secretariat.
- Kattge J, Bönisch G, Díaz S, Lavorel S, Prentice IC, Leadley P, Tautenhahn S, Werner GD, Aakala T, Abedi M. 2020. TRY plant trait database-enhanced coverage and open access. Global Change Biology 26: 119–188.
- Kok MT, Kok K, Peterson GD, Hill R, Agard J, Carpenter SR. 2017. Biodiversity and ecosystem services require IPBES to take novel approach to scenarios. Sustainability Science 12: 177–181.
- Land M, Macura B, Bernes C, Johansson S. 2017. A five-step approach for stakeholder engagement in prioritisation and planning of environmental evidence syntheses. Environmental Evidence 6: 25.
- Leroux SJ, Albert CH, Lafuite AS, Rayfield B, Wang S, Gravel D. 2017. Structural uncertainty in models projecting the consequences of habitat loss and fragmentation on biodiversity. Ecography 40: 36–47.
- Lischke H, Zimmermann NE, Bolliger J, Rickebusch S, Löffler TJ. 2006.

 TreeMig: A forest-landscape model for simulating spatio-temporal patterns from stand to landscape scale. Ecological Modelling 199: 409–420.
- Lovejoy TE, Nobre C. 2018. Amazon Tipping Point. Science Advances 4: eaat2340.

- Lurgi M, Brook BW, Saltré F, Fordham DA. 2015. Modelling range dynamics
- under global change: Which framework and why? Methods in Ecology and Evolution 6: 247–256.
- MadeuGM, ABa**2018**. MinBiung big INED to Clornell It ISE cultive month is Believe in the Indian Medical Medical Indian Medical
- Meyer C, Kreft H, Guralnick R, Jetz W. 2015. Global priorities for an effective information basis of biodiversity distributions. Nature Communications 6: 8221.
- Millington JD, Katerinchuk V, da Silva RFB, de Castro Victoria D, Batistella M. 2021. Modelling drivers of Brazilian agricultural change in a telecoupled world. Environmental Modelling and Software 139: 105024.
- Murphy JM, Sexton DM, Barnett DN, Jones GS, Webb MJ, Collins M, Stainforth DA. 2004. Quantification of modelling uncertainties in a large ensemble of climate change simulations. Nature 430: 768.
- Murray-Rust D, Brown C, Van Vliet J, Alam S, Robinson D, Verburg P, Rounsevell M. 2014. Combining agent functional types, capitals and services to model land use dynamics. Environmental Modelling and Software 59: 187–201.
- Newbold T. 2018. Future effects of climate and land-use change on terrestrial vertebrate community diversity under different scenarios. Proceedings of the Royal Society B 285: 20180792.
- Nicol S, Brazill-Boast J, Gorrod E, McSorley A, Peyrard N, Chadès I. 2019. Quantifying the impact of uncertainty on threat management for biodiversity. Nature Communications 10: 1–14.
- Norberg A, et al. 2019. A comprehensive evaluation of predictive performance of 33 species distribution models at species and community levels. Ecological Monographs 0: e01370.
- Okamoto KW, Amarasekare P. 2017. A framework for high-throughput eco-evolutionary simulations integrating multilocus forward-time population genetics and community ecology. Methods in Ecology and Evolution 9: 525–534.
- Pagel J, Schurr FM. 2012. Forecasting species ranges by statistical estimation of ecological niches and spatial population dynamics. Global Ecology and Biogeography 21: 293–304.
- Parmesan C. 2014. Endangered butterflies under rapidly changing climate: Good news at last! Paper presented at Butterfly Conservation's 7th International Symposium; 4–6 April 2014, Southampton University, England, in the United Kingdom.
- Pereira HM, Ferrier S, Walters M, Geller G, Jongman R, Scholes R, Bruford M, Brummitt N, Butchart S, Cardoso A. 2013. Essential biodiversity variables. Science 339: 277–278.
- Phillips SJ, Anderson RP, Schapire RE. 2006. Maximum entropy modeling of species geographic distributions. Ecological Modeling 190: 231–259.
- Pichancourt JB, Chadès I, Firn J, van Klinken RD, Martin TG. 2012. Simple rules to contain an invasive species with a complex life cycle and high dispersal capacity. Journal of Applied Ecology 49: 52–62.
- Prestele R, Brown C, Polce C, Maes J, Whitehorn P. 2021. Large variability in response to projected climate and land-use changes among European bumblebee species. Global Change Biology. doi:10.1111/gcb.15780.
- Robinson DT, Vittorio AD, Alexander P, Arneth A, Barton CM, Brown DG, Kettner A, Lemmen C, O'neill BC, Janssen M. 2018. Modelling feedbacks between human and natural processes in the land system. Earth System Dynamics 9: 895–914.
- Rockström J, Steffen W, Noone K, Persson Å, Chapin FS, Lambin EF, Lenton TM, Scheffer M, Folke C, Schellnhuber HJ. 2009. A safe operating space for humanity. Nature 461: 472–475.
- Rosa IM, Pereira HM, Ferrier S, Alkemade R, Acosta LA, Akcakaya HR, Den Belder E, Fazel AM, Fujimori S, Harfoot M. 2017. Multiscale scenarios for nature futures. Nature Ecology and Evolution 1:
- Rounsevell M, Arneth A, Alexander P, Brown D, de Noblet-Ducoudré N, Ellis E, Finnigan J, Galvin K, Grigg N, Harman I. 2014. Towards decision-based global land use models for improved understanding of the Earth system. Earth System Dynamics 5: 117–137.

- Seddon N, Turner B, Berry P, Chausson A, Girardin CA. 2019. Grounding nature-based climate solutions in sound biodiversity science. Nature Climate Change 9.
- Silver D, et al. 2016. Mastering the game of Go with deep neural networks and tree search. Nature 529: 484–489.
- Stanhill G. 2001. The growth of climate change science: A scientometric study. Climatic Change 48: 515–524.
- US National Academy of Sciences. 1975. Understanding Climatic Change: A Program for Action. National Academy of Sciences.
- Urban MC. 2015. Accelerating extinction risk from climate change. Science 348: 571–573.
- 2019. Projecting biological impacts from climate change like a climate scientist. WIREs Climate Change 10: e585.
- Urban MC, et al. 2016. Improving the forecast for biodiversity under climate change. Science 353: 1113.
- Walters CJ. 1986. Adaptive management of renewable resources. Macmillan Publishers Ltd.
- Warszawski L, Frieler K, Huber V, Piontek F, Serdeczny O, Schewe J. 2014.
 The inter-sectoral impact model intercomparison project (ISI–MIP):
 Project framework. Proceedings of the National Academy of Sciences
 111: 3228–3232.
- White EP, Yenni GM, Taylor SD, Christensen EM, Bledsoe EK, Simonis JL, Ernest SM. 2019. Developing an automated iterative near-term forecasting system for an ecological study. Methods in Ecology and Evolution 10: 332–344.
- Wilder J. 1999. A predictive model for gypsy moth population dynamics with model validation. Ecological Modelling 116: 165–181.
- Wüest RO, Zimmermann NE, Zurell D, Alexander JM, Fritz SA, Hof C, Kreft H, Normand S, Cabral JS, Szekely E. 2020. Macroecology in the age of Big Data: Where to go from here? Journal of Biogeography 47: 1–12.
- Yates KL, Bouchet PJ, Caley MJ, Mengersen K, Randin CF, Parnell S, Fielding AH, Bamford AJ, Ban S, Barbosa AM. 2018. Outstanding challenges in the transferability of ecological models. Trends in Ecology and Evolution 33: 790–802.
- Zurell D, Berger U, Cabral JS, Jeltsch F, Meynard CN, Münkemüller T, Nehrbass N, Pagel J, Reineking B, Schröder B. 2010. The virtual ecologist approach: Simulating data and observers. Oikos 119: 622–635.
- Zurell D, Thuiller W, Pagel J, S Cabral J, Münkemüller T, Gravel D, Dullinger S, Normand S, Schiffers KH, Moore KA. 2016. Benchmarking novel approaches for modelling species range dynamics. Global Change Biology 22: 2651–2664. doi:10.1111/gcb.13251
- Mark C. Urban (mark.urban@uconn.edu) is affiliated with the Department of Ecology and Evolutionary Biology and Center of Biological Risk, at the University of Connecticut, in Storrs, Connecticut, in the United States. Justin M. J. Travis, Nicholas W. Synes, and Alice Scarpa and Greta Bocedi are affiliated with the School of Biological Sciences at the University of Aberdeen, in Aberdeen, Scotland, in the United Kingdom. Damaris Zurelland and Anne-Kathleen Malchow, are affiliated with the Institute for Biochemistry and Biology at the University of Potsdam, in Potsdam, Germany. Patrick L. Thompson is affiliated with the Department of Zoology's Biodiversity Research Centre, at the University of British Columbia, in Vancouver, British Columbia, Canada. Pedro R. Peres-Neto is affiliated with the Department of Biology at Concordia University, in Montreal, Ouebec, Canada, Patrick M. A. James is affiliated with the Institute of Forestry and Conservation at the University of Toronto, in Toronto, Canada. Dominique Gravel is affiliated with the Département de Biologie at the Université de Sherbrooke, in Sherbrooke, Quebec, Canada. Luc De Meester is affiliated with the Laboratory of Aquatic Ecology, Evolution, and Conservation, at KU Leuven, in Leuven, Belgium, with the Leibniz-Institut für Gewässerökologie und Binnenfischerei, in Berlin, Germany, and with the Institute of Biology at Freie Universität Berlin, in Berlin, Germany. Calum Brown is affiliated with the IMK-IFU, Karlsruhe Institute of Technology, Garmisch-Partenkirchen, Germany. Cécile H. Albert is affiliated with Aix Marseille Univ, CNRS, Univ Avignon, IRD, IMBE, in Marseille, France. Andrew Gonzalez and Andrew P. Hendry are affiliated with the Department of Biology at McGill University, in Montreal, Quebec, Canada.