

Is a restricted niche the explanation for species vulnerability? Insights from a large field survey of Astragalus tragacantha L. (Fabaceae)

Teddy Baumberger, Alex Baumel, Pierre-Jean Dumas, Julien Ugo, Laureen Keller, Estelle Dumas, Thierry Tatoni, Lucie Miché, Pascal Mirleau, Isabelle Laffont-Schwob, et al.

▶ To cite this version:

Teddy Baumberger, Alex Baumel, Pierre-Jean Dumas, Julien Ugo, Laureen Keller, et al.. Is a restricted niche the explanation for species vulnerability? Insights from a large field survey of Astragalus tragacantha L. (Fabaceae). Flora, 2021, 283, pp.151902. 10.1016/j.flora.2021.151902. hal-03453761

HAL Id: hal-03453761 https://amu.hal.science/hal-03453761v1

Submitted on 24 Feb 2022

HAL is a multi-disciplinary open access archive for the deposit and dissemination of scientific research documents, whether they are published or not. The documents may come from teaching and research institutions in France or abroad, or from public or private research centers.

L'archive ouverte pluridisciplinaire **HAL**, est destinée au dépôt et à la diffusion de documents scientifiques de niveau recherche, publiés ou non, émanant des établissements d'enseignement et de recherche français ou étrangers, des laboratoires publics ou privés.



- Baumberger T, Baumel A, Dumas PJ, Ugo J, Keller L, Dumas E, Tatoni T, Miché L, Mirleau P, Laffont-
- 2 Schwob I, Affre L 2021 Is a restricted niche the explanation for species vulnerability? Insights from a
- 3 large field survey of Astragalus tragacantha L. (Fabaceae). Flora 283:151902, doi:
- 4 10.1016/j.flora.2021.151902

5

6 Running Title: Ecological niche of Astragalus tragacantha

7

- 8 Title: Is a restricted niche the explanation for species vulnerability? Insights from a large field
- 9 survey of Astragalus tragacantha L. (Fabaceae)

10

- 11 Authors: Teddy Baumberger¹, Alex Baumel^{1*}, Pierre-Jean Dumas¹, Julien Ugo², Laureen Keller³,
- 12 Estelle Dumas¹, Thierry Tatoni¹, Lucie Miché¹, Pascal Mirleau¹, Isabelle Laffont-Schwob⁴, Laurence
- 13 Affre¹
- ¹ Aix Marseille Univ, Avignon Université, CNRS, IRD, IMBE, Marseille, France
- ² Conservatoire Botanique National Méditerranéen de Porquerolles, 34 avenue Gambetta, 83400
- 16 Hyères
- 17 ³ Parc National des Calanques, 141 avenue du Prado, Bât. A, 13008 Marseille
- ⁴ Aix Marseille Univ, IRD, LPED, UMR 151, Marseille, France
- *Corresponding author: <u>alex.baumel@imbe.fr</u>
- 20 Aix Marseille Univ, Avignon Université, CNRS, IRD, IMBE, 52 avenue Escadrille N. Niemen, 13013
- 21 Marseille, France

- 23 Abstract
- 24 Understanding the environmental drivers of the realized niche of rare plant species is crucial for
- 25 conservation programs. We have examined the ecological niche of Astragalus tragacantha L.. This
- rare plant is the main component of the relict west-Mediterranean phrygana, a plant community
- 27 impacted by urbanization and landscape degradation which are major threats for biodiversity of
- 28 Mediterranean littoral. During our field work in Provence (southern France), we studied habitat
- 29 characteristics, floristic composition and carried out an exhaustive population census. The census
- 30 revealed less than five thousand individuals, a strong habitat fragmentation and a high ratio of foliar
- 31 necrosis. Niche analyses were conducted considering either all individuals or separated size stages.
- 32 Analyses based on all individuals did not support the hypothesis that a too narrow niche by itself
- explains the vulnerability of *A. tragacantha*. However, niche modelling revealed differences among
- 34 size stages supporting a restricted regeneration niche and a wider ecological range in the past. Our

- comprehensive field survey underlines a worrying situation for *A. tragacantha* and sets a baseline for
- 36 conservation program.

- 38 Key words: biodiversity conservation, demography, ecological niche, joint species distribution model,
- 39 outlying mean index, rare plants, vulnerability

1. Introduction

Rare plant specialists are often weak competitors that found refuge in harsh environments where they can be locally abundant (Youssef et al., 2011; Boulangeat et al., 2012). However, compared to widespread species, they are expected to be more vulnerable to environmental changes due to a restricted niche and/or less ability to disperse (Brown, 1984; Hanski et al., 1993; Gaston, 1994). Knowing the drivers of vulnerability of rare plant species remain a challenging issue for conservationists who aim to preserve and strengthen their natural populations (Heywood, 2014; Scheele et al., 2017; Pogorzelec et al., 2020).

At the Pleistocene-Holocene transition (11,700 years before present), plant species of northern Mediterranean lowlands steppes experienced a dramatic reduction of their habitat due to forest expansion (Suc et al., 2018; Allen et al., 2020; Mendoza-Fernández et al., 2021). These plant species have survived in long lasting opened habitats that formed azonal refugia such as rocky outcrops, infertile soils, seashore and dry escarpments used for livestock grazing. Land use changes in relation to human activities constitute now a major threat for this rare biodiversity adapted to harsh stressful habitats (Mendoza-Fernández et al., 2014). Even when they are red listed, direct disturbance caused by human activities may compromise the persistence of rare species (Gauthier et al., 2019). Such a scenario is a perfect illustration of the situation of rare plants in coastal Provence (South East France). First 52% of the most suitable areas for rare plant species disappeared with urbanization (Doxa et al., 2017), then touristic frequentation, overcrowding and various pollutions caused severe degradations of coastline habitats with some irreversible consequences (Small and Nicholls, 2003; Lotze et al., 2006; Schoeman et al., 2008; Youssef et al., 2009; Fenu et al., 2013; Affre et al., 2015). For these reasons, rare plants that have found refuge in Mediterranean coastline habitats are becoming increasingly vulnerable and some of them are on the verge of extinction (Abdel Samad et al., 2020).

Astragalus tragacantha L., (1753) (Fabaceae) is a rare thorny cushion plant species belonging to the circum-Mediterranean Astragalus L. sect. Tragacantha DC. (Fabaceae). This lineage took its origin from the Near East probably during the Pliocene (5.3 to 2.6 million years before present) and its diversification occurred during the Pleistocene (2.6 million years before present) after a wide expansion across the Mediterranean regions followed by geographical isolation in coastal and mountainous habitats (Hardion et al., 2010; Hardion et al., 2016). The closest relatives of A. tragacantha are vulnerable, narrow endemics living in Corsica and Sardinia requiring high conservation priorities (Cogoni et al., 2014; Sau et al., 2014; Sau et al., 2015; Orsenigo et al., 2018; Fenu et al., 2019). With a distribution highly fragmented on capes and islands of south-eastern France, north-eastern Spain and south-eastern Portugal (Valsecchi, 1994), A. tragacantha is one of the key foundation plant species of the relict west-Mediterranean phrygana plant community

(Astragalo massiliensis-Plantaginetum subulatae Molinier, 1934; European Corine biotope code H5410; Davies et al., 2004; European Commission, 2013). Strictly protected in France, it is among the 5% of 3,282 plant species deserving the highest priority of conservation in Provence (Le Berre et al., 2017, 2019). Urbanization is the cause of disappearance of at least four known populations, its remnant habitats were degraded and polluted (Laffont-Schwob et al., 2011; Salducci et al., 2019) and regular field investigations since 2005 revealed a worrying situation with high individual mortality and low regeneration (L. Affre and P.J. Dumas, unpublished data). Thus, the local stakeholder in charge with the conservation of the main populations of *A. tragacantha*, i.e. the Calanques National Park, has recently launched a LIFE Habitats Calanques project (LIFE16 NAT / FR / 000593, 2017-2022) for the large-scale restoration of degraded coastal habitats. This project included *A. tragacantha* of which highly visible cushions are a symbol of conservation.

In the perspective of conservation actions such as reintroduction or population reinforcement, we examine the realized niche of *A. tragacantha* in Provence coastline habitats. We focus our field work on habitat characteristics, floristic survey and perform an exhaustive demographic census. Particularly, we decipher the habitat drivers of *A. tragacantha* demographic density. Although population density is a good estimator of population viability, in long living perennial plants such as *A. tragacantha* it is recommended to use population structure, i.e. the distribution of age or size stage related to the age (Kienberg and Becker, 2017). We therefore base our analyses on total density and densities of different size stages of *A. tragacantha*. After the population assessment of *A. tragacantha* in Provence, we delineate its realized ecological niche with the Outlying Mean Index (OMI; Dolédec et al., 2000) multivariate method and estimated the effects of environmental gradients on *A. tragacantha* populations with the Generalized Joint Attribute Modelling method (GJAM; Clark et al., 2017).

2. Material and methods

2.1. Study sites

The studied sites are including the entire French range of *A. tragacantha*, which is situated in Provence on the Mediterranean shoreline from 5.29°E; 43.29°N to 5.88°E; 43.04°N (Fig. 1). More precisely, the SILENE database (Delauge et al., 2013) records the occurrences of *A. tragacantha* in the Bouches-du-Rhône and Var counties in the vicinity or inside five cities: Marseille, la Ciotat, Saint-Cyr, Six-Fours-les-plages and La Seyne-sur-mer (Fig. 1). Near Marseille, the western occurrences, from 5.29°E to 5.40°E longitudes, are in an area now included in the Calanques National Park, created in April 2012. These sites occur on compact limestone in continental or insular shoreline. The other populations occur from 5.60°E to 5.70°E longitudes, on different substrates: dolomitic (Cap Canaille near the city of La Ciotat), siliceous conglomerates (Bec de l'Aigle close to the city of La Ciotat), or

sandy soils (city of Saint-Cyr). The eastern populations, from 5.80°E to 5.88°E longitudes, are mainly present on phyllite cliffs (cities of Six-Fours-les-plages and La Seyne-sur-mer). The extent of occurrences was split in 7 sectors and then in 32 subsectors (according to the toponymy) to summarize demographic data (Table 1).

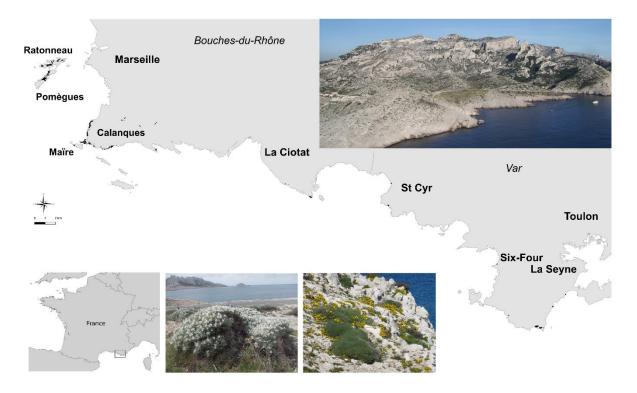


Fig. 1: Study area in Provence that encompass all French populations of *Astragalus tragacantha* L., 1753. The black dots on the map are indicating all *A. tragacantha* occurrences detected by our survey in 2019. Pictures: Calanques habitats and *A. tragacantha* cushions, Marseille, France.

2.2. Astragalus tragacantha demography

The field campaign occurred during winters 2018-2019 across all 32 subsectors listed in the Table 1. For each of them, all individuals were counted recording their GPS coordinates (Lambert 93), mean diameter (averaging two perpendicular diameters) and foliar necrosis ratio (percentage). GPS coordinates were adjusted using satellite orthophotos in the field, hence the precision of individual spatial position is assumed to be close to 1 m. The populations of *A. tragacantha* were described based on individual size stages and foliar necrosis, used as proxies of regeneration and health, respectively. Foliar necrosis is possibly due to the conjunction of water deficit stress and of seasprays polluted by maritime traffic and submarine outfall of discharges of wastewater (Barbour, 1978; Affre et al., 2015; Robert-Peillard et al., 2015). Five size stages were defined based on the mean diameter classes: inferior to 10 cm; between 10 and 50 cm; between 51 and 100 cm; between 101 and 200 cm; and superior to 200 cm. Four classes of foliar necrosis were considered: inferior to

10%; between 10 and 50%; more than 50%; and dead individual (i.e, 100%). A grid of 100 m² squares (QGIS Development Team, 2020) was used to calculate the Area Of Occupancy (AOO) of the species. Within each square of the grid, spatial requests in QGIS software (QGIS Development Team, 2020) were performed to count the total number of individuals, then the number of individuals within each of the size stages and necrosis classes. Each square was used as a unit sample to summarize demographic data and assess densities within the *A. tragacantha* distribution. To assess the isolation of individual within sector we performed spatial analysis using QGIS software to compute mean, minimum and maximum distances between individuals.

2.3. Environmental factors and floristic surveys

Ecological data are composed of the floristic and environmental relevés obtained from a recent study (Pouget et al., 2016) and those acquired for this study during spring 2019. The 499 relevés, situated within 2 km from seashore, encompass the ecological gradient from rocky shoreline to littoral scrublands. Among them, 162 are occupied by *A. tragacantha*.

For each of the 499 relevés, the following environmental variables were recorded within a surface of 100 m²: elevation above sea level (meters), distance from the seashore (meters), slope (degree), exposure (index from 0 to 4 corresponding to north exposure to south exposure, i.e. 0 for north, 1 north-east and north-west, 2 for east and west, 3 for south-east and south-west, and 4 for south), estimated cover rate of rocky substrate type such as rock (rocky outcrops), block i.e. $\emptyset > 20$ cm, stone i.e. $\emptyset < 20$ cm, estimated cover rate of bare soil, and estimated cover rate of herbaceous and woody plants. The vegetation and environmental cover variables were estimated on the basis of a semi-quantitative mode using 6 cover classes (0: cover = 0%, 1: 0% < cover < 10%, 2: 10% \le cover < 25%, 3: 25% \le cover < 50%, 4: 50% \le cover < 75%, 5: cover \ge 75%). To analyze co-occurring plant communities with *A. tragacantha*, all plant species within the 100 m² plots were inventoried.

2.4. Niche analyses

To provide a comparative framework in niche analysis, we searched for plant species significantly associated to *A. tragacantha* (hereafter called "companion species"). To define this subset of companion species, we defined two groups of relevés according to the presence and absence of *A. tragacantha* and used the "multipatt" function of the indicspecies packages in R software which is based on specificity and fidelity criteria (De Caceres and Legendre, 2009). A strong value close to 1 indicates a strong association between *A. tragacantha* and the focal species (e.g. it is present and abundant only when *A. tragacantha* is present). To design a manageable subset for analyses, we selected the plant species having an indicator value superior or equal to 0.5.

2.4.1. Outlying Mean Index multivariate method (OMI)

Our first approach was based on a multivariate ordination method that uses environmental and species assemblage data to correlate the occurrence of many species with ecological factors. Dolédec et al. (2000) demonstrated that OMI is suited for finding the most structuring environmental gradients in species distributions. The ordination diagrams of OMI analysis from the niche() function of the ade4 package in R software (Dray and Dufour, 2007) are based on the table of normalized environmental variables and the floristic table. In the OMI scatterplot, the distance of the centroid of a species to the origin of the diagram is an estimate of the environmental marginality of this species. A species with a high marginality is constrained by a narrower environmental requirement compared to other species, i.e. it has a more specialized niche in the context of the analysis. The OMI releases also the species tolerance, which is a measurement of the species niche breadth. Marginality and tolerance are correlated when common species have the broader niche breadth, but the residual tolerance is not correlated to marginality (Dolédec et al., 2000). Niche parameters, marginality and residual tolerance values, were computed with the niche.params() function (R ade4) and compared between A. tragacantha, its companion species, species common in the study area and to mean values computed for all the species. To illustrate the ordination diagrams of OMI by A. tragacantha total density (number of individuals counted in each 100 m² plots) we used the coordinates of each relevé along the OMI axes to form a scatterplot of circles with diameter proportional to A. tragacantha density with the R function "point". Spearman correlations between environmental variables and OMI axes were plotted as a heatmap (R cor function and ggcorrplot function; Kassambara, 2016) for inferences of the main ecological gradient revealed by OMI.

186 187

188

189

190

191

192

193

194

195

196

197

198

199

200

166

167

168

169

170

171

172

173

174

175

176

177

178

179

180

181

182

183

184

185

2.4.2. Generalized Joint Attribute Modelling method (GJAM)

Our second approach of niche modelling was based on GJAM method developed by Clark et al. (2017). We used it to quantitatively estimate the sensitivity and response of *A. tragacantha* size stage densities to the main ecological gradients. We achieved a pilot analysis to control that congruent inferences were obtained while using either the eleven environmental variables or the OMI axis, which allowed to choose the OMI axes as predictor variables for GJAM. The response variables were the presence/absence of all plant species present in at least 25 relevés (*i.e.* 5% of the data) and *A. tragacantha* densities. Two GJAM models were fitted with the main OMI axis as predictors: (i) *A. tragacantha* density of all living individuals (hereafter named "total density") as first model and (ii) the five size stage densities (0-10 cm, 11-50 cm, 51-100 cm, 101-200 cm, only living individuals) as second model. GJAM was performed with the following model parameters: linear terms, non-informative prior for the coefficients and covariance matrix, 10,000 iterations with a burn-in of 2,500 iterations. The response variables concerning *A. tragacantha* were coded as "DA"

(discrete counts) and the floristic data as "PA" (presence/absence). *Astragalus tragacantha* was removed from the list of plant species involved in the analysis. We controlled the convergence of the model and the model fitting to data by using the outputs of GJAM. We used build-in gjamplot functions to produce the matrix of beta coefficients and a clustering of the response variables based on sensitivity. Sensitivity to environmental predictors were displayed with boxplots. Beta coefficients were summarized in a table to show the response of *A. tragacantha* to ecological gradients.

Scripts and data of our analyses are deposed in DRYAD database (doi:10.5061/dryad.bzkh1898p). We used the following packages: ade4 (Dray and Dufour, 2007), adegenet (Jombart, 2008), labdsv (Roberts, 2013), gjam (Clark et al., 2017), and ggcorrplot (Kassambara, 2016).

Table 1: Population sizes and densities of Astragalus tragacantha in Provence by sectors and sub-sectors based on the 1,571 squares of 100 m².

Sector	Sub-sector	Total number of individuals	Percentage of total number of individuals	Minimum density (individual/100 m²)	Maximum density (individual/100 m²)	Mean proportion of individuals smaller than 10cm (%)	Mean density (individual/100 m²)	Number of occupied 100 m ² squares	Area of occupancy (number of squares x 100 m²)
County of Bouches-du-	Rhône	4,349	88.41%	1	34	4.6	2.73	1,401	14.01 ha
	Total	2,252	45.78%	1	34	6.8	3.36	669	6.69 ha
	Calanque de Callelongue	104	2.11%	1	13	4.8	4.52	23	0.23 ha
	Calanque de la Mounine	28	0.57%	1	5	0	2.33	12	0.12 ha
	Calanque de Marseilleveyre	307	6.24%	1	13	4.9	2.49	123	1.23 ha
	Calanque des Queyrons	3	0.06%	3	3	33.3	3.00	1	0.01 ha
	Calanque des trous	227	4.61%	1	27	15.4	3.66	62	0.62 ha
	Cap Croisette - la Maronnaise	409	8.31%	1	14	9.3	2.73	150	1.5 ha
Calanques littoral	Escalette	186	3.78%	1	14	0.5	3.88	48	0.48 ha
area (Marseille)	La Poulidette	15	0.3%	1	5	6.7	3.75	4	0.04 ha
	Maïre	11	0.22%	1	2	0	1.10	10	0.1 ha
	Mauvais pas	53	1.08%	1	5	0	1.93	27	0.27 ha
	Mont Rose	738	15%	1	34	4.6	4.92	150	1.5 ha
	Parking des Goudes	88	1.79%	1	12	11.4	2.32	38	0.38 ha
	Samena	10	0.2%	1	2	0	1.00	8	0.08 ha
	Sormiou Cap Redon	73	1.48%	1	16	16.4	3.17	23	0.23 ha
	Marseille – Pointe Carinade	3	0.06%	1	1	0	3.00	1	0.01 ha
	Total	8	0.16%	1	3	0	1.50	6	0.06 ha
Calangues inland area	La Cayolle	2	0.04%	1	1	0	1.00	2	0.02 ha
(Marseille)	Sablières Anjarre	2	0.04%	1	1	0	1.00	2	0.02 ha
(marsenie)	Luminy	4	0.08%	1	3	0	2.00	2	0.02 ha
La Ciotat	Bec de l'Aigle	173	3.52%	1	15	9.8	2.75	63	0.36 ha
	Total	1,054	21.43%	1	18	1	2.85	370	3.7 ha
Pomègues (Frioul	Fort Pomègues	133	2.7%	1	8	0	1.82	73	0.73 ha
archipelago)	Port de Pomègues	124	2.52%	1	18	0	3.18	39	0.39 ha
	Sémaphore de Pomègues	797	16.2%	1	18	1.4	3.09	258	2.58 ha
	Total	859	17.46%	1	22	3.6	2.94	292	2.92 ha
	Calanque de Morgiret	662	13.46%	1	22	4.7	3.39	195	1.95 ha
Ratonneau (Frioul	Calanque du Berger	35	0.71%	1	9	0	3.50	10	0.1 ha
archipelago)	Hôpital Caroline	42	0.85%	1	4	0	1.83	23	0.23 ha
	Pointe Brigantin	83	1.69%	1	12	0	1.89	44	0.44 ha
	Port de Banc - Fort de Ratonne	37	0.75%	1	5	0	1.85	20	0.2 ha
County of Var		570	11.59%	1	17	0	1.78	170	1.7 ha
Six-Fours-les-plages	Cap Nègre	1	0.02%	1	1	0	1.00	1	0.01 ha
	Total	569	11.57%	1	17	0.9	2.56	169	1.69 ha
	Amphitria	431	8.76%	1	17	0.9	2.91	101	1.05 Ha
			8.76% 0.26%	1	17 5		2.91	101 5	1.01 na 0.05 ha
Cap Sicié	Bau Rouge	13		1	-	7.7			
•	Grande pointe des Jonquiers	105	2.13%	1	6	1	1.88	56	0.56 ha
	La Verne	19	0.39%	1	8	0	3.17	6	0.06 ha
	Plage de la Fosse	1	0.02%	1	1	0	1.00	1	0.01 ha
Total in France		4.919	100%	1	34	4.5	2.5	1.571	15.71 ha

3. Results

3.1. Population assessment of Astragalus tragacantha in Provence

The 4,919 individuals of *A. tragacantha* counted in southern France are distributed only in a total Area Of Occupancy (AOO) of 15.71 ha. The density estimates and AOOs are disparate among and within sectors (Table 1). 45.8% of individuals are in the "Calanques littoral" sector and 25.1% on Frioul archipelago ("Pomègues" and "Ratonneau") indicating that the areas in the vicinity of Marseille encompass ca 70% of the Provence total number of individuals. Remarkably, 88.4% of the individuals of *A. tragacantha* live inside the Calanques National Park ("Bouches-du-Rhône" county) and only 11.6% elsewhere ("Var" county). A high variance is observed at the 100 m² plot level ranging from 1 to 34 individuals. The maximum density is heterogeneous within sectors, as for instance, "Calanques littoral" sector where maximum densities varies from 2 to 27 ind./100 m². Sectors holding the higher number of plants such as "Calanques littoral", "Pomègues" and "Ratonneau" show the lower populations isolation, whereas sectors "Six-fours-les-plages" and "Cap Sicié", holding a very low number of plants show the highest population isolation (Table S1 in sup. mat.). Within the Calanques National Park the "Calanques inland" area is characterized by three isolated occurrences accounting for a total of 8 individuals.

Table 2: Proportion of crossed classes of the mean individual diameter and mean individual foliar necrosis rate calculated for the 4,919 individuals of *Astragalus tragacantha* counted in Provence.

	Mean diameter								
Foliar necrosis rate	Inferior to 10cm	Between 10 and Between 51 and		Between 101	Superior to 200				
		50 cm	100 cm	and 200 cm	cm				
Inferior to 10%	3.8%	14.4%	11.9%	3.1%	0.5%				
Between 10 and 50%	0.5%	14%	19.7%	8.3%	1.8%				
Superior to 50%	0%	4.8%	6.1%	3.9%	1%				
Dead (i.e. 100%)	0.1%	3.1%	2.5%	0.6%	0%				
% of living plants	4.3%	33.2%	37.7%	15.3%	3.3%				

Among the 4,919 individuals, 4,614 are alive (e.g. with necrosis ratio inferior to 100%) and 37.7% present a mean diameter between 50 and 100 cm which is the most abundant size stage (Erreur! Source du renvoi introuvable.). Overall, the mean proportion of individuals inferior to 10 cm in size is 4.3% but more than half of subsectors (51.5%) have no small individuals. The highest

numbers of small individuals are observed in the "Calanques littoral" sector (especially "Escalette", "Goudes", and "Cap Redon" subsectors) where the proportion vary from 11 to 16%.

The foliar necrosis is high, most individuals (66.3%) present a foliar necrosis superior to 10% (Table 2, Fig. 2) and 22% have a foliar necrosis superior to 50% of the cushion.

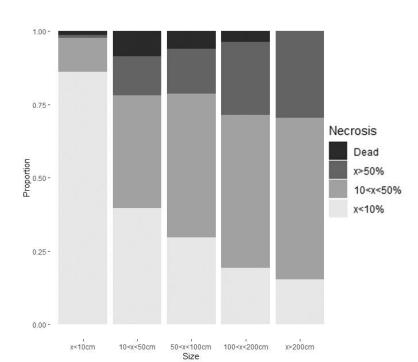


Fig. 2: Proportion of the individual foliar necrosis rate for each size stage of the 4,919 *Astragalus tragacantha* individuals in Provence (see also Table 2).

3.2. The realized niche and environmental drivers of demography

The indicator species analysis reveals a significative value (p value ≤1%) for 20 plant species in presence of *A. tragacantha* and 15 in absence (Table S2 in sup. mat.). In presence of *A.* tragacantha, only six species have an indicator value superior or equal to 0.5 with a specificity ranging from 0.68 to 0.72 and a fidelity ranging from 0.45 to 0.76. In a decreasing order of indicator value, these companion plant species of *A. tragacantha* are *Catapodium marinum* (L.) C.E. Hubbard, *Valantia muralis* L., *Limonium pseudominutum* Erben, *Lotus cytisoides* L., *Crithmum maritimum* L., and *Camphorosma monspeliaca* L.. On the opposite, some species which are common in Provence shrublands are almost never found with *A. tragacantha* such as shrubs or small trees as *Erica multiflora* L., *Quercus coccifera* L., *Rhamnus alaternus* L., but also small chamaephytes such as *Globularia alypum* L. or *Thymus vulgaris* L.

The OMI analysis sets the realized niche of *A. tragacantha* in a multivariate space built by the main ecological gradients shaping plant communities (Fig. 3). The first four OMI axes account for 85% of the total inertia. The correlation among OMI axes and habitat variables is shown in the heatmap of Spearman Rho correlations (Fig. S1 in sup. mat.). The first OMI axis (53% of inertia) opposes woody vegetation, increasing with elevation, to biotopes close to the shoreline. The second OMI axis (14% of inertia) associates facing north sites with herbaceous cover. The third OMI axis (10% of inertia) opposes rock cover to herbaceous cover and litter cover. The fourth OMI axis (8% of inertia) opposes opened places with high bare soil and stone covers to places occupied by woody vegetation. On diagram defined by the two main ecological gradients (OMI axes 1 and 2), the density of *A. tragacantha* is higher on the right part (Fig. 3). These sites are situated in opened littoral biotopes.

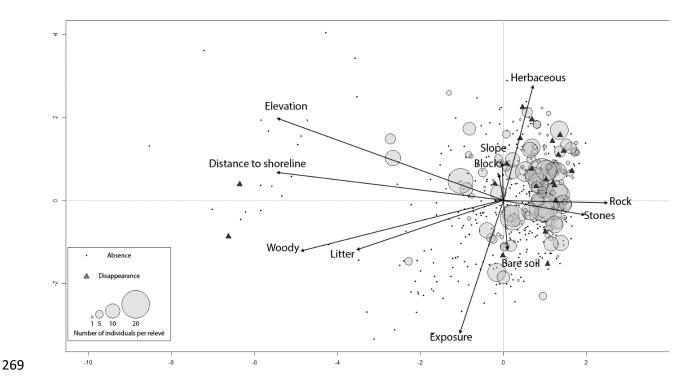


Fig. 3: Multivariate analysis of the realized niche of *Astragalus tragacantha* in Provence shown by diagram of the Outlying Mean Index (OMI) method. Arrows correspond to environmental variables, black dots are relevés without *A. tragacantha*, grey circles are relevés with *A. tragacantha*, the diameter being proportional to the number of individuals within the relevé. Triangles indicate plots where *A. tragacantha* disappeared between 2007 and 2019.

Analyses of niche parameters show that over all plant species, the mean standardized marginality is 31 with a 95% confidence interval between 28 and 38. The mean residual tolerance is 57 with a 95% confidence interval between 54 and 60. As expected, the plant species being common in the study area and in Provence littoral have lower marginality and higher residual tolerance : e.g. *Brachypodium retusum* (Pers.) P.Beauv. (marginality = 2.1, residual tolerance = 78), *Erica multiflora* (marginality =9.8, residual tolerance =71), *Lobularia maritima* (L.) Desv. (marginality =1.8, residual tolerance = 87), *Matthiola incana* (L.) R. Br. (marginality =7.7, residual tolerance =87), *Pinus halepensis* Miller (marginality = 9, residual tolerance = 75), or *Pistacia lentiscus* L. (marginality =5.8, residual tolerance =77). *Astragalus tragacantha* and its seven companion plant species have a mean marginality of 9, and a mean residual tolerance of 80. *Astragalus tragacantha* alone shows a mean marginality of 8 and a mean residual tolerance of 82. Thus, in the study area, *A. tragacantha* and its companion plant species have similar niche parameters indicating a low marginality and high tolerance that do not support a restricted amplitude of the realized niche.

GJAM modelling method quantitatively estimated the sensitivity and response of *A. tragacantha* demography to the main ecological gradients (OMI axes). For the two GJAM models,

analyzing the total density of A. tragacantha or the density of the five size stages, the response matrix was reduced to height dimensions. The models well converge, and the environmental predictors and response variables are well predicted (Fig. S2 in sup. mat.). Model sensitivities and responses to ecological gradients (Fig. S3 in sup. mat. and Table 3) were different among the total density and the different size stages of A. tragacantha. The A. tragacantha total density is mostly determined by the first and fourth ecological gradients, OMI_1 and OMI_4 ("All stages", Table 3). This result indicates that A. tragacantha total density is increasing when elevation and wood cover are decreasing as well as when bare soil is increasing. The second ecological gradient, OMI 2, opposing south facing to north facing places has also a small but significant effect indicating that A. tragacantha is responding positively to north facing, such places having also higher herbaceous cover (Fig. 3). Similar effects are observed for the most populated stages, the D50 (33% of the counts) and D100 size stage (38% of the counts). The main differences are observed for the D10 and the D200 and Dsup 200 size stages which are not sensitive to the second and fourth OMI axis. The only significant response of the last size stage (Dsup200) is for the third axis indicating a preference of the biggest individuals for places with high herbaceous and litter cover rather than rocky outcrops. By comparison to other size stages, the smallest individuals have the most important responses to the first and third OMI axes indicating their preference for opened places near the sea, with a low wood cover and with herbaceous rather than rock cover.

308309

310

311

312

313

314

291

292

293

294

295

296

297

298

299

300

301

302

303

304

305

306

307

Table 3: Significative positive or negative responses of *Astragalus tragacantha* population parameters to ecological gradients estimated by GJAM. "All stages" indicates that all individuals were considered whereas "D0-10" to "Dsup200" indicate that individuals were organized as size stages according to the mean individual diameter (cm) from the smallest to the biggest individuals. Dead individuals were removed.

Ecological	from	to						
gradient	negative pole	positive pole	All stages	D10	D50	D100	D200	Dsup200
OMI_1	high elevation,	lowland,						
	wood	close to sea	4.1	0.54	0.35	0.42	0.22	ns
OMI_2	south facing	North facing	1.8	ns	0.15	0.252	ns	ns
OMI_3	rocky places	herb	ns*	0.42	ns	0.27	0.25	0.29
OMI_4	bare soil, stones	wood	-5.4	ns	-0.18	-0.49	ns	ns

^{*}ns= non significative value

316

317

318

319

315

The differences among size stages appeared also clearly when they are clustered with the other species based on their responses to ecological gradients (Fig. S4 in sup. mat.). The first three stages (D10 to D100) are grouped together into one of the three main clusters. In this group, we

observed the companion plant species of *A. tragacantha* (previous results) such as *Camphorosma monspeliaca, Plantago subulata L., Limonium pseudominutum, Catapodium marinum, Valantia muralis* and *Lotus cytisoides*. Yet, these three stages did not share the same companions. The first stage (D10) is separated from the stages D50 and D100 and the last stages, D200 and Dsup200 are clustered together in association with a different community composed of *Euphorbia pithyusa* L., *Plantago lagopus* L., *Lagurus ovatus* L., or *Lobularia maritima* (Fig. S4).

4. Discussion

4.1. A dangerous demographic situation

In southern France, *Astragalus tragacantha* is reaching 4,919 individuals distributed in seven sectors. It is worth noting that all these sectors are situated within or in the vicinity of cities in a context of more than one century of urbanization and land uses changes. We observed a great heterogeneity of abundance within *A. tragacantha* distribution. In fact, at the western part of the range 84.7% of the individuals are concentrated in the "Calanques littoral" area and on the Frioul archipelago (Pomègues and Ratonneau islands) representing a 10 km radius area. The "Cap Sicié" population, which represents 11% of all individuals, is more than 50 km away from these main areas on the east side of the range (Fig. 1, Table 1). All other sectors present few individuals, weak densities and are distant from each other in several tens kilometers, especially for the eastern populations.

Such situation of spatial fragmentation and unbalanced population raises questions on the persistence of especially small and isolated populations (Ouborg et al., 2006; Frankham et al., 2014). Theoretical models predict that any kind of stochasticity (demographic, genetic, environmental) will exponentially increase the extinction risk of small and isolated popultions (Ovaskainen and Meerson, 2010). Schurr et al. (2019) have shown the existence of both inbreeding and outbreeding depression within and among the *A. tragacantha* populations and observed that different predominant pollinators are confined in different sites: *Anthophora plumipes* Pallas (1772) in the "Cap Croisette" sub-sector, *Eucera caspica* Morawitz (1873) on Frioul archipelago, and *Bombus terrestris* L. (1758) in the sector of "Calanque des Trous". This interaction with pollinators being restricted at a fine scale may worsen the impact of population fragmentation. Their results suggest that fragmentation is already impacting *A. tragacantha* population fitness even in the sites where the abundance of *A. tragacantha* is the highest.

At first glance, the low frequency of smallest and biggest individuals (4.3% and 3.3%), with most intermediate sizes individuals (Table 2), suggests a stable population type by comparison to the demography of *Astragalus exscapus* L., an endangered steppe grassland species (Kienberg and Becker, 2017). However, by contrast to *A. exscapus*, seedlings and plantlets were very rarely

observed during 15 years of a regular field survey (L. Affre pers. com). This is also in contrast with the observation of larger amount of seedling and plantlets in populations of *Astragalus angustifolius*Lam. on Mount Lebanon which lives on deeper soils and is a close relative of *A. tragacantha* (A. Baumel pers. com.). Moreover, by comparison to previous field campaigns (Affre et al., 2015; Pouget et al., 2016), this new updated survey shows that *A. tragacantha* has not colonized any new habitats, even within the subsectors near living individuals. The habitat requirements represent important drivers of *A. tragacantha* density but dispersal to new areas is certainly also a crucial factor. Survey of dispersal for *A. exscapus* revealed a very low dispersal potential leading to the clumping of individuals (Becker, 2010), a spatial pattern observed for *A. tragacantha*. Although our study does not estimate dispersal, we showed that *A. tragacantha* has similar niche marginality and tolerance than its companion plant species who are more abundant, suggesting a disequilibrium between probability of local extinction and recolonization for *A. tragacantha*. This is also supported by the OMI analyses showing the existence of several suitable sites where *A. tragacantha* is absent. Most of these sites are close to occurrences and could be reachable if a dispersal agent was present.

A final point of concern is that only the small individuals have low ratio of necrosis. Above 10 cm of diameter, all size stages show a necrosis rate superior to 10% of their cushion. We counted also 305 individuals having a 100% foliar necrosis ratio and which are probably dead. Representing 6.2% of the total number of individuals they suggest that mortality rate is strong. Such important foliar necrosis rate was not observed in closely related species of *A. tragacantha* living on deeper soils (A. Baumel com. pers.). Deciphering between polluted sea sprays and water stress deficit as causes for foliar necrosis is an important issue that deserves an *adhoc* study.

4.2. Is population vulnerability caused by a restricted niche breadth?

The ecological niche analyses show that habitat openness is required for *A. tragacantha* individuals that avoid competition from woody plant species. South facing places with high rock areas are less suitable than more north facing situations with more soil and herbaceous cover. These results indicate that drought is likely to also limit the expansion of the species. Is this enough to explain the vulnerability of the *A. tragacantha* populations? In fact, the similar niche parameters between *A. tragacantha* and its companion plant species, which are less vulnerable and more common, do not support the hypothesis of a range limited by the realized niche.

On the other hand, GJAM models revealed different responses to ecological gradients among the different size stages. Postulating that small individuals are more representative of the last regeneration event than the bigger ones, we can hypothesize that regeneration is higher in opened places near the sea, with a low wood cover and with herbaceous rather than rock cover. The smallest individuals, which are also the one having lowest foliar necrosis rate, are associated to an original

plant community indicating that the regeneration niche is more restricted than the current realized niche. Soil depth is important for germination (Bullied et al., 2012) and studies on *Astragalus* species underline the importance of seed dispersal toward bare soil areas for recruitment (Becker, 2010; Baer and Maron, 2019, 2020). Indeed, sufficiently deep soil allowing water retention is required for the seed emergence whereas once taller adult individuals develop their root system, soil depth become less crucial for their survival, especially under Mediterranean climate (Padilla and Pugnaire, 2007).

Therefore, regeneration of A. tragacantha is subject to a dual constraint caused by the requirement of open habitat and low competition from woody plants on the one hand, and low rock cover to allow seed germination on the other. The fact that these conditions are limited within the realized niche suggests that the habitat of A. tragacantha has changed. In the past, the strong grazing pressure by cattle on woody plant regeneration (Romey et al., 2015) may have been favorable to A. tragacantha and the abandon of pastoral activities contributed to current fragmentation. In the OMI analysis, the scattered occurrences on the left part of the diagram (Fig. 3) are related to the less suitable places where woody vegetation develops. In these environments, the disappearance of A. tragacantha from relevés (corresponding to triangles in Fig. 3) indicates that local extinction occurred in less than 20 years. In association with historical occurrences, these extinction of patches of A. tragacantha far from the coastline (currently in woods), are insights indicating a wider realized niche breadth in the past. These results highlights that extinction debt (Tilman et al., 1994; Hanski and Ovaskainen, 2002) is probably a reality for A. tragacantha. In the same study area, Martín-Queller et al. (2017) analyzed the impact of fragmentation on plant communities and revealed that it was higher for perennial plants and higher in islands, suggesting as here that extinction debt is likely in Provence for several plant species, including A. tragacantha. Our results and inferences are consistent with the ecological characteristics of declining species (Scheele et al., 2017).

5. Conclusion

The results of this study do not support the hypothesis that a too narrow niche by itself explains the vulnerability of *A. tragacantha*. However, niche modelling by GJAM supports a restricted regeneration niche, a wider niche in the past and that ecological constraints on dispersal and recruitment are important drivers of *A. tragacantha's* vulnerability. The high foliar necrosis rate revealed here is also of concern and calls for monitoring at the individual level. In this context, our study constitutes the basis of a long-term demographic survey of *A. tragacantha* and the essential prerequisites to guide the conservation of its populations. Conservation actions should aim to (i) increase abundance and (ii) expand current realized niche. Reinforcement of *A. tragacantha* populations and (re)introduction in favorable habitats are therefore needed.

425 426 Acknowledgements 427 We thank the European Union for financial support of the LIFE Habitats Calangues project (LIFE16 428 NAT / FR / 000593, 2017-2022); the Regional Agency for the Environment - Regional Agency for the 429 Biodiversity (ARPE-ARB) Provence-Alpes-Côte-d'Azur for the coordination of the LIFE Habitats 430 Calanques project; the Departmental Council of Bouches-du-Rhône, the City of Marseille and the 431 Calanques National Park for field access, Daniel Pavon (IMBE) for its expertise on floristic taxonomy. 432 433 **Supplementary materials** 434 Data sets and R scripts were deposed in DRYAD data base and are available at the URL: 435 doi:10.5061/dryad.bzkh1898p 436 Supplementary materials can be found in the online version and contain tables and figures 437 completing results. 438 **Table S1:** Synthesis of distances between individuals for all seven sectors. 439 Table S2: Specificity, Fidelity and Indicator species values for taxa in presence or absence of A. tragacantha. Only taxa with p values inferior or equal to 1% were kept 440 441 • Fig. S1: Spearman Rho correlations among environmental variables and the OMI axes 442 gradients identified by the Outlying Mean Index method and used here to design the main 443 ecological gradients structuring plant communities in the range area of Astragalus tragacantha. The variables are elevation above sea level, distance to the sea, slope orientation, 444 and covers of woody plants, herbaceous plants, rock, block, stone, bare soil and litter, 445 respectively. 446 • Fig. S2: Environmental and response variables prediction by GJAM model. 447 448 • Fig. S3: GJAM analysis of sensitivity of Astragalus tragacantha total density ("all stages") and 449 size stages to ecological gradients obtained by OMI. Plant size increased from D10 to Dsup200

453

Bibliography

450

451

452

454

Abdel Samad, F., Medail, F., Baumel, A., Yakovlev, S.S., Roukoz, A., Tohme, G., Tohme, H., Bou Dagher Kharrat, M., 2020. New insights on the conservation status of the endangered coastal endemic plant Astragalus berytheus (Fabaceae) in Lebanon. Oryx 1–3. https://doi:1017/S0030605320000149.

same model response than *A. tragacantha*.

Fig. S4: Cluster of species and Astragalus tragacantha size stages based on response to

ecological gradients (β coefficients of GJAM model). This figure helps to find species having the

- 458 Affre, L., Dumas, P.J., Dumas, E., Laffont-Schwob, I., Tatoni, T., 2015. Regard écologique sur le recul
- 459 stratégique : atouts et risques pour la diversité végétale péri-urbaine marseillaise. VertigO Hors-Série
- 460 21, 13p. https://doi.org/10.4000/vertigo.15748.
- 461 Allen, J.R., Forrest, M., Hickler, T., Singarayer, J.S., Valdes, P.J., Huntley, B., 2020. Global vegetation
- 462 patterns of the past 140,000 years. J. Biogeogr. 47, 2073–2090. https://doi.org/10.1111/jbi.13930.
- Baer, K.C., Maron, J.L., 2019. Declining demographic performance and dispersal limitation influence
- the geographic distribution of the perennial forb Astragalus utahensis (Fabaceae). J. Ecol. 107, 1250–
- 465 1262. https://doi.org/10.1111/1365-2745.13086.
- 466 Baer, K. C., Maron, J. L., 2020. Ecological niche models display nonlinear relationships with
- 467 abundance and demographic performance across the latitudinal distribution of Astragalus utahensis
- 468 (Fabaceae). Ecol. and Evol. 10, 8251–8264. https://doi.org/10.1002/ece3.6532.
- Barbour, M.G., 1978. Salt spray as a microenvironmental factor in the distribution of beach plants at
- 470 point Reyes, California. Oecologia 32, 213–224.
- 471 Becker, T., 2010. Explaining rarity of the dry grassland perennial *Astragalus exscapus*. Folia Geobot.
- 472 45, 303–321.
- Boulangeat, I., Lavergne, S., Van Es, J., Garraud, L., Thuiller, W., 2012. Niche breadth, rarity and
- ecological characteristics within a regional flora spanning large environmental gradients. J. Biogeogr.,
- 475 39, 204–214. https://doi.org/10.1111/j.1365-2699.2011.02581.x
- 476 Brown, J. H., 1984. On the relationship between abundance and distribution of species. Am. Nat.,
- 477 124, 255–279.
- 478 Bullied, J.W., van Acker, R.C., Bullock, P.R., 2012. Review: Microsite characteristics influencing weed
- 479 seedling recruitment and implications for recruitment modeling. Can. J. Plant Sci. 92, 627–650.
- 480 https://doi.org/10.4141/cjps2011-281.
- 481 Clark, J.S., Nemergut, D., Seyednasrollah, B., Turner, P.J., Zhang, S., 2017. Generalized joint attribute
- 482 modeling for biodiversity analysis: Median-zero, multivariate, multifarious data. Ecol. Monogr. 87,
- 483 34-56. https://doi.org/10.1002/ecm.1241
- Cogoni, D., Fenu, G., Porceddu, M., Bacchetta, G., 2014. Astragalus gennarii Bacch. Et Brullo. in:
- 485 Rossi, G., Bacchetta, G., Fenu, G., Foggi, B., Gennai, M., Gargano, D., Montagnani, C., Orsenigo, S.,
- Peruzzi, L. (Eds.), Schede per una Lista Rossa della Flora vascolare e crittogamica Italiana. Inf. Bot. Ital.
- 487 46, 103–105.
- 488 De Caceres, M., Legendre, P., 2009. Associations between species and groups of sites: indices and
- 489 statistical inference. Ecology 90, 3566–3574.
- 490 Davies, C.E., Moss, D., Hill, M.O., 2004. EUNIS Habitat Classification Revised 2004. Report to
- 491 European Environment Agency, European Topic Centre on Nature Protection and Biodiversity. pp 1–
- 492 307.
- 493 Delauge, J., Meyer, D., Noble, V., Chondroyannis, P., 2013. Le portail des données naturalistes
- 494 SILENE1 en région Provence-Alpes-Côte d'Azur. Les données environnementales en libre accès,
- 495 Netcom. 27, 245-253. https://doi.org/10.4000/netcom.1362.

- 496 Dolédec, S., Chessel, D., Gimaret-Carpentier, C., 2000. Niche separation in community analysis: A new
- 497 method. Ecology 81, 2914–2927. https://doi.org/10.1890/0012-
- 498 9658(2000)081[2914:NSICAA]2.0.CO;2.
- 499 Doxa, A., Albert, C.H., Leriche, A., Saatkamp, A., 2017. Prioritizing conservation areas for coastal plant
- diversity under increasing urbanization. J. Environ. Manage. 201, 425–434.
- 501 https://doi.org/10.1016/j.jenvman.2017.06.021.
- Dray, S., Dufour, A.B., 2007. The ade4 package: Implementing the duality diagram for ecologists. J.
- 503 Stat. Softw. 22, 1–20. http://www.jstatsoft.org.
- 504 European Commission, 2013. Interpretation Manual of European Union Habitats-EUR 28. Version
- April 2013. DG Environment –Nature and biodiversity,144 p.
- 506 Fenu, G., Cogoni, D., Ulian, T., Bacchetta, G., 2013. The impact of human trampling on a threatened
- 507 coastal Mediterranean plant: the case of *Anchusa littorea* Moris (Boraginaceae). Flora 208, 104–110.
- 508 https://doi.org/10.1016/j.flora.2013.02.003.
- 509 Fenu, G., Bacchetta, G., Charalambos, S. C., Fournaraki, C., del Galdo, G. P. G., Gotsiou, P., Kyratzis, A.,
- 510 Piazza, C., Vicens, M., Pinna, M. S., de Montmollin, B., 2019. An early evaluation of translocation
- actions for endangered plant species on Mediterranean islands. Plant Divers. 41, 94–104.
- 512 https://doi.org/10.1016/j.pld.2019.03.001.
- 513 Frankham, R., Bradshaw, C.J.A., Brook, B.W., 2014. Genetics in conservation management: revised
- recommendations for the 50/500 rules, Red List criteria and population viability analyses. Biol.
- 515 Conserv. 170, 56–63. https://doi.org/10.1016/j.biocon.2013.12.036.
- Gaston, K.J., 1994. Rarity. Chapman & Hall, London.
- 517 Gauthier, P., Bernard, C., Thompson, J.D., 2019. Exploring vulnerability of listed Mediterranean plants
- in relation to risks of population loss. J. Nat. Conserv. 51, 125736.
- 519 https://doi.org/10.1016/j.jnc.2019.125736.
- 520 Hanski, I., Kouki, J., Halkka, A., 1993. Three explanations of the positive relationship between
- distribution and abundance of species. In Ricklefs, R.E., Schluter, D., (eds) Species diversity in
- 522 ecological communities: historical and geographical perspectives. University of Chicago Press,
- 523 Chicago, pp 108–116.
- Hanski, I., Ovaskainen, O., 2002. Extinction debt at extinction threshold. Conserv. Biol. 16, 666–673.
- 525 https://doi.org/10.1046/j.1523-1739.2002.00342.x.
- Hardion, L., Baumel, A., Dumas, P.J., Duong, N., Affre, L., Tatoni, T., 2010. Phylogenetic relationships
- 527 and infrageneric classification of Astragalus tragacantha L. (Fabaceae), inferred from nuclear
- ribosomal DNA Internal transcribed spacers data (nrDNA ITS). Ecol. Mediterr. 36, 99–106.
- 529 Hardion, L., Dumas, P.J., Abdel Samad, F., Bou Dagher Kharrat, M., Surina, B., Affre, L., Médail, F.,
- 530 Bacchetta, G., Baumel, A., 2016. Geographical isolation caused the diversification of the
- 531 Mediterranean thorny cushion-like Astragalus L. sect. Tragacantha DC. (Fabaceae). Mol. Phylogenet.
- 532 Evol. 97, 187–195. https://doi.org/10.1016/j.ympev.2016.01.006.
- 533 Heywood, V.H., 2014. An overview of in situ conservation of plant species in the Mediterranean. Fl.
- 534 Medit. 24, 5–24. doi: 10.7320/FlMedit24.005.

- 535 Jombart, T., 2008. Adegenet: A R package for the multivariate analysis of genetic markers.
- 536 Bioinformatics 24, 1403–1405. https://doi.org/10.1093/bioinformatics/btn129.
- 537 Kassambara, A., 2016. ggcorrplot: Visualization of a Correlation Matrix using'ggplot2'. R Package. URL
- 538 http://www.sthda.com/english/wiki/ggcorrplotversion 0.1, 1.
- 539 Kienberg, O., Becker, T., 2017. Differences in population structure require habitat-specific
- conservation strategies in the threatened steppe grassland plant Astragalus exscapus. Biol. Conserv.
- 541 211, 56–66. https://doi.org/10.1016/j.biocon.2017.05.002.
- Laffont-Schwob, I., Dumas, P.J., Pricop, A., Rabier, J., Miché, L., Affre, L., Masotti, V., Prudent, P.,
- Tatoni, T., 2011. Insights on metal-tolerance and symbionts of the rare species Astragalus
- 544 tragacantha aiming at phytostabilization of polluted soils and plant conservation. Ecol. Mediterr.
- 545 Rev. Int. Ecol. Med. 37, 57–62.
- Le Berre, M., Diadema, K., Pires, M., Noble, V., Debarros, G., Gavotto, O., 2017. Hiérarchisation des
- 547 enjeux de conservation de la flore en région Provence-Alpes-Côte-d'Azur. Rapport inédit,
- 548 CBNMed,CBNA, Région Provence-Alpes-Côte d'Azur, 30 pages.
- Le Berre, M., Noble, V., Pires, M., Médail, F., Diadema, K., 2019. How to hierarchise species to
- determine priorities for conservation action? A critical analysis. Biodivers. Conserv. 28, 3051–3071.
- Lotze, H.K., Lenihan, H.S., Bourque, B.J., Bradbury, R.H., Cooke, R.G., Kay, M.C., Kidwell, S.M., Kirby,
- 552 M.X., Peterson, C.H., Jackson, J.B.C., 2006. Depletion degradation, and recovery potential of estuaries
- and coastal seas. Science 312, 1806–1809. https://doi: 10.1126/science.1128035.
- Martín-Queller, E., Albert, C.H., Dumas, P.J., Saatkamp, A., 2017. Islands, mainland, and terrestrial
- fragments: How isolation shapes plant diversity. Ecol. Evol. 7, 6904–6917.
- 556 https://doi.org/10.1002/ece3.3150.
- 557 Mendoza-Fernández, A.J., Pérez-García, F.J., Martínez-Hernández, F., Medina-Cazorla, J.M., Garrido-
- Becerra, J.A., Calvente, M. E. M., Romero, J.S., Mota, J.F., 2014. Threatened plants of arid ecosystems
- in the Mediterranean Basin: A case study of the south-eastern Iberian Peninsula. Oryx, 48, 548-554.
- 560 https://doi.org/10.1017/S0030605313000495.
- 561 Mendoza-Fernández, A. J., Martínez-Hernández, F., Salmerón-Sánchez, E., Pérez-García, F. J., Teruel,
- B., Merlo, M. E., Mota, J. F., 2021. The Relict Ecosystem of Maytenus senegalensis subsp. europaea in
- an Agricultural Landscape: Past, Present and Future Scenarios. Land, 10, 1.
- 564 https://doi.org/10.3390/land10010001.
- Ovaskainen, O., Meerson, B., 2010. Stochastic models of population extinction. TREE 11, 643–652.
- 566 https://doi.org/10.1016/j.tree.2010.07.009.
- Orsenigo, S., Montagnani, C., Fenu, G., Gargano, D., Peruzzi, L., Abeli, T., Alessandrini, A., Bacchetta,
- 568 G., Bartolucci, F., Bovio, M., Brullo, C., Brullo, S., Carta, A., Castello, M., Cogoni, D., Conti, F., Domina,
- G., Foggi, B., Gennai, M., Gigante, D., Iberite, M., Lasen, C., Magrini, S., Perrino, E.V., Prosser, F.,
- 570 Santangelo, A., Selvaggi, A., Stinca, A., Vagge, I., Villani, M., Wagensommer, R.P., Wilhalm, T.,
- Tartaglini, N., Duprè, E., Blasi, C., Rossi, G., 2018. Red Listing plants under full national responsibility:
- 572 Extinction risk and threats in the vascular flora endemic to Italy. Biol. Conserv. 224, 213–222.
- 573 https://doi.org/10.1016/j.biocon.2018.05.030.
- Ouborg, N.J., Vergeer, P., Mix, C., 2006. The rough edges of the conservation genetics paradigm for
- 575 Plants. J. Ecol. 94, 1233–1248. https://doi.org/10.1111/j.1365-2745.2006.01167.x.

- 576 Padilla, F.M., Pugnaire, F.I., 2007. Rooting depth and soil moisture control Mediterranean woody
- 577 seedling survival during drought. Funct. Ecol. 21, 489–495. https://doi.org/10.1111/j.1365-
- 578 2435.2007.01267.x.
- 579 Pogorzelec, M., Bronowicka-Mielniczuk, U., Serafin, A., Parzymies, M., 2020. The importance of
- habitat selection for the reintroduction of the endangered Salix lapponum L. in eastern Poland. J.
- 581 Nature Conserv. 54, 125785. https://doi.org/10.1016/j.jnc.2020.125785
- Pouget, M., Youssef, S., Dumas, P.J., Baumberger, T., San Roman, A., Torre, F., Affre L., Médail F.,
- Baumel, A., 2016. Spatial mismatches between plant biodiversity facets and evolutionary legacy in
- the vicinity of a major Mediterranean city. Ecol. Indicators 60, 736–745.
- 585 https://doi.org/10.1016/j.ecolind.2015.07.017.
- 586 QGIS Development Team, 2020. QGIS Geographic Information System. Open Source Geospatial
- 587 Foundation Project. Available at: http://qgis.osgeo.org.
- 588 Robert-Peillard F., Syakti, A.D., Coulomb, B., Doumeng, P., Malleret, L., Asia, L., Boudenne, J.-L., 2015.
- 589 Occurrence and fate of selected surfactants in seawater at the outfall of the Marseille urban sewage
- 590 system. Int. J. Env. Science Tech. 12, 1527–1538.
- 591 Roberts, D.W., 2013. Package 'labdsv': Ordination and Multivariate Analysis for Ecology. R Package.
- 592 URL: http://ecology.msu.montana.edu/labdsv/R/
- 593 Romey, C., Vella, C., Rochette, P., Andrieu-Ponel, V., Magnin, F., Veron, A., Talon, B., Landuré, C.,
- D'Ovidio, A-M., Delanghe, D., Ghilardi, M., Angeletti, B., 2015. Environmental imprints of landscape
- evolution and human activities during the Holocene in a small catchment of the Calanques Massif
- 596 (Cassis, southern France). Holocene 25, 1454–1469. https://doi.org/10.1177/0959683615585838.
- 597 Salducci, M.D., Folzer, H., Issartel, J., Rabier, J., Masotti, V., Prudent, P., Affre, L., Hardion, L., Tatoni,
- T., Laffont-Schwob, I., 2019. How can a rare protected plant cope with the metal and metalloid soil
- 599 pollution resulting from past industrial activities? Phytometabolites, antioxidant activities and root
- symbiosis involved in the metal tolerance of Astragalus tragacantha. Chemosphere 217, 887–896.
- 601 https://doi.org/10.1016/j.chemosphere.2018.11.078.
- Sau, S., Fois, M., Fenu, G., Cogoni, D., Bacchetta, G., 2014. Astragalus genargenteus Moris. Inf. Bot.
- 603 Ital. 46, 285–321.
- Sau S., Fenu, G., Cogoni, D., Bacchetta, G., 2015. Astragalus thermensis Vals. Inf. Bot. Ital. 47, 99–140.
- 605 Scheele, B.C., Foster, C.N., Banks, S.C., Lindenmayer, D.B., 2017. Niche contractions in declining
- species: mechanisms and consequences. TREE 32, 346–35.
- 607 https://doi.org/10.1016/j.tree.2017.02.013
- Schoeman, D., Dugan, J., Jones, A., Scapini, F., Schlacher, T., Lastra, M., Jones, A., Scapini, F.,
- 609 McLachlan, A., 2008. Sandy beach ecosystems: key features, sampling issues, management
- challenges and climate change impacts. Mar. Ecol. 29, 70–90. https://doi.org/10.1111/j.1439-
- 611 0485.2007.00204.x
- 612 Schurr, L., Affre, L., Flacher, F., Tatoni, T., Le Mire Pecheux, L., Geslin, B., 2019. Insights on pollen flow
- and pollination activity for the conservation of a fragmented plant species (Astragalus tragacantha,
- 614 Fabaceae). Biod. Conserv. 28, 1389–1409.
- Small, C., Nicholls, R.J., 2003. A global analysis of human settlement in coastal zones. J. Coast. Res.
- 616 19, 584–599. https://www.jstor.org/stable/4299200.

- Suc, J.-P., Popescu, S.-M., Fauquette, S., Bessedik, M., Jiménez-Moreno, G., Bachiri Taoufiq, N.,
- 518 Zheng, Z., Médail, F., Klotz, S., 2018. Reconstruction of Mediterranean flora, vegetation and climate
- for the last 23 million years based on an extensive pollen dataset. Ecol. Mediterr. 44, 53–85.
- Tilman, D., May, R.M., Lehman, C.L., Nowak, M.A., 1994. Habitat destruction and the extinction debt.
- 621 Nature 371, 65–66.
- Valsecchi, F., 1994. Sul complesso *Astragalus tragacantha* L. (Leguminosae) nel Mediterraneo.
- 623 Webbia 49, 31–41. https://doi.org/10.1080/00837792.1994.10670568.
- Youssef, S., Baumel, A., Médail, F., 2009. The demographic structure of Armeria arenaria (Pers.)
- 625 Schult. (Plumbaginaceae), a biological indicator of conservation state of the littoral flora of the
- 626 Maures (Var, France). Candollea 64, 245–256.
- 627 Youssef, S., Baumel, A., Véla, E., Juin, M., Dumas, E., Affre, L., Tatoni, T., 2011. Factors underlying the
- 628 narrow distribution of the Mediterranean annual plant Arenaria provincialis (Caryophyllaceae). Folia
- 629 Geobot. 46, 327–350.

630

632 **Figures** 633 Fig. 2: Study area in Provence that encompass all French populations of Astragalus tragacantha L., 634 1753. The black dots on the map are indicating all A. tragacantha occurrences detected by our survey 635 in 2019. Pictures: Calanques habitats and A. tragacantha cushions, Marseille, France. 636 637 Fig. 2: Proportion of the individual foliar necrosis rate for each size stage of the 4,919 Astragalus 638 tragacantha individuals in Provence (see also Table 2). 639 640 Fig. 3: Multivariate analysis of the realized niche of Astragalus tragacantha in Provence shown by 641 diagram of the Outlying Mean Index (OMI) method. Arrows correspond to environmental variables, black dots are relevés without A. tragacantha, grey circles are relevés with A. tragacantha, the 642 643 diameter being proportional to the number of individuals within the relevé. Triangles indicate plots where A. tragacantha disappeared between 2007 and 2019. 644 645 646 **Tables** 647 Table 1: Population sizes and densities of Astragalus tragacantha in Provence by sectors and sub-648 sectors based on the 1,571 squares of 100 m². 649 650 Table 2: Proportion of crossed classes of the mean individual diameter and mean individual foliar 651 necrosis rate calculated for the 4,919 individuals of Astragalus tragacantha counted in Provence. 652 653 **Table 3:** Significative positive or negative responses of *Astragalus tragacantha* population 654 parameters to ecological gradients estimated by GJAM. "All stages" indicates that all individuals were 655 considered whereas "D0-10" to "Dsup200" indicate that individuals were organized as size stages 656 according to the mean individual diameter (cm) from the smallest to the biggest individuals. Dead 657 individuals were removed. 658 659

Sector	Sub-sector	Total number of individuals	Percentage of total number of individuals	Minimum density (individual/100 m²)	Maximum density (individual/100 m²)	Mean proportion of individuals smaller than 10cm (%)	Mean density (individual/100 m²)	Number of occupied 100 m ² squares	Area of occupancy (number of squares x 100 m²)
County of Bouches-du-R	Rhône	4,349	88.41%	1	34	4.6	2.73	1,401	14.01 ha
	Total	2,252	45.78%	1	34	6.8	3.36	669	6.69 ha
	Calanque de Callelongue	104	2.11%	1	13	4.8	4.52	23	0.23 ha
	Calanque de la Mounine	28	0.57%	1	5	0	2.33	12	0.12 ha
	Calanque de Marseilleveyre	307	6.24%	1	13	4.9	2.49	123	1.23 ha
	Calanque des Queyrons	3	0.06%	3	3	33.3	3.00	1	0.01 ha
	Calanque des trous	227	4.61%	1	27	15.4	3.66	62	0.62 ha
	Cap Croisette - la Maronnaise	409	8.31%	1	14	9.3	2.73	150	1.5 ha
	Escalette	186	3.78%	1	14	0.5	3.88	48	0.48 ha
area (Marseille)	La Poulidette	15	0.3%	1	5	6.7	3.75	4	0.04 ha
	Maïre	11	0.22%	1	2	0	1.10	10	0.1 ha
	Mauvais pas	53	1.08%	i	5	Õ	1.93	27	0.27 ha
	Mont Rose	738	15%	1	34	4.6	4.92	150	1.5 ha
	Parking des Goudes	88	1.79%	1	12	11.4	2.32	38	0.38 ha
	Samena	10	0.2%	1	2	0	1.00	8	0.08 ha
	Sormiou Cap Redon	73	1.48%	1	16	16.4	3.17	23	0.23 ha
	Marseille – Pointe Carinade	3	0.06%	1	1	0	3.00	23 1	0.23 Ha 0.01 ha
	Marsellie – Fornie Carmade	<u> </u>	0.06%	I	l l	0	3.00	!	0.01 Ha
	Total	8	0.16%	1	3	0	1.50	6	0.06 ha
Calanques inland area	La Cayolle	2	0.04%	1	1	0	1.00	2	0.02 ha
(Marseille)	Sablières Anjarre	2	0.04%	1	1	0	1.00	2	0.02 ha
,	Luminy	4	0.08%	1	3	0	2.00	2	0.02 ha
	-								
La Ciotat	Bec de l'Aigle	173	3.52%	1	15	9.8	2.75	63	0.36 ha
	Total	1,054	21.43%	1	18	1	2.85	370	3.7 ha
	Fort Pomègues	133	2.7%	1	8	0	1.82	73	0.73 ha
	Port de Pomègues	124	2.52%	1	18	0	3.18	39	0.39 ha
	Sémaphore de Pomègues	797	16.2%	1	18	1.4	3.09	258	2.58 ha
	Gernaphore de l'Ornegues	757	10.270	·	10	1.4	3.03	200	2.50 114
	Total	859	17.46%	1	22	3.6	2.94	292	2.92 ha
	Calanque de Morgiret	662	13.46%	1	22	4.7	3.39	195	1.95 ha
Ratonneau (Frioul	Calangue du Berger	35	0.71%	1	9	0	3.50	10	0.1 ha
archipelago)	Hôpital Caroline	42	0.85%	1	4	0	1.83	23	0.23 ha
	Pointe Brigantin	83	1.69%	1	12	0	1.89	44	0.44 ha
	Port de Banc - Fort de Ratonne	37	0.75%	1	5	0	1.85	20	0.2 ha
County of Var		570	11.59%	1	17	0	1.78	170	1.7 ha
Six-Fours-les-plages	Cap Nègre	1	0.02%	1	1	0	1.00	1	0.01 ha
	Out Hogie		0.02 /0		ı	0	1.00		0.01 Ha
	Total	569	11.57%	1	17	0.9	2.56	169	1.69 ha
	Amphitria	431	8.76%	1	17	0.7	2.91	101	1.01 ha
Can Sialá	Bau Rouge	13	0.26%	1	5	7.7	2.60	5	0.05 ha
	Grande pointe des Jonquiers	105	2.13%	1	6	1	1.88	56	0.56 ha
	La Verne	19	0.39%	1	8	0	3.17	6	0.06 ha
	Plage de la Fosse	1	0.02%	1	1	0	1.00	1	0.01 ha
	r lage de la r obbe	· · · · · · · · · · · · · · · · · · ·							

665 Table 2

666

	Mean diameter								
Foliar necrosis rate	Inferior to 10cm	Between 10 and Between 51 and		Between 101	Superior to 200				
		50 cm	100 cm	and 200 cm	cm				
Inferior to 10%	3.8%	14.4%	11.9%	3.1%	0.5%				
Between 10 and 50%	0.5%	14%	19.7%	8.3%	1.8%				
Superior to 50%	0%	4.8%	6.1%	3.9%	1%				
Dead (i.e. 100%)	0.1%	3.1%	2.5%	0.6%	0%				
% of living plants	4.3%	33.2%	37.7%	15.3%	3.3%				

668 Table 3

669

670

Ecological	from	to						
gradient	negative pole	positive pole	All stages	D10	D50	D100	D200	Dsup200
OMI_1	high elevation,	lowland,						
	wood	close to sea	4.1	0.54	0.35	0.42	0.22	ns
OMI_2	south facing	North facing	1.8	ns	0.15	0.252	ns	ns
OMI_3	rocky places	herb	ns*	0.42	ns	0.27	0.25	0.29
OMI_4	bare soil, stones	wood	-5.4	ns	-0.18	-0.49	ns	ns

*ns= non significative value