

Ecosystem-based assessment of a widespread Mediterranean marine habitat: The Coastal Detrital Bottoms, with a special focus on epibenthic assemblages

Patrick Astruch, Ameline Orts, Thomas Schohn, Bruno Belloni, Enric Ballesteros, Daniela Bănaru, Carlo Nike Bianchi, Charles-François Boudouresque, Thomas Changeux, Pierre Chevaldonné, et al.

▶ To cite this version:

Patrick Astruch, Ameline Orts, Thomas Schohn, Bruno Belloni, Enric Ballesteros, et al.. Ecosystembased assessment of a widespread Mediterranean marine habitat: The Coastal Detrital Bottoms, with a special focus on epibenthic assemblages. Frontiers in Marine Science, 2023, 10, 10.3389/fmars.2023.1130540. hal-04187007

HAL Id: hal-04187007 https://amu.hal.science/hal-04187007

Submitted on 24 Aug 2023 $\,$

HAL is a multi-disciplinary open access archive for the deposit and dissemination of scientific research documents, whether they are published or not. The documents may come from teaching and research institutions in France or abroad, or from public or private research centers. L'archive ouverte pluridisciplinaire **HAL**, est destinée au dépôt et à la diffusion de documents scientifiques de niveau recherche, publiés ou non, émanant des établissements d'enseignement et de recherche français ou étrangers, des laboratoires publics ou privés.



Distributed under a Creative Commons Attribution 4.0 International License



Ecosystem-based assessment of a widespread Mediterranean marine habitat: the Coastal Detrital Bottoms, with a special focus on epibenthic assemblages

- 1 Patrick Astruch¹*, Ameline Orts¹, Thomas Schohn¹, Bruno Belloni¹, Enrique Ballesteros²,
- 2 Daniela Bănaru³, Carlo Nike Bianchi^{4, 5}, Charles-François Boudouresque³, Pierre
- 3 Chevaldonné⁶, Jean-Georges Harmelin¹, Noëmie Michez^{7, 8}, Briac Monnier⁹, Carla Morri^{4, 5},
- 4 Thierry Thibaut³, Marc Verlaque³, Boris Daniel^{†8}
- ⁵ ¹GIS Posidonie, Aix-Marseille Université, Mediterranean Institute of Oceanography (MIO),
- 6 Marseille, France
- 7 ²CEAB-CSIC, 17300 Blanes, Girona, Spain
- 8 ³Aix-Marseille Université, Université de Toulon, CNRS, IRD, Mediterranean Institute of
- 9 Oceanography (MIO), Marseille, France
- ⁴Seascape Ecology Laboratory, DiSTAV (Department of Earth, Environment and Life Sciences),
 University of Genoa, Genova, Italy
- 11 Oniversity of Genou, Genova, Italy
- ⁵EMI, Department of Integrative Marine Ecology, Stazione Zoologica Anton Dohrn–National,
- 13 Institute of Marine Biology, Ecology and Biotechnology, Genoa Marine Centre, Genoa, Italy
- ⁶IMBE, CNRS, IRD, Aix-Marseille University, Avignon University, Station Marine d'Endoume,
 Marseille, France
- ⁷Parc naturel Marin du Golfe du Lion, Argelès-sur-mer, France
- 17 ⁸Office Français de la Biodiversité, Brest, France
- ⁹ Université de Corse Pasquale Paoli, CNRS UMR 6134 SPE, Campus Grimaldi, Corte, France
- 19 * Correspondence: Patrick Astruch
- 20 <u>patrick.astruch@univ-amu.fr</u>
- Key words: Coastal Detrital Bottoms, Ecosystem-based approach, Quality assessment, Marine
 Habitat, Rhodolith beds, Epibenthic assemblages, Mediterranean Sea
- 23 Written in British English
- 24 6 tables
- 25 9 Figures
- 26 1 Supplementary Table
- 27 1 Supplementary Figure

28 Abstract

29 Coastal detrital bottoms (CDB) are one of the most extensive habitats of the continental shelf 30 worldwide, in the upper levels of the circalittoral zone. Hosting a diverse community structured by 31 sediment grain size, trophic interactions and rhodoliths, bryozoans and other calcified organisms, CDB 32 play important ecological functions. In the Mediterranean Sea, CDB are constituted by recent elements 33 partly provided by adjacent infralittoral (e.g., rocky reefs and Posidonia oceanica meadows) and 34 circalittoral (e.g., coralligenous reefs) ecosystems. Since the 2010s, the offshore extension of many 35 Marine Protected Areas (MPAs) has substantially incorporated vast areas of CDB, and at the same time raised the issue of their management. Until recently, studies focused on CDB have mainly dealt with 36 37 infauna, taxonomy and rhodolith beds, while very few have considered global functional aspects. 38 European Directives such as the Habitats Directive (HD), the Water Framework Directive (WFD) and 39 the Marine Strategy Framework Directive (MSFD) aim at maintaining or improving the ecological 40 status (ES) or conservation status of water bodies and habitats. The MSFD has embraced the concept 41 of an ecosystem-based approach to consider the functioning of marine habitats and their related 42 ecosystem services provided as new indices for managers. The purpose of this paper is to propose an 43 ecosystem-based quality index (EBQI) tested on CDB from the north-western Mediterranean Sea, 44 focusing mainly on epibenthic assemblages. The first step has been to define a conceptual model of the 45 CDB functioning, including the main trophic compartments and their relative weight, then to identify appropriate assessment methods and potential descriptors. Twenty-nine sites were sampled along the 46 47 coast of Provence and French Riviera (South France) with SCUBA diving and a purposely designed 48 device, the 'Biocube'. Study sites were chosen in order to encompass a wide range of hydrological 49 conditions and human pressures. We observed very different ES driven by local natural features and 50 human activities. Very well-preserved sites were found in Provence in areas without trawling and 51 terrigenous inputs, while impacted and low-ES sites were located in the vicinity of urbanized areas. 52 The cover of Corallinales, Peysonneliales and Sporolithales qualifies the seascape and might be an 53 indicator of the good ecological status of CDB and reduced human pressure. However, the absence of 54 rhodolith association may also be induced by natural phenomena. The EBQI designed for CDB proved 55 representative and useful for a functional assessment based on epibenthic assemblages. Robustness of 56 status and weighting of the compartments were tested. However, some descriptors have shown their 57 limitations and should be further explored for a proper assessment, bearing in mind that effective 58 indices should be quick and easy to apply. We highlight here the issue of establishing an index 59 corresponding to a societal demand (e.g., European directives, Barcelona convention) to lead to a broad and large-scale assessment based mainly on the seascape and epibenthic assemblages, for practical and 60 61 operational reasons. We stress the need to extend this index over a wider geographical scale, 62 particularly to the southern and eastern Mediterranean Sea sectors, which are highly affected by the 63 spread of non-indigenous species. The applicability of this index to extra-Mediterranean locations 64 should also be considered.

65 1 Introduction

66 Coastal detrital bottoms (CDB), sometimes also called coastal (bio-)detritic bottoms in the literature, 67 are soft bottoms composed of mineral and biogenic particles, characterized by a distinct structural 68 complexity hosting soft sediment infauna together with epifauna and epiflora settled or not on coarser 69 granules (Rees, 1999). Often regarded in the past as an inconvenient mixture escaping the classical 69 dichotomy between rock and sediment biotopes (Jones, 1950), they are today considered as a 71 distinctive biotope in the circalittoral zone of the continental shelf worldwide (Pérès, 1982; Konar et 72 al., 2006; Amado-Filho and Pereira Filho, 2012; La Rivière et al., 2021).

73 In the Mediterranean Sea, CDB are one of the most widespread ecosystems between 30 and 100 m 74 depth, corresponding to the upper part of the circalittoral zone (Pérès and Picard, 1964; Pérès, 1967), 75 and house a high alpha species diversity (Stamouli et al., 2022). Besides a mineral component (typically 76 coarse sand with a variable proportion of finer particles), these bottoms contain significant quantities 77 of recent organogenic and bioclastic sediments (remains from hard bottoms, shell debris, bryozoans or 78 calcified macro-algae), either autogenous or imported from adjacent ecosystems (e.g., coralligenous 79 reefs, photophilic rocky reefs, seagrass meadows). Structure and composition of CDB can therefore 80 differ depending on adjacent ecosystems and hydrodynamic conditions (Pérès and Picard, 1964; Joher 81 et al., 2015; Agnesi et al., 2020). The pelitic proportion (sediment grain $< 63 \mu m$) of the sediment is 82 usually very low, but muddy CDB can be found (Bellan-Santini et al., 1994). Located at the same depth 83 range than CDB, Muddy Detrital Bottoms (MDB) are characterized by an important sedimentation rate 84 influenced by the terrigenous input from coastal rivers. MDB can be constituted by a compact mud 85 including bioclastic shells, muddy sand, or sandy mud (Pérès and Picard, 1964; Picard, 1965; Bellan-Santini et al., 1994; Michez et al., 2014; La Rivière et al., 2021). Deep Detrital Bottoms (DDB), 86 87 generally between 80 and 250 m depth, correspond to fossilized detrital sediments from terrigenous 88 (fluviatile) and bioclastic inputs corresponding to ancient environmental conditions and a lower sea 89 level (Pérès and Picard, 1964; Bellan-Santini et al., 1994), covering the deepest part of the continental 90 shelf. The sediment is a mix of pebbles, sand and mud but with a mud proportion significantly higher 91 than in the CDB. Coarser sediment is made of calcareous remains from thanatocenoses of the 92 Pleistocene ice ages (Laborel et al., 1961; Pérès and Picard, 1964; Bourcier and Zibrowius, 1973; 93 Michez et al., 2011, 2014). Distinguishing the boundary between CDB and muddy or deep detrital

94 ecosystems is sometime challenging.

95 Pérès and Picard (1964) based their description of CDB on the infauna, which contain the most 96 characteristic species; however, the same authors and others (Costa, 1960; Joher et al., 2015; La Rivière 97 et al., 2021) identified a number of CDB facies on the basis of less characteristic epibenthic species, 98 especially macroalgae, either erect or encrusting. The former include perennial and seasonal species, 99 such as Cystoseira spp., Ericaria spp., Gongolaria spp., Osmundaria volubilis, etc.; the latter are 100 represented by the Corallinales Lithophyllum racemus, Lithothamnion corallioides, L. crispatum, L. 101 minervae, L. valens, Neogoniolithon hauckii, Spongites fruticulosa, the Peyssonneliales Peyssonnelia 102 crispata, P. heteromorpha, P. rosa-marina, P. rubra, P. squamaria, and the Sporolithales Sporolithon 103 mediterranea, among others (Huvé, 1954; Jacquotte, 1962; Boudouresque and Denizot, 1973; 104 Ballesteros, 1994). Free-living calcified macroalgae forming nodules of various morphology, called 105 "rhodoliths" (or more specifically "maerl" in the case of branched growth forms), raised a great interest 106 among benthic ecologists (Sciberras et al., 2009; Basso et al., 2017; Deidun et al., 2022). Their 107 conservation value is recognized under EU rules and international conventions (Barbera et al. 2003; 108 Salomidi et al., 2012). Marion (1883), Meinesz et al. (1983) and Holon and Harmelin (2014) described 109 a CDB facies with large calcified bryozoans, such as Pentapora fascialis, Smittina cervicornis, Turbicellepora avicularis, Hornera spp., etc. But the highest diversity of bryozoans on CDB is 110 111 represented by numerous ans small species (Harmelin, 2017); by analogy with calcareous rhodophytes, 112 bryozoan free are called bryoliths (James et al., 2006; Lombardi et al., 2014). This bryozoan facies is 113 classified as a priority habitat according to the Barcelona Convention (Bianchi, 2009a). Recently, 114 coralliths formed by the scleractinian coral Cladocora caespitosa, also considered of conservation 115 interest (Morri et al., 2000; Bianchi, 2009b), have been described from coarse sandy bottoms in the Balearic Islands (Kersting et al., 2017a, 2017b). Several octocoral species, such as Eunicella singularis, 116 E. verrucosa, Leptogorgia sarmentosa, Alcyonium palmatum, Pennatula rubra, Pteroeides griseum 117 118 and others, may also form epibenthic facies on detrital seabeds (Morri et al., 1991). Fauna and flora 119 associated to all these epibenthic facies are sometimes very similar to coralligenous assemblages 120 (Ballesteros, 2006; Pergent et al., 2015). The EUNIS typology defines Coralligenous platforms These

121 are coralligenous horizontal formations developing within sedimentary beds subject to currents, at up

- to at least 100 metres depth in clear waters. These formations are not usually built on rock substrata
- 123 but result from the active development of constructor organisms (e.g. calcified algae, hard-skeleton
- 124 invertebrates) from scattered elements on loose beds, shells, stones, and graves (Pérès and Picard,
- 125 1965).

126 Important ecological functions and ecosystem services, up to now poorly-evaluated, are provided by 127 CDB (Ballesteros, 1994; Barbera et al., 2003): (i) primary production (Basso, 2012; Basso et al., 2012), 128 (ii) key habitat and trophic resources for invertebrates and fish, (iii) breeding, spawning and nursery 129 grounds for fish and crustaceans including species of fishery interest, sometimes close to the deep limit 130 of Posidonia oceanica meadow (e.g., Mullidae, Sparidae, Scorpaenidae, Palinurus elephas) (Harmelin 131 and Harmelin-Vivien, 1976; Verlaque, 1990; Kamenos et al., 2004; Soykan et al., 2010), (iv) fishing ground for trawlers and artisanal fishers (Stamouli et al., 2022), (v) long term carbon sink (Basso, 2012; 132 133 Basso et al., 2012; Savini et al., 2012; Burrows et al., 2014; Watanabe et al., 2020), (vi) recycling of 134 necromass (e. g. rhizomes and dead Posidonia oceanica leaves and drift macroalgae) (Boudouresque 135 et al., 2016). In addition, CDB host numerous protected species and other species of conservation 136 interest (Astruch et al., 2012, 2019; Joher et al., 2015): the fan shell Pinna nobilis (annexe II Berne 137 convention and UICN Red list: critically endangered), the red coralline alga Lithothamnion 138 corallioides (Annexe 5 of the HD: species of interest with a regulation of its exploitation), and several 139 Fucales (Annexe 2 of the Barcelona convention), among others. Management goals on maerl beds are 140 different in the Mediterranean compared to the rest of the world, where extraction activities are carried 141 out (Foster et al., 1997, 2013; Steller et al., 2003; Amado-Filho et al., 2017; Harvey et al., 2017).

142 Nowadays, like most coastal biocenoses, CDB are facing human activities and climate change. They

143 are threatened by numerous pressures (Dutertre et al., 2015; Demestre et al., 2017) such as trawling 144 (Bordehore et al., 2000, 2003; Fragkopoulou et al., 2021), artisanal or recreational fishing (Rendina et 145 al., 2020), dredging (De Grave and Whitaker, 1999; Bermejo et al., 2018; Bernard et al., 2019), terrigenous input, dumping of sediment and waste, fish farming (Sanz-Lázaro et al., 2011; Aguado-146 147 Giménez and Ruiz-Fernández, 2012), consequences of coastal development, sea water warming, 148 spread of non-indigenous species (Klein and Verlaque, 2009; Katsanevakis et al., 2014; Martin and 149 Hall-Spencer, 2017; Hall-Spencer and Harvey, 2019) and potentially acidification (Noisette et al., 150 2013).

Until recently, studies about CDB in the Mediterranean Sea were mainly focused on description of infauna (e.g., Pérès and Picard, 1964; Picard, 1965; Somaschini et al., 1998), rhodolith beds and associated communities (e.g., Ballesteros, 1994; Basso et al., 2017), and taxonomy (e.g., Boudouresque and Denizot, 1973; Souto et al., 2010), without any overview at ecosystem scale (e.g., Gautier and Picard, 1957; Jacquotte, 1962; Boudouresque and Denizot, 1973; Augier and Boudouresque, 1975, 1978; Laborel et al., 1976; Harmelin, 1978; Bourcier, 1982, 1985, 1988; Fornos et al., 1988; Joher et al., 2012, 2015).

Despite the high ecological and heritage value of CDB and the many threats pending on it, this ecosystem was not considered as a habitat of European interest (Bensettiti et al., 2004) by the Habitats Directive of the European Union (Natura 2000, 92/43/CEE) while some facies of CDB are described in EUNIS typology (Gayet et al., 2018) and considered in Barcelona convention. Recently, the Habitats Directive has evolved, considering rhodolith beds as a reef habitat (1170) if it host communities characteristic of hard substrates (De Bettignies et al., 2021). In France, the extension of surface areas

164 of Marine Protected Area (MPA) (national parks, Natura 2000 sites, etc.), since the 2010s, incorporated

- 165 large expanses of seabed occupied by CDB. According to these new management issues, it has become
- 166 a challenge to better consider this widespread ecosystem.
- Even with the improving accuracy of technologies (e.g., side scan sonar, multibeam, remotely operated 167 168 vehicles, autonomous underwater vehicles, etc.) (Bianchi et al., 2004; Astruch et al., 2012; Valette-169 Sansevin et al., 2019) and prediction models (Martin et al., 2014; Vassallo et al., 2018), mapping of 170 CDB is still challenging. The evaluation of coastal water body masses, marine habitats or ecosystems 171 involves numerous indices with different purposes (Bianchi et al., 2022). None of these indices is able 172 to solve all issues: specific descriptors may assess the ecological status linked with water quality (WFD; e.g., Ballesteros et al., 2007; Gobert et al., 2009; Lopez y Royo et al., 2010; Blanfuné et al., 173 174 2017; Piazzi et al., 2021), ecosystem functioning (descriptor 1 of the MSFD; e.g., Personnic et al., 175 2014; Giakoumi et al., 2015; Montefalcone et al., 2015a), seafloor integrity (descriptor 6 of the MSFD; 176 e.g., Montefalcone et al., 2007; Gatti et al., 2015; Enrichetti et al., 2019; Piazzi et al., 2019), the 177 conservation status of natural habitats (HD; e.g., Maciejewski et al., 2016; Sartoretto et al., 2017), 178 natural and anthropogenic stressors (Holon et al., 2015; La Rivière et al., 2017; Ruitton et al., 2020).
- 179 Obviously, the future of coastal zone management is not linked with a unique integrative index (Bond, 180 2001), but a consistent combination of the more relevant ones (Pikaver et al., 2004; Paoli et al., 2016; 181 Borja et al., 2021; Oprandi et al., 2021). Indicators are currently used to support managers and 182 stakeholders' guidelines. In that context, the ecosystem-based approach is to be considered (Laffoley 183 et al., 2004; Boudouresque et al., 2020a), aiming at a better understanding of ecosystem functioning 184 for a more suitable management. Ecosystem-Based Quality Indices (EBQIs) have been already defined 185 for a number of coastal marine ecosystems, namely Posidonia oceanica meadows (Personnic et al., 186 2014), coralligenous reefs (Ruitton et al., 2014), undersea caves (Rastorgueff et al., 2015) and rocky 187 reefs (Thibaut et al., 2017). The aim of the present work is to develop and apply an original EBQI 188 expressly designed for CDB (Astruch et al., 2022a). Although CDB is traditionally identified mostly 189 by the study of the infaunal component, which requires sampling with grabs or dredges operated from 190 large vessels, the approach presented here will focus on the epibenthic component, which can be 191 studied with a light-duty approach, i. e. photo, video and/or visual techniques - to be privileged in a 192 conservation context (Bianchi et al., 2022). The adequacy of this novel index was tested along the 193 coasts of Provence and French Riviera (France, Mediterranean Sea) (Fig. 2).

194 **2** Material and Methods

195 2.1 Conceptual model of Coastal Detrital Bottom functioning

A workshop gathering 15 experts in benthic ecology (mainly authors of the present work) was held (i) to propose and validate a conceptual model of the CDB functioning, (ii) to define the weight of each functional compartment (=box) corresponding to its importance in the ecosystem, and (iii) to elaborate a sampling protocol with suitable and operational descriptors to assess the different compartments. A DELPHI approach was carried out (Rowe and Wright, 1999). The conceptual model thus defined schematizes the functioning of CDB (Fig. 1). The compartments of the conceptual model are described in the following pages.

203 2.2 Sampling strategy

Twenty-nine sampling sites were investigated (Table 1). Site selection considered different level of pressures linked with human activities, from pristine-like to urbanized sites. The study area presents a gradient in hydrological conditions, involving the Rhône River at the West, the oligotrophic waters of acetern Provence and the run offs in the urbanized Eranch Piviers

207 eastern Provence and the run-offs in the urbanized French Riviera.

- 208 Two depth ranges were sampled at each site: the upper zone (between 28 and 43 m, according to the
- 209 lower limit of the *Posidonia oceanica* meadow), and the deep zone (between 48 and 79 m depth).
- 210 Upper sites were selected far enough away from *P. oceanica* meadows to avoid the transitional zone
- and ensure a correct assessment of CDB compartments.
- 212 Sampling was carried out by scuba diving, photoquadrats and seascape video. At the upper zone, observations were carried out by scuba divers for inventory of in situ recognizable taxa and assessment 213 214 of their abundance. Each dive corresponds to the observation of 2 divers during ~12 minutes. Considering the movements of the divers at an average speed of $10 \text{ m} \cdot \text{min}^{-1}$ (including stops) observing 215 the bottom on a 2 m wide strip, each dive corresponds to an investigated surface area of ~500 m². Three 216 217 cores of sediment were sampled per site to assess organic matter and sediment grain size. At both upper 218 and deep zone, an original device, the 'Biocube' (Fig. 3), was implemented to sample: (i) photoquadrats 219 of an 80 cm \times 80 cm sized frame using a compact camera with a 15 s time lapse. On-board video 220 monitoring using a GoPro® Hero 3 allowed controlling the position of the quadrat during sampling. 221 Each quadrat was randomly positioned according to the drift of the operating boat. (ii) Seascape videos 222 were taken during the photoquadrat sampling. The diversity of sampling methods aims at bringing 223 complementary observations at the scale of each sampling site for a standardized assessment.

224 2.3 Compartments assessed

225 2.3.1 Box 1: Rhodoliths: Free living Corallinales, Peyssonneliales, and Sporolithales

226 This compartment is involved in the structuring of the ecosystem by increasing sediment grain size and 227 providing a support for other compartments (see boxes 2, 3, 10 in Fig. 1). Among Corallinales, several 228 species can be found such as Lithothamnion corallioides. Peyssonneliales can be calcareous or not, 229 several species occur in CDB, such as *Peyssonnelia rosa-marina* (Boudouresque and Denizot, 1973) 230 or *P. squamaria*. The Sporolithale Sporolithon mediterraneum is a frequent rhodolith species of CDB. 231 For some species, in situ identification is challenging or impossible and collection is needed. The cover 232 is naturally decreasing according to depth and the corresponding reduction of light availability. In 233 oligotrophic and clear waters, rhodolith beds can found up to 80 m depth (Ballesteros, 1994). Aguilar 234 et al. (2009) described rhodolith beds at 140-150 m depth around the Balearic Islands. Rhodoliths play 235 an important role in the deep benthic fixing and sequestration of organic and inorganic carbon (Basso, 236 2012; Basso et al., 2016). The cover (mean percentage) of living rhodoliths appears to be the easiest descriptor to assess the structure of CDB, which conditions its functioning both at the upper and the 237 238 deep zones (Bosellini and Ginsburg, 1971; Basso et al., 2016).

239 2.3.2 Box 2: Perennial non-calcified macroalgae

240 The abundance of perennial non-calcified macroalgae can be linked to good ecological conditions and 241 the absence of significant pressures (mechanical erosion, terrigenous inputs, decrease of light). Fucales 242 (Sargassum spp., Ericaria spp., Gongolaria spp., Cystoseira spp.), Laminariales (Laminaria 243 rodriguezii), Osmundaria volubilis and Carpomitra costata are among the most representative taxa 244 (Gautier and Picard, 1957; Joher et al., 2012; Thibaut et al., 2016; Aouissi et al., 2018; Bermejo et al., 245 2018; Bruno de Sousa et al., 2019; Jódar-Pérez et al., 2020; Reynes et al., 2021). These long-living 246 species provide a stand for seasonal macroalgae (boxes 3 and 4) and sessile fauna (box 10), a habitat 247 (boxes 9 and 12) and a trophic resource (box 5). They contribute significantly to the primary production 248 of the ecosystem. Codium bursa, C. vermilara, and Sphaerococcus coronopifolius, perennial species 249 observed during the present work, were not considered. Indeed, the abundance of these species known 250 as tolerant can be linked to a stressor (Vidondo and Duarte, 1995; Ruitton et al., 2017). In addition, C.

- 251 *fragile* is a non-indigenous species (Provan et al., 2005). The mean percentage cover at the upper zone
- is a suitable descriptor to assess this compartment.

253 2.3.3 Box 3: Seasonal erected macroalgae

254 Macroalgae species from this compartment, characterized by fast growth rate and seasonal cycle, thrive mainly from spring for a maximum development during summer. Seasonal macroalgae also contribute 255 256 significantly to primary production. The most frequent and abundant taxa are the Phaeophyceae 257 Arthrocladia villosa and Sporochnus pedunculatus, widespread in the circalittoral both in 258 Coralligenous reefs and CDB. Some species usually observed in the infralittoral can be found such as 259 Acetabularia acetabulum or Padina pavonica. Umbraulva dangeardii is a Ulvophycea that can be observed often associated with rhodolith beds. Chrysymenia ventricosa and Sebdenia spp. are among 260 261 the main characteristic Florideophyceae. Identification at species level is impossible based on in situ observation and video and photographs analysis. The mean cover (percentage) of seasonal macroalgae 262 263 appears to be a suitable descriptor. Non-indigenous and invasive species with a seasonal dynamic can 264 thrive in the CDB: Caulerpa cylindracea (Klein and Verlague, 2008), C. taxifolia (Meinesz et al., 2001; Montefalcone et al., 2015b), mucilage (several species including NIS: Acinetospora crinita, 265 266 Chrysonephos lewisii, Nematochrysopsis marina, Zosterocarpus oedogonium) (Giuliani et al., 2005; 267 Schiaparelli et al., 2007; Bianchi et al., 2019a). The latter taxa have been considered as stressors and therefore not taken into account in the assessment of compartment 3. 268

269 **2.3.4 Box 4: Seasonal turf**

270 Seasonal turf is defined as an algal community with a small height (a few centimetres at most). 271 Worldwide, turf is more and more observed replacing more structuring communities, influenced by 272 stressors (Littler and Littler, 1980; Connell et al., 2014). Seasonal turfs include numerous species but 273 very few can be identified in situ like the Ulvophyceae Pseudochlorodesmis furcellata and Valonia 274 macrophysa. Womersleyella setacea and Acrothamnion preissii, two alien species (Boudouresque and 275 Verlaque, 2002), can be present and are considered as stressors. These two species are often invasive 276 in coralligenous reefs, Posidonia oceanica meadows, and infralittoral photophilic reefs (Piazzi and 277 Cinelli, 2000; Piazzi et al., 2007; Bianchi et al., 2019b), and were found in CDB of Port-Cros National Park (Provence, France; Astruch et al., 2019). The distinction by visual assessment between seasonal 278 279 turf and seasonal erected macroalgae is difficult. Considering that the two compartments evolve with 280 the same dynamics, it is relevant to consider their cumulative cover as the descriptor of their status at 281 both upper and deep zones. The 'compartments 3 and 4' are therefore named hereafter 'compartment 282 3-4'.

283 **2.3.5 Box 5: Herbivores**

284 The important diversity of the macroalgal communities on CDB (boxes 1, 2, 3, 4) influences the 285 abundance and the diversity of herbivores. In the present work, the following taxa were considered as 286 herbivores: echinids (Centrostephanus longispinus, Echinus melo, Sphaerechinus granularis, 287 Stylocidaris affinis), and the gastropods Cerithium sp. and Aplysia spp. While S. granularis is strictly 288 an herbivore (Weinberg, 1996; Wirtz and Debelius, 2003), S. affinis, C. longispinus and E. melo are 289 omnivores. The latter two are not characteristic of CDB, even if they can be found in the vicinity of 290 coralligenous beds. According to food availability and habitat (Wilkie et al., 1996), they are able to 291 shift into an herbivorous-dominant behaviour (De Ridder and Lawrence, 1982; Francour, 1989, 1991; 292 Bergbauer and Humberg, 2000). S. granularis and S. affinis are known to be seasonally observed 293 gathering on detrital bottoms (Harmelin and Duval, 1983). Vertebrate herbivores are mainly 294 represented seasonally by the fish Sarpa salpa during its breeding period (late summer) (Verlaque, 295 1990). Considering the short duration of the phenomenon, this species is not taken into account in this

- 296 compartment. The alpha taxonomic richness (number of taxa per site) is a relevant descriptor to assess
- the herbivores compartment.

298 2.3.6 Box 6: Particulate Organic Matter of the sediment (POM)

299 Particulate organic matter (POM) of the sediment observed in abundance can be linked to natural eutrophic conditions or to a stressor (Sciberras et al., 2009). Based on our sampling strategy, the 300 301 assessment of this compartment is feasible by considering the cover of muddy sediment on the bottom 302 observed on the photoquadrats. This descriptor is already applied to assess the POM sedimented on 303 coralligenous reefs (Ruitton et al., 2017). However, its assessment on CDB proved difficult. We 304 therefore propose the percentage of pelitic fraction (<63 µm) as a proxy of the POM of the sediment. 305 Organic matter accumulation is determined by environmental dynamics (currents, fine particles 306 transfer to deep areas) (Orekhova and Ovsyany, 2020). An important percentage can also correspond 307 to Muddy Detrital Bottoms (MDB).

308 2.3.7 Box 7: Infauna

Infauna constitutes a key compartment, influenced by sediment grain size and organic matter content
 (Pérès and Picard, 1964; Cocito et al., 1990). We distinguished three trophic groups within the infauna:

311 CDB, particularly in the upper circalittoral zone, are characterized by a relatively coarse grain size,

decreasing with depth. It directly influences the trophic network in the sediment. Consequently, coarse

313 sediment hosts a lower content in organic matter and a lower abundance of the infauna (Blanchard et

al., 2009). According to Bellan et al. (1980), high organic matter content can be a stressor for infauna,

315 traducing a blocking of the recycling of organic matter by polluted water inputs. The organic matter 316 content is often used as a descriptor of the trophic status of infauna (Cocito et al., 1990; Dell'Anno et

al., 2002). However, natural abundance of organic matter can be linked to the vicinity of seagrass

318 meadows, (i) providing dead leaves that partly remain in the sediment, or (ii) with dead matter a few

cm under the sediment surface (Boudouresque et al., 2019). In the present work, we evaluate the whole

320 infauna compartment from the organic matter content in the sediment (percentage).

321 **2.3.8 Box 8: Organic microdetritus**

Posidonia oceanica seagrass meadows produce and export a huge number of dead leaves to adjacent
 ecosystems, including CDB (Boudouresque et al., 2016). Infralittoral photophilous reefs and
 coralligenous reefs also export macroalgae, which accumulate or move over circalittoral soft bottoms.
 Organic macrodetritus composition and biomass vary according to source ecosystems: dead leaves of
 P. oceanica, macroalgae or terrestrial plant remains. Before reaching greater depth, off the continental

327 shelf, organic macrodetritus is used as a trophic resource by the detritivores of the CDB.

328 **2.3.9 Box 9: Detritivores**

329 Detritivores play an important role, degrading litter and organic debris on the sediment. This 330 compartment is composed of Echinodermata (Holothuroidea, Echinoidea and Asteroidea), Crustacea 331 and Gastropoda. The abundance of some taxa can be favoured by eutrophic (i.e., HOM: High Organic 332 Matter) or oligotrophic (LOM: Low Organic Matter) conditions. Two categories are distinguished: (9a) 333 HOM Detritivores: including Holothuria spp., Bonellia viridis and Paguridea; (9b) LOM 334 Detritivores: represented by Spatangus purpureus, Echinaster sepositus, Gastropoda and Crustacea 335 (Mysidacea, Malacostraca). While a high abundance of HOM detritivores can be linked with a CDB 336 potentially degraded (eutrophication), the abundance of LOM detritivores, more sensitive to

- 337 eutrophication, indicates a good status of this compartment. Mean density (individuals per m² observed
- in the photoquadrats at both depth) is a relevant descriptor to assess detritivores 9a and 9b.

339 2.3.10 Box 10: Filter and Suspension feeders

Benthic filter and suspension feeders on CDB belong to various taxonomic groups: Annelida, Ascidiacea, Bryozoa, Cnidaria, Porifera) (Harmelin, 1978; Souto et al., 2010). On coralligenous reefs, the abundance of *Cliona viridis* is considered as a consequence of stressors (bioerosion in a eutrophic configuration) (Cerrano et al., 2001), the presence of *C. viridis* with a relatively low density on CDB, as observed in our case study, cannot be considered as an indicator of stress. Mean density of individuals or colonies per m² (observed in the photoquadrats at both depths) seems to be the most suitable descriptor for filter and suspension feeder assessment, unlike taxonomic richness, due to the

347 problems for *in situ* identification or from videos or photographs.

348 2.3.11 Box 11: Planktivorous teleosts

349 This compartment includes planktivorous pelagic or demersal fish, with life traits significantly linked 350 with the substrate. Strictly pelagic planktivorous teleosts with no interaction with the bottom (e.g., 351 Clupeidae, Engraulidae) were not considered. The main species observed were Spicara maena, S. smaris, Boops boops, Chromis chromis and Anthias anthias. The two latter indicate clearly the vicinity 352 353 of hard substrates. CDB play an important role for these species: a spawning ground for Spicara spp. 354 (Harmelin and Harmelin-Vivien, 1976) and an essential habitat for Boops juveniles. 355 Planktivorous species are also essential in the trophic network providing a food supply for high level 356 predators (Bănaru et al., 2013; Cresson et al., 2020). The alpha specific richness (number of species 357 per site, considering all methods) was measured to assess the planktivorous teleosts' compartment.

358 **2.3.12 Box 12: Carnivores**

359 This box encompasses all carnivorous species, predators of crustaceans, annelids, fish, sponges and 360 other benthic invertebrates. This box is divided in two: Invertebrate carnivores (12a) and Vertebrate 361 carnivores (12b). (12a) Invertebrate carnivores: it includes mainly motile species: crustaceans, echinids (Asteroidea, Ophiuroidea), Gastropoda, Nudibranchia, Cnidaria, etc. The alpha taxonomic 362 363 richness of invertebrates carnivorous (per site considering all methods) is a suitable descriptor for this 364 compartment. (12b) Vertebrate carnivores: it gathers teleost fish species (e.g., Pleuronectidae, Trachinidae, Sparidae, Gobiidae, Blenniidae, Mullidae, Labridae, Triglidae) and chondrichthyans (e.g., 365 366 Scyliorhinus spp., Rajidae). Carnivorous fish find an important trophic resource at the surface or inside 367 the sediment of CDB. Some use CDB as a nursery habitat (e.g., Serranus hepatus, Blennius ocellaris) 368 or a breeding habitat (e.g., Symphodus cinereus, Solea spp.). The assessment of abundance or diversity 369 of fish assemblages normally applied in other marine habitats, such as reefs or seagrass meadows 370 (Harmelin-Vivien et al., 1985), proved of little applicability in CDB. The most suitable descriptor to 371 assess the compartment 12b is the alpha taxonomic richness (number of species observed per site 372 considering all methods).

373 2.4 Compartments not assessed

374 In the frame of an ecosystem-based approach, it is necessary to considerer all the main functional 375 compartments even if some are not assessed.

376 2.4.1 Phyto- and Zooplankton

Together with POM, phytoplankton and zooplankton are the basis of planktivores diet (Khoury, 1987; Cresson et al., 2014; Chen et al., 2022). This compartment can vary very quickly, and its proper assessment would require too much time and resources according to its weight in the ecosystem functioning (Table 1). In the framework of an index assessment, the more suitable is to assess it indirectly through its consumers, as done for other ecosystems (see Personnic et al., 2014; Thibaut et al., 2017).

383 2.4.2 Pelagic Dissolved and Particulate Organic Matter (DOM and POM)

Dissolved organic matter (DOM) and particulate organic matter (POM), provided by phytoplankton exudation, grazing by zooplankton and terrestrial inputs, play a key-role in the marine microbial trophic network (Mostajir et al., 2012) and in some coastal food webs (Darnaude, 2005; Bănaru et al., 2007). As far as the CDB ecosystem is concerned, this compartment is considered as indirectly assessed by the filter feeders and suspension feeders' compartment (Box 10) and therefore was not assessed directly.

390 2.4.3 Microbial loop

The microbial loop is driven by the DOM and the POM (Velimirov et al., 1984). DOM is an important substrate for bacterial production. The microbial loop is defined as a community gathering heterotrophic micro-organisms, namely Archaea, bacteria, flagellated eukaryotes and ciliates (Azam et al., 1983; Boudouresque, 2015). This compartment is not directly assessed in the present work but it is strictly linked with POM and DOM, plankton communities, filter and suspension feeders (Box 10), planktivores (Box 11) and carnivores (Box 12).

397 **2.4.4 Piscivores**

398 Piscivorous teleosts strictly linked with CDB are very few. High level predators that can be found are

399 mostly casual visitors from adjacent ecosystems (see below). *Lophius* sp. and *Scorpaena scrofa*, two

400 nocturnal and benthic predators, occupy more frequently CDB. At the scale of a given sampling site,

401 the occurrence of piscivores is very low.

402 **2.4.5 Visiting (high-level) predators**

Numerous high-level predators can visit occasionally CDB, such as *Dentex dentex*, *Pagrus pagrus*,
 Zeus faber, and feed from planktivorous or mesocarnivorous fish species. Because of a very low and
 occasional occurrence, this compartment was not taken into account.

406 **2.4.6 Transiting living organisms**

407 Many organisms transit through the CBD mainly from the infralittoral and circalittoral ecosystems to 408 the bathyal and abyssal bottoms. Consequently, numerous species from coralligenous reefs, 409 infralittoral reefs and *Posidonia oceanica* meadows can be found in CDB. The assessment of this 410 transiting fauna was indirect through the main assessed compartments of CDB (Boxes 1, 2, 3-4, 5, 9, 411 10, 12).

412 **2.4.7 Carbon sink**

413 Rhodolith beds act as major carbon sinks through their high storage capacity of both organic (Corg) and 414 inorganic carbon (Cinorg). The effectiveness of this role is strictly associated with the vitality of calcareous organisms living with these ecosystems (Martin et al., 2007; Basso, 2012; Burrows et al., 415 2014; Watanabe et al., 2020). While the C_{inorg} sequestration results mainly from the significant calcium 416 417 carbonate contents of rhodoliths skeleton (Van Der Heijden and Kamenos, 2015), the capture and the 418 trapping of Corg within rhodolith beds come from autochthonous and allochthonous sources (Mao et 419 al., 2020). The Corg production is mainly completed through the photosynthesis of rhodolith organisms 420 (B1) and the occurrence of facies of calcareous invertebrates (e.g., Bryozoa, Echinidae, Gastropoda, 421 Annelida, Bivalvia). Though the C_{org} fixation is well known for rhodolith beds (Watanabe et al., 2020), its long-term sequestration in the sediments is still to be specified. For P. oceanica meadows, the 422 423 fixation and Corg sequestration capacity proved to be highly related with water depth and its state of conservation. Thus, healthy and shallow meadows are considered as carbon sinks whereas deeper and 424 425 altered ones may act as carbon sources (Monnier, 2020; Monnier et al., 2021, 2022; Pergent-Martini et 426 al., 2021).

427 **2.5 Descriptors selection**

428 Fifteen descriptors were selected to assess the 12 boxes of CDB (Table 2). Boxes 3 and 4 were

429 considered together as seasonal macroalgae, so that 11 boxes were actually considered. The weight of

430 each box (W), defined at first during the workshop, was successively adjusted according to the results

- 431 of the test in the field. The compartments selected to have the main contribution to the functioning of 432 the ecosystem are: Box 1-rhodoliths (W=6), Box 5-infauna (W=5), box 10-filter and suspension
- 433 feeders, Box 2-perennial and Box 3-4-seasonal macroalgae (W=4).

434 Descriptors for each compartment were selected among a wide range of available descriptors tested 435 during the sampling. The criteria for the descriptor selection were (i) its applicability, (ii) a large 436 enough range of values along the sampled sites, (iii) the absence of correlations with the descriptors of 437 other compartments in order to reduce the total number of descriptors.

The method to assess each descriptor is presented in Table 3. The monitoring of one sampling site can be held in less than one day with a small boat and 3 operators. It implies (i) one dive with two operators in the upper zone with 12 minutes of investigations (sampling of 3 sediment cores, photographs and videos), covering a mean surface of about 500 m² and (ii) the implementation of the Biocube at the two depths (upper and deep zones) to sample 30 photoquadrats per depth and seascape videos. (iii) Analysis of the cores involves measurement of grain size and percentage of organic matter.

444 **2.6 EBQI calculation**

446

445 The EBQI is then calculated using the following formula:

$$EBQI = \left[\sum_{i=1}^{11} (W_i \times S_i) / \sum_{i=1}^{11} (W_i \times S_{max})\right] \times 10$$

447 W_i is the weight of the box, S_i the status of the box and S_{max} maximum status possible (4/4). A notation 448 between 0 and 10 is obtained. An ecological status is defined according to the EBQI notation

449 (Personnic et al., 2014; Table 4). The ecological status limits are similar to those defined for *Posidonia*

450 *oceanica* seagrass meadow (Personnic et al., 2014), coralligenous reefs (Ruitton et al., 2014) and rocky

451 reefs (Thibaut et al., 2017).

- 452 A confidence index (CI) was used to assess the quality of the data (suitable protocol, recent data, expert
- 453 judgment) (see Personnic et al., 2014 for CI calculation) (Table 5). The CI allows assessing the quality
- 454 of the sampling according to the recommended methods. If a sampling does not imply all the suitable
- 455 methods, it will still be possible to calculate an EBQI with a low CI (e.g., data available with other
- 456 protocols, expert judgement).

457 **2.7 Statistical analysis**

458 Correlation between descriptors notation has been tested by calculating Spearman rank-order 459 correlation and assessing its significance with p-value. Principal Component Analysis (PCA) was used 460 without standardization to show relation between boxes and sites EBQI notations.

The robustness of the EBQI for CDB has been tested regarding the ecological status per box and the weight per box. A robustness analysis involving 1000 simulations with 25, 50, 75 or 100% of probability of perturbation of ± 1 or ± 2 (of each ecological status per box and each weighting per box) has been tested. The analysis recalculates the EBQI notation considering the corresponding perturbation (± 1 or ± 2) and the probability of perturbation (25, 50, 75 or 100%).

Box status have been plotted on radar charts and the uniformity of box status have been assessed through circularity of polygons representing those charts. Circularity is the ratio between the polygon area and the area of a circle having equal circumference to the polygon perimeter (Oprandi *et al.*, 2021).

469 Perimeter and area have been calculated using ArcGIS Pro 3.0®.

- The influence of the management level was tested on EBQI notations and circularity value using
 PERMANOVA analysis, using euclidian distance and 999 permutations (Anderson, 2001).
- 472 P-value threshold was set at 5% for all tests. Analyses were performed with R software (R core team,473 2022).
- 474 **3 Results**

475 **3.1 EBQI notation**

EBQI notation ranged from 2.05 (27TH) to 8.06 (21PAM) (Table 6). Eight sites out of 29 exhibited a
Good or Very Good notations while 10 a Poor or Bad status. The Confidence CI was reduced on the
box 7 (infauna) for all sites because of the method used (organic matter assessment instead of
macrofauna analysis). The CI was very good for all sites, ranging from 88 to 93 %.

EBQI notation and box status attributed to each site are mainly explained by local specificities and the
vicinity or not of human activities (i.e., urbanized areas). PCA showed a gradient along Axis 2 (16.8
% of the total variance) from Poor to Very Good sites. Good and Very Good EBQI notations were

483 mainly explained by the high status of boxes 1, 2 and 3-4 (primary producers). Boxes 6 (sedimented

- 484 POM), 7 (infauna), 8 (organic macrodetritus) and 12 (carnivores) were less discriminating (Fig. 4).
- 485 Radar plot projection helps assessing the heterogeneity of ecological status per box for each sampling
- 486 site (Supplementary Fig. 1). For example, 21PAM (Pampelonne), with the best notation (EBQI = 8.06),
- 487 is defined by ecological status ranging from 2 to 4 while 09EMB (Embiez), also with a good notation
- 488 (EBQI = 6.98) is characterized by ecological status between 0 and 4.
- 489 A Spearman rank correlation has been tested between the fifteen descriptors used for EBQI calculations
- 490 (Fig. 5). Positive correlations moderately to highly significant are observed between descriptors related

491 to primary producers (Box 1 - rhodoliths, Box 2 - perennial macroalgae, and Box 3-4: seasonal 492 macroalgae and turf). These same descriptors also show significant correlations with the mean density 493 of LOM detritivores (Box 9b). The diversity of herbivores (Box 5) shows a significant negative 494 correlation with the cover of organic macrodetritus (Box 8). The percentage of organic matter (Box 7) 495 shows low but significant correlations ($\mathbb{R}^2 < 0.34$) with sedimented POM (Box 6). The percentage of 496 pelitic fraction of the sediment (Box 6) shows a significant negative correlation with the cover of 497 perennial macroalgae (Box 2), rhodoliths (Box 1-UZ) and seasonal macroalgae and turf (Box 3-4).

498 HOM detritivores density (Box 9a) shows no correlations with any other descriptor.

499 **3.2** Circularity analysis

500 The circularity of radar charts reflects the uniformity of box status. Values range from 0.25 (28ANT) 501 to 0.73 (21PAM) and is independent of the EBQI notation (Spearman correlation: R=0.242 et p=0.206). 502 According to the EBQI notation and circularity value, 4 different situations are identified (Fig. 6): (i) 503 CDB sites with moderate-good notation (EBQI \geq 5) and high homogeneity of box status (circularity \geq 504 0.5) like 24DRA, 04PLA, 09EMB, 16BAG and 21PAM; (ii) CBD sites with moderate-good notation 505 but low homogeneity of box status like 13FG, 18CAV, 15HB, 20CAM, 26EST, 24PQR and 17 VAI; 506 (iii) CBD sites with poor notation (EBQI < 5) and high homogeneity of box status status like 22ST, 507 10AMP, 07 CC and 29VIL; (iv) CBD sites with poor global notation and low homogeneity of quality 508 status like 27TH, 01COU, 06SUG, 11DF, 05PR, 25AGA, 03PRA, 02CAR, 12TGR, 28ANT, 23SAR

509 and 19CT.

510 **3.3 Influence of the Management level**

The management level on the 29 sampling sites is heterogeneous. We can distinguish 4 levels: (i) No protection (4 sites), (ii) Natura 2000 with no effective protection (12 sites), (iii) protected, including MPA with a Multi-Use Management (MUM) (5 sites) (iii) highly protected, including MPA with No-Take Zone (NTZ) (8 sites). Analysis of EBQI mean notation and Circularity mean value per management level shows no significant differences between management level (Permanova: respectively p=0.866 and 0.737; Fig. 7).

517 **3.4 Robustness analysis**

518 **3.4.1 Robustness regarding perturbation of the ecological status**

519 The higher is the perturbation and the probability of perturbation, the less similarity is observed in the 520 iterations compared to the initial EBQI calculation (Fig. 8; Supplementary Table 1). The percentage of 521 similarity decreases with the probability of perturbation or the number of perturbations (± 1 or ± 2).

- 521 similarity decreases with the probability of perturbation of the number of perturbations $(\pm 1 \text{ of } \pm 2)$. 522 When perturbing the ecological status per box, the mean similarity (all sites included) evolves from
- 523 When perturbing the ecological status per box, the mean similarity (an sites included) evolves from 523 81.8% (25%) to 61.7% (100%) for a ±1 perturbation and from 68.8% (25%) to 38.8% (100%) for a ±2
- 524 perturbation. A high perturbation of the ecological status implies a lower stability of the EBQI.

525 **3.4.2** Robustness regarding perturbation of the weighting

526 When perturbing the weighting per box, the mean similarity is higher, moving from 91.5% (25%) to

527 84.5% (100%) for a ± 1 perturbation and from 86.5% (25%) to 73.3% (100%) for a ± 2 perturbation

528 (Fig. 9; Supplementary Table 1). The perturbation of the weighting does not affect the stability of the

529 index as much as the perturbation of the ecological status per box.

530 The lower values of similarity for high levels of perturbation (± 2) of both the ecological status per box 531 and the weighting confirm the fact that weighting the boxes is consistent and useful, as already shown by Personnic et al. (2014) for *Posidonia oceanica* seagrass meadows. It is worth noting that the sites with the lowest similarity are often the sites which initial EBQI notation is close to a threshold between two statuses (e.g., 7.52) is a very good patotion but very close to the good status < 7.50)

two statuses (e.g., 7.53 is a very good notation but very close to the good status < 7.50).

535 4 Discussion

536 4.1 An original Ecosystem-Based Quality Index for the Coastal detrital bottoms

537 This paper proposes an original Ecosystem-Based Quality Index to assess the health status of the 538 Coastal Detrital Bottoms in the North-western Mediterranean context. The goal is to provide (i) a useful 539 tool, embracing the ecosystem-based approach concept, for coastal managers (MPAs, local 540 authorities), and (ii) arguments for a better consideration of this key habitat according to the MSFD 541 and Barcelona Convention. To define a relevant biological indicator, the main issue is finding the 542 balance between the most suitable descriptors versus the feasible methods according to available human and material resources. Unlike ecosystem of priority interest such as Posidonia oceanica 543 544 meadows (Montefalcone, 2009; Lopez y Royo et al., 2010; Personnic et al., 2014; Oprandi et al., 2021), 545 very few indices or descriptors are available for CDB functional or ecosystem-based analysis.

EBQI is a suitable tool to assess broadly the functioning of an ecosystem (Boudouresque et al., 2020a, 2020b). It aims at providing a first integrated insight with a general notation and status per compartments, useful at the scale of a sampling site or in the frame of a monitoring network at larger scale. The CI for CDB, between 88 to 93%, is by far higher than the mean CI assessed for sites where other EBQIs indices were defined: 53% for *Posidonia oceanica* seagrass meadows (Personnic et al., 2014), 62% for undersea caves (Rastorgueff et al., 2015), and 74% for rocky reefs (Thibaut et al., 2017).

553 Our analysis put in evidence the influence of both natural features and anthropogenic activities on the 554 ecological status of CDB. Sites in areas without trawling or dredging activities, far from urbanization 555 show the best notation. The Provence and French Riviera coast provides a large gradient of anthropogenic pressure and local natural specificities. This heterogeneity was the key for defining an 556 557 EBQI for CDB and testing the reliability of the descriptors of the functional compartments. A further 558 analysis will benefit of new and detailed data to identify the causes of such a status: natural feature 559 (hydrological context, geology, adjacent habitats) or pressures linked with human activities (trawling, terrigenous input, coastal development, etc.). As for all point measurement methods to assess the 560 561 ecological quality, EBQI needs a high number of replicates per site to give a better insight into the 562 structure of the ecosystem assessed. This approach aims at offering a broader view of the ecosystem 563 functioning.

According to our results, the protocol proposed is accurate, using feasible methods by scuba diving, photographs, photoquadrats and videos. The robustness analysis showed an effect of a perturbation of the ecological status per box or weighting. Nevertheless, the percentage of similarity remained high for a relatively moderate perturbation. The probability of 25% was tested to simulate a theoretical application with one in four chances of being wrong, which is consistent and closer to the reality of field application. Keeping in mind that the EBQI aims at a broad assessment of ecosystem quality and functioning, the results confirmed the robustness of the approach.

571 **4.2** Critics and improvement perspectives

572 It would have been relevant to assess properly the macrofauna of the sediment instead of organic matter

573 measurement (Box 7), which would have improved the quality of the assessment, at ecosystem scale,

574 but increasing the time-consumption of the sampling. The index AMBI (AZTI's Marine Biotic Index: 575 Borja et al., 2000, 2003), applied for the Water Framework Directive, allows the assessment of the 576 ecological status of soft bottoms based on the macrofauna of the sediment. It considers the abundance 577 in the sediment of species sensitive to stressors, tolerant and opportunist. It can give good and reliable 578 information about infauna status to complete and improve the ecosystem-based assessment. The 579 macrofauna of the sediment is of importance in terms of ecological functioning and trophic interactions 580 with epibenthic and demersal communities (Austen et al., 2002), and obviously, an assessment 581 considering only the organic matter content is far from being enough (Cocito et al., 1990). It could also be argued that while the proper identification of CDB must be based on the infauna (Pérès and Picard. 582 583 1964), the index here presented focuses mostly on the epibenthos. However, characterization and 584 evaluation are two distinct steps of environmental diagnostics (Bianchi et al., 2012): evaluation criteria 585 can be applied only after the habitat in question has been characterized. We do believe that the health 586 status of the CDB epibenthic facies is an acceptable proxy for the quality of the whole ecosystem; that 587 is why we have decided to assign the highest weighting to the Box 1 (Rhodoliths), which could be 588 discussed. All the direct anthropogenic physical pressures mentioned in the previous pages obviously 589 threaten epibenthos first, rather than infauna; and as far as we know, also the ongoing seawater 590 warming is affecting epibenthic species more than the infauna (Cerrano et al., 2000; Garrabou et al., 591 2009). But it may be true that the degradation of the CDB epibenthic facies may not necessarily imply 592 a bad status for the infauna, and further research is needed.

593 Rhodolith beds from CDB can be considered both soft and hard substrata, according to its benthic 594 communities (Jacquotte, 1962; Hall-Spencer, 1998; Basso et al., 2017). Rhodolith beds are also 595 described as a step towards the edification of coralligenous banks, from a soft bottom towards a hard 596 bottom, in specific environmental conditions (Basso et al., 2007). The pioneer zoologist André Fortuné 597 Marion named 'coralligenous gravels' the rhodolith beds of the Gulf of Marseille (Marion, 1883). The 598 'Coralligène de plateau' described by Laborel (1961), Pérès and Picard (1951, 1964) and Bellan-599 Santini et al. (1994) is a coralligenous bank developed from the growing and coalescence of rhodoliths. 600 It highlights the key-role of calcareous macroalgae in inducing autogenic ecological succession (Laborel, 1961; Laubier, 1966; Odum, 1971; Begon et al., 1976; Basso et al., 2007). In some 601 602 circumstances, the epibenthic associations of the CDB, particularly rhodolith beds, can be considered 603 at the threshold between a circalittoral sandy bottom and an actual upcoming coralligenous bank. A CDB facies with small concretionary boulders has also been described (Meinesz et al., 1983). This 604 605 does not mean that CDB should be equated to a hard substrate. The slow evolution towards a 606 coralligenous bank can not be generalized to all CDB, even in presence of rhodolith beds.

Bryozoan facies, as described by Bianchi (2009a) and Harmelin (2017), have not been found in the 29 sampling sites considered in the present work. The patchiness of epibenthic associations and facies and the rarity of such a feature might explain our result. Yet, *Pentapora fascialis* facies are known for example around Port-Cros Island (Holon and Harmelin, 2014; Harmelin, 2017) but were not found during our investigations. Such rarity increases the conservation issue and the importance of protecting and monitoring CDB. Bryozoans are known to contribute significantly to the bioclastic part of soft bottoms worldwide (Halfar et al., 2006).

The assessment of widespread and patchy habitat such as CDB requires a seascape approach. It is known that the seascape can influence directly the trophic network and the ecosystem functioning (Boström et al., 2011; Abadie et al., 2018; Santos et al., 2022). In that consideration, a seascape approach should be a potential suitable descriptor to assess the quality of an ecosystem (e.g., marine forests, habitat structure, etc.; Cheminée et al., 2014; Thiriet et al., 2014). We have proposed a combination of methods to provide a large and as representative as possible assessment, involving

620 direct observation via scuba diving, photoquadrats and seascape videos, considering functional 621 ecosystem compartments structuring the seascape. The compartments assessed described structuring communities (filter and suspension feeders, rhodoliths) which contribute to the seascape. For example, 622 623 Gobert et al. (2014) proposed the LIMA index, which is based on a topographical and a biological 624 description and could be applied on all type of habitat from 0 to 40 m depth. Such approach could be of interest for CDB hosting structuring facies and associations; in the case of CDB without such 625 626 features, a low structured seascape cannot be interpreted as a low-functioning ecosystem, considering the macrofauna of the sediment, compartment of importance but with little consequence on the 627

628 seascape structure (bioturbation, calcified organisms providing bioclastic elements, etc.).

629 Our analysis showed strong and expected correlations between some of the descriptors. Defining an 630 indicator implies the selection of suitable descriptors but not too numerous for an operational 631 implementation. Our purpose was to assess the main compartments of the ecosystem, as defined in Fig. 632 1, using as few descriptors as possible. The correlation observed between the final set of descriptors could lead us to reduce the number of descriptors and then simplify the assessment and avoid 633 redundancy; at the same time, a combination of correlated descriptors assessing different ecological 634 635 functions improves the robustness. As evoked by Personnic et al. (2014), the removal of correlated 636 boxes might result in a loss of accuracy of the method.

An ecosystem-based approach can be useful for Ecosystem Services assessment, providing quantitative
data for the different ecosystem compartments (Seitz et al., 2014; Burgos et al., 2017). Such approach
has already been carried out for several ecosystems, including seagrass meadows and considering
different bundles of ecosystem services according to different quality status (Kermagoret et al., 2019;
Scémama et al., 2020).

642 **4.3** A tool to support anthropogenic pressures assessment

643 The next step should be the design of an anthropogenic pressure assessment tool to estimate the links 644 between ecological status and anthropogenic cumulated pressures (Holon et al., 2015; Guarnieri et al., 2016; Quemmerais-Amice et al., 2020). Assessing anthropogenic pressures is challenging; the 645 moreover, the assessment of human activities can be considered as a good proxy. In the present work, 646 647 we did not identify visible evidences of trawling or dredging, the main physical pressures affecting 648 CDB. These evidences can be difficult to find, even in long-time trawled areas (Ordines et al., 2017). 649 The main evidences of stress observed were the occurrence of macrowastes (e.g., glass, plastic, fishing 650 gears) and invasive alien species (e.g., Caulerpa cylindracea). A complementary approach is needed 651 to better characterize human pressures. Our study sites are not located in areas with an important trawling activity, compared to e.g., the Gulf of Lion, the Catalan Coast or Balearic Islands (Farriols et 652 653 al., 2017; Jac and Vaz, 2020). New data in different configurations regarding anthropogenic pressures 654 are to be sampled.

655 **4.4 The need for an effective protection**

The increase in the surface area of Marine Protected Areas driven by the European Union since the 2010s has led the MPAs to extend over the continental shelf, including coastal detrital bottoms. The new borders of these MPAs do not mean automatically an effective protection and management, and it needs time for coastal managers to include these new areas in dashboards and management plans. As a results, the ecological status of CDB sites shows no correlation with the management level to the contrary of Thibaut et al. (2017), who evidenced differences in sublittoral rocky reefs according to the management, and no statistical difference between Natura 2000 and unprotected sites. These results highlight the need to enhance the conservation of continental shelf widespread ecosystems such as the

664 CDB, involving the implementation of effective marine protected areas (Sala et al., 2021).

The conservation or the restoration of CDB implies the decreasing or at least the regulation of anthropogenic pressures to allow a natural resilience of communities identified as impacted by such activities. In that case, the role of effective MPAs is limited to the regulation or prohibition of some human activities: e.g., trawling, dredging, artisanal fishing, mooring. The regulation of other pressures (e.g., terrigenous inputs, NIS spreading, eutrophication, sedimentation) asks for larger scale policies.

670 **4.5 EBQI implementation for CDB**

671 As an indicator embracing the concept of the ecosystem-based approach, the EBQI defined for CDB 672 aims to provide relevant and useful data for both European Directives (MSFD, WFD, HD) and local 673 management purposes. Compared to other indicators dedicated to soft bottoms (e.g., Borja et al., 2000, 674 2003), the EBQI does not need a strong expertise in taxonomy even if it implies more parameters for 675 its calculation. Fifteen descriptors are needed to assess the EBQI for CDB, 13 for Posidonia oceanica 676 seagrass meadows (Personnic et al., 2014) and 10 for infralittoral rocky reefs (Thibaut et al., 2017). 677 Data sampling can be carried out in less than one day per site, involving three operators, which is 678 reasonable to envisage the settlement of a long-term monitoring network at regional (e.g., French 679 Mediterranean coast) or local scale (e.g., MPA; Astruch et al., 2022b). The frame proposed by the 680 EBQI can provide a standardized method to assess the conservation status according to the Habitats 681 Directive (e.g., assessment of the structure and the function of a given habitat), where diagnosis were 682 usually based on expert judgement and broad data. Repeated applications over time would be welcome 683 to evaluate the adequacy of this index to describe change following management actions (Mancini et 684 al., 2020; Oprandi et al., 2022).

EBQI on CDB should be applied and tested in contexts with other biogeographic specificities and pressures: oligotrophic, warmer and impacted by non-indigenous species where very few knowledge is available (e.g., South and Eastern Mediterranean Sea). The same approach could also be applied on subtidal rhodolith beds in other areas worldwide of important concern about related human activities (e.g., Brittany).

690 **5** Conclusion

691 An original Ecosystem-Based Quality Index (EBQI) for the Coastal Detrital Bottoms (CDB) has been 692 defined, inspired by already existing EBQIs for *Posidonia oceanica* seagrass meadows, coralligenous 693 reefs, underwater marine caves, and infralittoral rocky reefs, all mainly based on the assessment of 694 their epibenthic assemblages. Relatively easy to implement and robust, CDB EBOI provides a relevant 695 tool to assess the quality of this widespread ecosystem in accordance with public policies at national 696 and European levels. In the context of the increase in surface areas of marine protected areas, 697 management goals must include CDB in upcoming plans to secure the conservation of a habitat of 698 importance at the Mediterranean scale. Our approach is mainly focused on epibenthic assemblages and 699 improvement should be needed to better consider the assessment of the macrofauna of the sediment. 700 We suggest applying and testing this approach in other areas within the Mediterranean Sea and outside.

701 6 Conflict of Interest

The authors declare that the research was conducted in the absence of any commercial or financial relationships that could be construed as a potential conflict of interest.

704 **7** Author Contributions

All authors (excepting AO, NM, BM and BD) have participated in a workshop in Marseille in April 2019. PA, BB, TS and AO realised the field investigations and the data sampling in 2020 and 2021. All authors contributed to the content for their associated sections. TS and AO produced the statistical analysis. PA compiled content from all authors and prepared the final version. All authors have reviewed and agreed to the submission of the final version.

710 **8 Funding**

711 The present work was granted by the French Biodiversity Office in the frame of the ACDSea project.

712 9 Acknowledgments

713 This work was carried out in the frame of the ACDSea project (Assessment of Coastal Detrital

714 ecosystem conservation Status: an ecosystem-based approach). We kindly thank the French

Biodiversity Office for financial support, the experts involved in the working out of the index, Michèle
 Perret-Boudouresque for documentation assistance, and Michael Paul for proof-reading of the text.

- 716 Perret-Boudouresque for documentation assistance, and Michael Paul for proof-reading of the text. 717 This work is dedicated to the memory of our late colleague Boris Daniel, involved in the ACDSea
- 11/ This work is dedicated to the memory of our late colleague Boris Daniel, involved in the ACDSea
- 718 project since the first steps.

719 **10 References**

- Abadie, A., Pace, M., Gobert, S., Borg, J. A. (2018). Seascape ecology in *Posidonia oceanica* seagrass meadows: Linking
 structure and ecological processes for management. Ecological Indicators, 87, 1-13.
- Agnesi, S., Annunziatellis, A., Inghilesi, R., Mo, G., Orasi, A. (2020). The contribution of wind-wave energy at sea bottom
- to the modelling of rhodolith beds distribution in an offshore continental shelf. Mediterranean Marine Science, 21 (2): 433 441.
- Aguado-Giménez, F. and Ruiz-Fernández, J. M. (2012). Influence of an experimental fish farm on the spatio-temporal
 dynamic of a Mediterranean maerl algae community. Marine Environmental Research, 74, 47-55.
- Aguilar, R., Pastor, X., Torriente, A., Garcia, S. (2009). Deep-sea coralligenous beds observed with ROV on four seamounts
- 728 in the western Mediterranean. In: Pergent-Martini C., Brichet M. (eds), UNEP-MAP-RAC/SPA Proceedings of the 1st
- Mediterranean symposium on the conservation of the coralligenous and other calcareous bio-concretions. Tabarka, Tunisia,
 15-16 January 2009, 148-150.
- Amado-Filho, G. M., Pereira-Filho, G. H. (2012). Rhodolith beds in Brazil: a new potential habitat for marine
 bioprospection. Revista Brasileira de Farmacognosia, 22, 782-788.
- Amado-Filho, G. M., Bahia, R. G., Pereira-Filho, G. H., Longo, L. L. (2017). South Atlantic rhodolith beds: latitudinal
 distribution, species composition, structure and ecosystem functions, threats and conservation status. In Rhodolith/Maërl
 Beds: A Global Perspective, Springer, Cham., 299-317.
- Anderson, M. J., 2001. A new method for non-parametric multivariate analysis of variance. Austral Ecology 26, 32-46.
- Aouissi, M., Sellam, L. N., Boudouresque, C. F., Blanfuné, A., Derbal, F., Frihi, H., et al. (2018). Insights into the species
 diversity of the genus *Sargassum* (Phaeophyceae) in the Mediterranean Sea, with a focus on a previously unnoticed taxon
 from Algeria. Mediterranean Marine Science, 19(1), 48-57.
- Astruch, P., Boudouresque, C. F., Bonhomme, D., Goujard, A., Antonioli, P. A., Bonhomme, P., et al. (2012). Mapping
 and state of conservation of benthic marine habitats and assemblages of Port-Cros national Park (Provence, France,
 northwestern Mediterranean Sea). Scientific Reports of Port-Cros National Park, 26: 45-90.
- Astruch, P., Goujard, A., Rouanet, E., Boudouresque, C. F., Verlaque, M., Berthier, L., et al. (2019). Assessment of the
- conservation status of Coastal Detrital sandy bottoms in the Mediterranean Sea: an Ecosystem-based Approach in the framework of the ACDSea project. Proceedings of the 3rd Mediterranean Symposium on the conservation of coralligenous
- and other calcareous bio-concretions (Antalya, Turquie, 15-16 january 2019), 23-29.

- 747 Astruch, P., Orts, A., Schohn, T., Belloni, B., Ballesteros, E., Bianchi, et al. (2022a). Towards an ecosystem-based index
- to assess the ecological status of Mediterranean coastal detrital bottoms. In: Bouafif, C., Ouerghi, A. (Eds), Proceedings of
- the 4th Mediterranean Symposium on the conservation of Coralligenous & other Calcareous Bio-Concretions. SPA/RAC,
- 750 Tunis, 137-138.
- 751 Astruch, P., Schohn, T., Belloni, B., Cassetti, O., Cabral, M., Ruitton, S., et al. (2022b). Involving managers in the
- r52 ecosystem-based assessment of marine habitats: a case study in French Catalonia. In: Bouafif, C., Ouerghi, A. (Eds),
- Proceedings of the 7th Mediterranean Symposium on Marine vegetation Mediterranean Symposia on Marine Vegetation.
 SPA/RAC, Tunis,
- Augier, H. and Boudouresque, C. F. (1975). Dix ans de recherches dans la zone marine du parc national de Port- Cros Troisième partie. *Annales de la SSNATV*, 27 : 133-170.
- Augier, H. and Boudouresque, C. F. (1978). Végétation marine de l'île de Port-Cros (Parc national) XVI : Contribution à
 l'étude de l'épiflore du détritique côtier. Travaux Scientifiques du Parc national de Port-Cros, 4 : 101-125.
- Austen, M. C., Lambshead, P. J. D., Hutchings, P. A., Boucher, G., Snelgrove, P. V. R., Heip, C., et al. (2002). Biodiversity
 links above and below the marine sediment-water interface that may influence community stability. Biodiversity &
 Conservation, 11 (1), 113-136.
- Azam, F., Fenchel, T., Field, J. G., Gray, J. S., Meyer-Reil, L. A., Thingstad, F. (1983). The ecological role of water-column
 microbes in the sea. Marine Ecology Progress Series 10:257-263.
- Ballesteros, E. (1994). The Deep-Water *Peyssonnelia* Beds from the Balearic Islands (Western Mediterranean). Marine
 Ecology, 15(3-4), 233-253.
- Ballesteros, E. (2006). Mediterranean Coralligenous assemblages: a synthesis of present knowledge. *Oceanography and Marine Biology: An Annual Review*, 2006, 44, 123-195.
- Ballesteros, E., Torras, X., Pinedo, S., García, M., Mangialajo, L., De Torres, M. (2007). A new methodology based on
 littoral community cartography dominated by macroalgae for the implementation of the European Water Framework
 Directive. Marine pollution bulletin, 55(1-6), 172-180.
- Bănaru, D., Harmelin-Vivien, M., Gomoiu, M. T., Onciu, T. M. (2007). Influence of the Danube River inputs on C and N
 stable isotope ratios of the Romanian coastal waters and sediment (Black Sea). Marine Pollution Bulletin, 54 : 1385-1384.
- Bănaru, D., Mellon-Duval, C., Roos, D., Bigot, J.L., Souplet, A., Jadaud, A., Beaubrun, P., Fromentin, J.M. (2013) Trophic
 interactions in the Gulf of Lions ecosystem (northwestern Mediterranean) and fishing impacts. ICES Journal of Marine
 Systems, 111-112, 45-68.
- Barbera, C., Bordehore, C., Borg, J. A., Glémarec, M., Grall, J., Hall-Spencer, J. M., et al. (2003). Conservation and
 management of northeast Atlantic and Mediterranean maerl beds. Aquatic conservation: marine and freshwater ecosystems,
 13(S1), S65-S76.
- Basso, D. (2012). Carbonate production by calcareous red algae and global change. Geodiversitas, 34(1), 13-33.
- Basso, D., Nalin, R., Massari, F. (2007). Genesis and composition of the Pleistocene Coralligène de plateau of the Cutro
 Terrace (Calabria, southern Italy). Neues Jahrbuch für Geologie und Paläontologie–Abhandlungen, 244(2), 73-182.
- Basso, D., Quaranta, F., Vannucci, G., Piazza, M. (2012). Quantification of the coralline carbonate from a Serravallian
 rhodolith bed of the Tertiary Piedmont Basin (Stazzano, Alessandria, NW Italy). Geodiversitas, 34(1), 137-149.
- Basso, D., Babbini, L., Kaleb, S., Bracchi, V., Falace, A. (2016). Monitoring deep Mediterranean rhodolith beds. Aquatic
 Conservation: Marine and Freshwater Ecosystem, 26: 549–561.
- Basso, D., Babbini, L., Ramos-Esplá, A. A., Salomidi, M. (2017). Mediterranean rhodolith beds. In Rhodolith/Maerl Beds:
 a global perspective, Springer, Cham., 281-298.
- Bellan, G., Bellan-Santini, D., Picard, J. (1980). Mise en évidence de modèles éco-biologique dans des zones soumises à
 perturbations par matières organiques. Oceanologica Acta, 3(3), 383-390.
- Bellan-Santini, D., Lacaze, J. C., Poizat, C. (1994). Les biocénoses marines et littorales de Méditerranée. Synthèse, menaces
 et perspectives. Collection Patrimoines naturels, volume 19. Secrétariat de la faune et de la flore / MNHN, Paris, 246 p.
- Begon, M., Harper, J. L., Townsend, C. R. (1986): Ecology. Individuals, populations and communities. 854 pp.; Oxford
 (Blackwell Scientific Publications).

- Bensettiti, F., Bioret, F., Roland, J., Lacoste, J. P. (2004). Cahiers d'habitats Natura 2000. Connaissance et gestion des
- habitats et des espèces d'intérêt communautaire. Tome 2 Habitats côtiers. MEDD/MAAPAR/MNHN. Ed. La
- 796 Documentation française, Paris, 399 pp.
- 797 Bergbauer, M., Humberg, B. (2000). La vie sous-marine en méditerranée, Guide Vigot, ed. Vigot, 318p.
- Bermejo, R., Chefaoui, R. M., Engelen, A. H., Buonomo, R., Neiva, J., Ferreira-Costa, J., et al. (2018). Marine forests of
 the Mediterranean-Atlantic *Cystoseira tamariscifolia* complex show a southern Iberian genetic hotspot and no reproductive
 isolation in parapatry. Scientific Reports, 8, 10427.
- 801 Bernard, G., Romero-Ramirez, A., Tauran, A., Pantalos, M., Deflandre, B., Grall, J., et al. (2019). Declining maerl vitality 802 and habitat complexity across a dredging gradient: Insights from *in situ* sediment profile imagery (SPI). Scientific reports.
- and habitat complexity across a dredging gradient: Insights from *in situ* sediment profile imagery (SPI). Scientific reports,
 9(1), 1-12.
- 804 Bianchi, C. N. (2009a). Gli habitat prioritari del protocollo SPA/BIO (Convenzione di Barcellona) presenti in Italia. Schede 805 descrittive per l'identificazione. IV. 2. 2. 10. Facies a grandi briozoi - Priority habitats according to the SPA/BIO protocol
- 805 descrittive per l'identificazione. IV. 2. 2. 10. Facies a grandi briozof Priority nabitats according to the SPA/BIO protocol
 806 (Barcelona Convention) present in Italy. Identification sheets. IV. 2. 2. 10. Facies with large bryozoans. Biologia Marina
 807 Mediterranea, 16 (Suppl. 1), 209-212.
- 808 Bianchi, C. N. (2009b). Gli habitat prioritari del protocollo SPA/BIO (Convenzione di Barcellona) presenti in Italia. Schede
- 809 descrittive per l'identificazione. III. 6. 1.14. Facies a Cladocora caespitosa Priority habitats according to the SPA/BIO
- 810 protocol (Barcelona Convention) present in Italy. Identification sheets. III. 6. 1.14. Facies with *Cladocora caespitosa*.
- 811 Biologia Marina Mediterranea, 16 (Suppl. 1), 163-166.
- Bianchi, C. N., Ardizzone, D., Belluscio, A., Colantoni, P., Diviacco, G., Morri, C., Tunesi, L. (2004). Benthic cartography.
 Biologia Marina Mediterranea, 11 (suppl. 1), 347-370.
- 814 Bianchi, C. N., Azzola, A., Bertolino, M., Betti, F., Bo, M., Cattaneo-Vietti, R., Cocito, S., Montefalcone, M., Morri, C.,
- Oprandi, A., Peirano, A., Bavestrello, G. (2019a). Consequences of the marine climate and ecosystem shift of the 1980-90s
 on the Ligurian Sea biodiversity (NW Mediterranean). The European Zoological Journal, 86 (1), 458-487.
- Bianchi, C. N., Azzola, A., Parravicini, V., Peirano, A., Morri, C., Montefalcone, M. (2019b). Abrupt change in a subtidal
 rocky reef community coincided with a rapid acceleration of sea water warming. Diversity, 11, 215.
- Bianchi, C.N., Azzola, A., Cocito, S., Morri, C., Oprandi, A., Peirano, A., Sgorbini, S., Montefalcone, M. (2022).
 Biodiversity monitoring in Mediterranean marine protected areas: scientific and methodological challenges. Diversity, 14, 43.
- Bianchi, C. N., Parravicini, V., Montefalcone, M., Rovere, A., Morri, C. (2012). The challenge of managing marine
 biodiversity: a practical toolkit for a cartographic, territorial approach. Diversity, 4, 419-452.
- Blanchard, J. L., Jennings, S., Law, R., Castle, M. D., McCloghrie, P., Rochet, M. J., et al. (2009). How does abundance
 scale with body size in coupled size-structured food webs? Journal of Animal Ecology, 78(1), 270-280.
- Blanfuné, A., Thibaut, T., Boudouresque, C. F., Mačić, V., Markovic, L., Palomba, L., et al. (2017). The CARLIT method
 for the assessment of the ecological quality of European Mediterranean waters: Relevance, robustness and possible
 improvements. Ecological indicators, 72, 249-259.
- 829 Bond, W. (2001). Keystone species–hunting the snark? Science 292, 63–64.
- Bordehore, C., Borg, J. A., Lanfranco, E., Espla, A. A., Rizzo, M., Schembri, P. J., (2000). Trawling as a major threat to
 Mediterranean maerl beds. First Mediterranean Symposium on Marine Vegetation, Ajaccio. 105-109.
- Bordehore, C., Ramos-Esplá, A. A., Riosmena-Rodríguez, R. (2003). Comparative study of two maerl beds with different
 otter trawling history, southeast Iberian Peninsula. Aquatic Conservation: Marine and Freshwater Ecosystems, 13(S1), S43S54.
- 835 Borja, A., Franco, J., Pérez, V. (2000). A marine biotic index to establish the ecological quality of soft-bottom benthos 836 within European estuarine and coastal environments. Marine Pollution Bulletin, 40, 1100–1114.
- Borja, A., Muxika, I., Franco, J. (2003). The application of a Marine Biotic Index to different impact sources affecting softbottom benthic communities along European coasts. Marine Pollution Bulletin, 46,835–845.
- 839 Borja, A., Menchaca, I., Garmendia, J. M., Franco, J., Larreta, J., Sagarminaga, Y., et al. (2021). Big insights from a small
- 840 country: The added value of integrated assessment in the marine environmental status evaluation of Malta. Frontiers in
- 841 Marine Science, 375.

- Bosellini, A., Ginsburg, R. N. (1971). Form and internal structure of recent algal nodules (rhodolites) from Bermuda. The
 Journal of Geology, 79(6), 669-682.
- Boström, C., Pittman, S. J., Simenstad, C., Kneib, R. T. (2011). Seascape ecology of coastal biogenic habitats: advances,
 gaps, and challenges. Marine Ecology Progress Series, 427: 191–217
- Boudouresque, C. F. (2015). Taxonomy and phylogeny of unicellular eukaryotes. In Environmental Microbiology:
 Fundamentals and Applications. Springer, 191-257.
- Boudouresque, C. F., Denizot, M. (1973). Recherches sur le genre *Peyssonnelia* (Rhodophycées) I. *Peyssonnelia rosa- marina* sp. nov. et *Peyssonnelia bornetii* sp. nov. Giornale Botanico Italiano, 107: 17-27.
- Boudouresque, C. F., Verlaque, M. (2002). Biological pollution in the Mediterranean Sea: invasive versus introduced
 macrophytes. Marine Pollution Bulletin, 44(1), 32-38.
- 852 Boudouresque, C. F., Pergent, G., Pergent-Martini, C., Ruitton, S., Thibaut, T., Verlaque, M. (2016). The necromass of the 853 *Posidonia oceanica* seagrass meadow: fate, role, ecosystem services and vulnerability. Hydrobiologia, 781(1), 25-42.
- 854 Boudouresque, C. F., Astruch, P., Goujard, A., Rouanet, E., Bonhomme, D., Bonhomme, P. (2019). The withdrawal of the
- 855 lower limit of the *Posidonia oceanica* seagrass meadow in the Bay of Hyères (NW Mediterranean): a combination of natural
- and human-induced recent and ancient phenomena? In: Proceedings of the 6th Mediterranean symposium on marine vegetation, Antalya, Turkey, 14-15 January 2019, LANGAR H., OUERGHI A. édits., RAC/SPA publ., Tunis: 35-40.
- 858 Boudouresque, C. F., Astruch, P., Bănaru, D., Blanfuné, A., Carlotti, F., Faget, D., et al. (2020a). Global change and the 859 management of Mediterranean coastal habitats: a plea for a socio-ecosystem-based approach. In: Evolution of Marine
- 860 Coastal Ecosystems under the Pressure of Global Changes, Springer, 297-320.
- Boudouresque, C. F., Astruch, P., Bănaru, D., Blanfuné, A., Belloni, B., Changeux, T. et al. (2020b). Ecosystem-based
 quality indices: valuable tools for environment management. Vie Milieu Life Environment, 70 (3-4): 2-15.
- Bourcier, M. (1982). Nouvelles localisations et délimitation fine de quelques faciès de la biocénose des fonds détritiques
 côtiers du PN Port-Cros. Travaux Scientifiques du Parc national de Port-Cros, 8: 19-24.
- Bourcier, M. (1985). Localisation et délimitation de quelques faciès de la biocénose des fonds Détritiques Côtiers dans la
 partie nord du PN de Port-Cros. Parc national de Port-Cros Ed., Scientific Reports of Port-Cros national Park, 11: 181-183.
- Bourcier, M. (1988). Macrobenthos de substrat meuble circalittoral autour' de l'île de Port-Cros. Parc national de Port-Cros
 Ed., Scientific Reports of Port-Cros National Park, 14: 41-64.
- Bourcier, M., Zibrowius, H. (1973). Red Muds Dumped in the La Cassidaigne (Marseille Region), Observations with the
 Sp 350 Dipping Saucer (June 1971), and Results of Dredgings. Bulletin Signalétique C.N.R.S., 740-1973, 34, (11-12),
 15190.
- Bruno de Sousa, C., Cox, C. J., Brito, L., Pavão, M. M., Pereira, H., Ferreira, A., et al. (2019). Improved Phylogeny of
 Brown Algae *Cystoseira* (Fucales) from the Atlantic-Mediterranean Region Based on Mitochondrial Sequences. PLoS
 ONE, 14, e0210143.
- 875 Burgos, E., Montefalcone, M., Ferrari, M., Paoli, C., Vassallo, P., Morri, C., Bianchi, C. N. (2017). Ecosystem functions 876 and economic wealth: Trajectories of change in seagrass meadows. Journal of cleaner production, 168, 1108-1119.
- Burrows, M. T., Kamenos, N. A., Hughes, D. J., Stahl, H., Howe, J. A., Tett, P. (2014). Assessment of carbon budgets and
 potential blue carbon stores in Scotland's coastal and marine environment. Scottish Natural Heritage Commissioned Report
 No. 761.
- Cerrano, C., Bavestrello, G., Bianchi, C. N., Calcinai, B., Cattaneo-Vietti, R., Morri, C. et al. (2001). The role of sponge
 bioerosion in Mediterranean coralligenous accretion. In Mediterranean Ecosystems (pp. 235-240). Springer, Milano.
- 882 Cerrano, C., Bavestrello, G., Bianchi, C. N., Cattaneo-Vietti, R., Bava, S., Morganti, C., Morri, C., Picco, P., Sara, G.,
- Schiaparelli, S., Siccardi, A., Sponga, F. (2000). A catastrophic mass-mortality episode of gorgonians and other organisms
 in the Ligurian Sea (North-western Mediterranean), summer 1999. Ecology Letters, 3, 284-293.
- Cheminée, A., Feunteun, E., Clerici, S., Cousin, B., Francour, P. (2014). Management of infralittoral habitats: towards a
 seascape scale approach. In Underwater Seascapes (pp. 161-183). Springer, Cham.
- Chen, C. T., Carlotti, F., Harmelin-Vivien, M., Lebreton, B., Guillou, G., Vassallo, L., et al. (2022). Diet and trophic
 interactions of Mediterranean planktivorous fishes. Marine Biology, 169(9), 1-18.

- Cocito, S., Fanucci, S., Niccolai, I., Morri, C., Bianchi, C. N. (1990). Relationships between trophic organization of benthic
 communities and organic matter content in Tyrrhenian Sea sediments. Hydrobiologia, 207(1), 53-60.
- Connell, S. D., Foster, M. S., Airoldi, L. (2014). What are algal turfs? Towards a better description of turfs. Marine Ecology
 Progress Series, 495, 299-307.
- 893 Costa, S. (1960). Recherches sur les fonds à *Halarachnion spatulatum* de la baie de Marseille. Vie et Milieu 11, 1-68.
- Cresson, P., Ruitton, S., Harmelin-Vivien, M. (2014). Artificial reefs do increase secondary biomass production:
 mechanisms evidenced by stable isotopes. Marine Ecology Progress Series, 509, 15-26.
- Cresson, P., Chouvelon, T., Bustamante, P., Bănaru, D., Baudrier, J., Le Loc'h, F. et al. (2020). Primary production and
 depth drive different trophic structure and functioning in French marine ecosystems. Progress in Oceanography, 186
 (102343): 1-14.
- Barnaude, A. M. (2005). Fish ecology and terrestrial carbon use in coastal areas: implications for marine fish production.
 J. Animal Ecology, 74: 864-876.
- 901 De Bettignies T., La Rivière M., Delavenne J., Dupré S., Gaudillat V., Janson A.-L., et al. (2021). Interprétation française
 902 des Habitats d'Intérêt Communautaire marins. PatriNat (OFB-CNRS-MNHN), Paris, 58 p.
- De Grave, S., Whitaker, A. (1999). Benthic community re-adjustment following dredging of a muddy-maerl matrix. Marine
 Pollution Bulletin, 38(2), 102-108.
- Deidun, A., Marrone, A., Gauci, A., Galdies, J., Lorenti, M., Mangano, M. C., Cutajar, K., Mirto, S., Sarà, G. (2022).
 Structure and biodiversity of a Maltese maerl bed: New insight into the associated assemblage 24 years after the first
- 907 investigation. Regional Studies in Marine Science, 52, 102262.
- Dell'Anno, A., Mei, M. L., Pusceddu, A., Danovaro, R. (2002). Assessing the trophic state and eutrophication of coastal
 marine systems: a new approach based on the biochemical composition of sediment organic matter. Marine Pollution
 Bulletin, 44(7), 611-622.
- 911 Demestre, M., Muntadas, A., Sanchez, P., Garcia-de-Vinuesa, A., Mas, J., Franco, I. et al. (2017). Bio and Anthropogenic
- Disturbance of Maërl Communities Settled on Subaqueous Dunes on the Mar Menor Continental Shelf (Western
 Mediterranean). In Atlas of Bedforms in the Western Mediterranean. Springer, 215-219.
- De Ridder, C., Lawrence, J. M. (1982). Food and feeding mechanisms: Echinoidea. In Echinoderm nutrition: 57-1 15.
 Jangoux M. and Lawrence J M. (Eds). Rotterdam: Balkema.
- Dutertre, M., Grall, J., Ehrhold, A., Hamon, D. (2015). Environmental factors affecting maerl bed structure in Brittany
 (France). European Journal of Phycology, 50(4), 371-383.
- Enrichetti, F., Bo, M., Morri, C., Montefalcone, M., Toma, M., Bavestrello, G., Tunesi, L., Canese, S., Giusti, M, Salvati,
 E., Bertolotto, R. M., Bianchi, C. N. (2019). Assessing the environmental status of temperate mesophotic reefs: a new,
 integrated methodological approach. Ecological Indicators, 102, 218-229.
- Farriols, M. T., Ordines, F., Somerfield, P. J., Pasqual, C., Hidalgo, M., Guijarro, B. et al. (2017). Bottom trawl impacts on
 Mediterranean demersal fish diversity: not so obvious or are we too late? Continental Shelf Research, 137, 84-102.
 http://dx.doi.org/10.1016/j.csr.2016.11.011
- Fornos, J. J., Ballesteros, E., Massutti, C., Rodriguez-Perea, A. (1988). Red algae sediments in the Balearic shelf. Rapports
 et Procès Verbaux des Réunions Commission Internationale pour l'Exploration Scientifique de la mer Méditerranée, 31(2):
 86-86.
- Foster, M. S. R., Riosmena-Rodriguez, R., Steller, D. L., Woelkerling, W. J. (1997). Living rhodolith beds in the Gulf of
 California and their implications. Pliocene carbonates and related facies flanking the Gulf of California, Baja California,
 Mexico. Geological Society of America special paper, (318), 127-139.
- 930 Foster, M. S., Amado Filho, G. M., Kamenos, N. A., Riosmena-Rodríguez, R., Steller, D. L. (2013). Rhodoliths and
- rhodolith beds. Research and discoveries: The revolution of science through scuba.
- Fragkopoulou, E., Serrão, E. A., Horta, P. A., Koerich, G., Assis, J. (2021). Bottom Trawling Threatens Future Climate
 Refugia of Rhodoliths Globally. Frontiers in Marine Science, 7, 1246.
- 934 Francour, P. (1989). L'oursin Centrostephanus longispinus en Méditerranée occidentale : résultats d'une enquête sur sa
- 935 répartition et son écologie. Vie Marine, H.S. n°10, Actes du VI séminaire international sur les Echinodermes 1988): 138-
- 936 147.

- Francour, P. (1991). Statut de *Centrostephanus longispinus* en Méditerranée. Colloque internation. Espèces marines à
 protéger en Méditerranée, Boudouresque C.F., Avon M., Gravez V. eds., GIS Posidonie publ., Marseille: 187-202.
- Garrabou, J., Coma, R., Bensoussan, N., Bally, M., Chevaldonné, P., Cigliano, M., Diaz, D., Harmelin, J. G., Gambi, M.
- 940 C., Kersting, D. K., Ledoux, J. B., Lejeusne, C., Linares, C., Marschal, C., Pérez, T., Ribes, M., Romano, J. C., Serrano,
- E., Teixido, N., Torrents, O., Zabala, M., Zuberer, F., C., Cerrano, C. (2009). Mass mortality in Northwestern Mediterranean
- rocky benthic communities: effects of the 2003 heat wave. Global Change Biology, 15 (5), 1090-1103.
- Gatti, G., Bianchi, C. N., Morri, C., Montefalcone, M., Sartoretto, S. (2015). Coralligenous reefs state along anthropized
 coasts: application and validation of the COARSE index, based on a rapid visual assessment (RVA) approach. Ecological
 Indicators, 52, 567-576.
- Gautier, Y., Picard, J. (1957). Bionomie du banc de Magaud (Est des Iles d'Hyères). Recueil des Travaux de la Station
 Marine d'Endoume, 28-42.
- Gayet, G., Baptist, F., Maciejewski, L., Poncet, R., Bensettiti, F. (2018). Guide de détermination des habitats terrestres et
 marins de la typologie EUNIS version 1.0. AFB, collection Guides et protocoles, 230 p.
- Giakoumi, S., Halpern, B. S., Michel, L. N., Gobert, S., Sini, M., Boudouresque, C. F., et al. (2015). Towards a framework
 for assessment and management of cumulative human impacts on marine food webs. Conservation Biology, 29(4), 12281234.
- Giuliani, S., Lamberti, C. V., Sonni, C., Pellegrini, D. (2005). Mucilage impact on gorgonians in the Tyrrhenian Sea.
 Science of the Total Environment, 353(1-3), 340-349.
- Gobert, S., Chéry, A., Volpon, A., Pelaprat, C., Lejeune, P. (2014). The seascape as an indicator of environmental interest
 and quality of the Mediterranean benthos: the *in situ* development of a description index: the LIMA. In Underwater
 Seascapes. Springer, 277-291.
- Gobert, S., Sartoretto, S., Rico-Raimondino, V., Andral, B., Chery, A., Lejeune, P. et al. (2009). Assessment of the
 ecological status of Mediterranean French coastal waters as required by the Water Framework Directive using the Posidonia
 oceanica Rapid Easy Index: PREI. Marine Pollution Bulletin, 58(11), 1727-1733.
- Guarnieri, G., Bevilacqua, S., De Leo, F., Farella, G., Maffia, A., Terlizzi, A. et al. (2016). The challenge of planning
 conservation strategies in threatened seascapes: understanding the role of fine scale assessments of community response to
 cumulative human pressures. PloS ONE, 11(2), e0149253.
- Halfar, J., Strasser, M., Riegl, B., Godinez-Orta, L. (2006). Oceanography, sedimentology and acoustic mapping of a
 bryomol carbonate factory in the northern Gulf of California, Mexico. In: PEDLEY, H. M. & CARANNANTE, G. (eds)
 2006. Cool-Water Carbonates: Depositional Systems and Palaeoenvironmental Controls. Geological Society, London,
 Special Publications, 255, 197-215.
- Hall-Spencer, J. M. (1998). Conservation issues relating to maerl beds as habitats for molluscs. Journal of Conchology
 special publication 2, 271-286.
- Hall-Spencer, J. M., Harvey, B. P. (2019). Ocean acidification impacts on coastal ecosystem services due to habitat
 degradation. Emerging Topics in Life Sciences, 3(2), 197-206.
- Harmelin, J. G. (1978). Bryozoaires des Iles d'Hyères; II : inventaire des fonds détritiques. Parc national de Port-Cros Ed.,
 Travaux Scientifiques du Parc national de Port-Cros, 4: 127-148.
- Harmelin, J. G. (2017). *Pentapora fascialis*, a bryozoan under stress: condition on coastal hard bottoms at Port-Cros Island
 (Port-Cros national Park, France, Mediterranean) and other sites. Scientific Reports of Port-Cros National Park, 31: 125133.
- Harmelin, J. G., Duval, C. (1983). Localisation et dissémination des jeunes de l'oursin *Sphaerechinus granularis* (Lamarck)
 en Méditerranée. Rapports et Procès-verbaux des Réunions Commission Internationale pour l'Exploration Scientifique de
 la Mer Mediterranée, Monaco, 28, 267-269.
- Harmelin, J. G., Harmelin-Vivien, M. L. (1976). Observations *in situ* des aires de ponte de *Spicara smaris* (Pisces,
 Perciformes, Centracanthidae) dans les eaux de Port-Cros. Travaux Scientifiques du Parc national de Port-Cros, 2, 115120.
- Harmelin-Vivien, M. L., Harmelin, J. G., Chauvet, C., Duval, C., Galzin, R., Lejeune, P. et al. (1985). Evaluation visuelle
 des peuplements et populations de poisons, méthodes et problèmes. Revue d'écologie, 40, 467-539.

- Harvey, A. S., Harvey, R. M., Merton, E. (2017). The distribution, significance and vulnerability of Australian rhodolith
 beds: a review. Marine and Freshwater Research, 68(3), 411-428.
- Holon, F., Harmelin, J. G. (2014). Bryozoan reef, an unknown Mediterranean habitat? International Bryozoology
 Association Bulletin, 10, 3.
- Holon, F., Mouquet, N., Boissery, P., Bouchoucha, M., Delaruelle, G., Tribot, A. S. et al. (2015). Fine-scale cartography
 of human impacts along French Mediterranean coasts: a relevant map for the management of marine ecosystems. PLoS
- 991 ONE, 10(8), e0135473.
- Huvé, H. (1954). Contribution à l'étude des fonds à *Peyssonnelia polymorpha* (Zan.) Schmitz de la région de Marseille.
 Recueil des Travaux de la Station marine d'Endoume, 12 : 119-136.
- 994 Jac, C., Vaz, S. (2020) Abrasion superficielle des fonds par les arts trainants Méditerranée (surface Swept Area Ratio).
- Surface abrasion of seabeds by bottom contacting fishing gears Mediterranean Sea (surface Swept Area Ratio). IFREMER
 http://dx.doi.org/10.12770/8bed2328-a0fa-4386-8a3e-d6d146cafe54
- Jacquotte, R. (1962). Etude des fonds de maërl de Méditerranée. Recueil des Travaux de la Station marine d'Endoume, Fr.,
 28 (41): 141-235.
- James, D. W., Foster, M. S., O'Sullivan, J. (2006). Bryoliths (Bryozoa) in the Gulf of California1. Pacific Science, 60(1),
 117-124.
- 1001 Jódar-Pérez, A. B., Terradas-Fernández, M., López-Moya, F., Asensio-Berbegal, L., López-Llorca, L. V. (2020). 1002 Multidisciplinary Analysis of *Cystoseira* sensu lato (SE Spain) Suggest a Complex Colonization of the Mediterranean.
- 1003 Journal of Marine Science and Engineering, 8(12), 961.
- Joher, S., Ballesteros, E., Cebrian, E., Sánchez, N., Rodríguez-Prieto, C. (2012). Deep-water macroalgal-dominated coastal
 detritic assemblages on the continental shelf off Mallorca and Menorca (Balearic Islands, Western Mediterranean). Botanica
 marina, 55 (5): 485-497.
- Joher, S., Ballesteros, E., Rodríguez-Prieto, C. (2015). Contribution to the study of deep coastal detritic bottoms: the algal
 communities of the continental shelf off the Balearic Islands, Western Mediterranean. Mediterranean Marine Science,
 16(3): 573-590.
- 1010 Jones, N. S. (1950). Marine bottom communities. Biological Reviews, 25 (3), 283-313.
- 1011 Kamenos, N. A., Moore, P. G., Hall-Spencer, J. M. (2004). Nursery-area function of maerl grounds for juvenile queen 1012 scallops *Aequipecten opercularis* and other invertebrates. Marine Ecology Progress Series, 274, 183-189.
- 1013 Katsanevakis, S., Wallentinus, I., Zenetos, A., Leppäkoski, E., Çinar, M. E., Oztürk, B. et al. (2014). Impacts of invasive 1014 alien marine species on ecosystem services and biodiversity: a pan-European review. Aquatic Invasions, 9(4), 391-423.
- 1015 Kermagoret, C., Claudet, J., Derolez, V., Nugues, M. M., Ouisse, V., Quillien, N., et al. (2019). How does eutrophication 1016 impact bundles of ecosystem services in multiple coastal habitats using state-and-transition models. Ocean & Coastal
- 1017 Management, 174, 144-153.
- Kersting, D. K., Cebrian, E., Verdura, J., Ballesteros, E. (2017a). Rolling corals in the Mediterranean Sea. Coral Reefs, 36 (1), 245-245.
- 1020 Kersting, D. K., Cebrian, E., Verdura, J., Ballesteros, E. (2017b). A new *Cladocora caespitosa* population with unique ecological traits. Mediterranean Marine Science, 18 (1), 38-42.
- 1022 Khoury, C. (1987). Ichtyofaune des herbiers de posidonies du Parc National de Port-Cros : composition, éthologie 1023 alimentaire et rôle dans le réseau trophique (Doctoral dissertation, Aix-Marseille 2).
- Klein, J., Verlaque, M. (2008). The *Caulerpa racemosa* invasion: a critical review. Marine pollution bulletin, 56(2), 205 225.
- Klein, J. C., Verlaque, M. (2009). Macroalgal assemblages of disturbed coastal detritic bottoms subject to invasive species.
 Estuarine, coastal and shelf science, 82(3), 461-468.
- Konar, B., Riosmena-Rodriguez, R., Iken, K. (2006). Rhodolith bed: a newly discovered habitat in the North Pacific Ocean.
 Botanica Marina 49 (2006): 355–359
- Laborel, J. (1961). Le concrétionnement algal "coralligène" et son importance geomorphologique en Méditerranée. –
 Recueil des traveaux de la Station marine, Endoume, 23: 37-60

- Laborel, J., Pérès, J., Picard, M., Vacelet, J. (1961). Etude directe des fonds des parages de Marseille de 30 à 300 m avec
 la soucoupe plongeante Cousteau. Bulletin de l'Institut Océanographique de Monaco, 58 : 1–5.
- Laborel, J., Tailliez, P., Vacelet, J. (1976). Premières observations dans les eaux du parc national de Port-Cros à l'aide du
 sous-marin "Griffon" de la Marine Nationale. Travaux Scientifiques du Parc national de Port-Cros, 2: 121-130.
- Laffoley, D., Maltby, E., Vincent, M. A., Mee, L., Dunn, E., Gilliland, P. et al. (2004). The Ecosystem Approach. Coherent actions for marine and coastal environments. A report to the UK government. Peterborough, English Nature, 65 p.
- 1038 La Rivière, M., Aish, A., Auby, I., Ar Gall, E., Dauvin, J.C., de Bettignies, T. et al. (2017). Evaluation de la sensibilité des
- habitats élémentaires (DHFF) d'Atlantique, de Manche et de Mer du Nord aux pressions physiques. Rapport SPN 2017-4.
 MNHN. Paris, 93 p.
- La Rivière, M., Michez, N., Delavenne, J., Andres, S., Fréjefond, C., Janson, A. L. et al. (2021). Fiches descriptives des
 biocénoses benthiques de Méditerranée. UMS PatriNat (OFB-CNRS-MNHN), Paris, 660 p.
- Laubier, L. (1966). Le coralligène des Albères. Monographie biocénotique. Annales Institut Océanographique, Paris,
 43/2: 137-316.
- Littler, M. M., Littler, D. S. (1980). The evolution of thallus form and survival strategies in benthic marine macroalgae: field and laboratory tests of a functional form model. The American Naturalist, 116 (1), 25-44.
- Lombardi, C., Taylor, P. D., Cocito, S. (2014). Bryozoan constructions in a changing Mediterranean Sea. In: Goffredo, S.,
 Dubinsky, Z. (eds.), The Mediterranean Sea: Its history and present challenges. Springer, Dordrecht, 373-384.
- Lopez y Royo, C. L., Casazza, G., Pergent-Martini, C., Pergent, G. (2010). A biotic index using the seagrass *Posidonia oceanica* (BiPo), to evaluate ecological status of coastal waters. Ecological Indicators, 10(2), 380-389.
- Maciejewski, L., Lepareur, F., Viry, D., Bensettiti, F., Puissauve, R., Touroult, J. (2016). État de conservation des habitats:
 propositions de définitions et de concepts pour l'évaluation à l'échelle d'un site Natura 2000. Revue d'Ecologie, Terre et
 Vie, 71(1), 3-20.
- 1054 Mancini, I., Rigo, I., Oprandi, A., Montefalcone, M., Morri, C., Peirano, A., Vassallo, P., Paoli, C., Bianchi, C. N. (2020).
- 1055 What biotic indices tell us about ecosystem change: lessons from the seagrass *Posidonia oceanica*. Indices application on 1056 historical data. Vie et Milieu Life and Environment, 70 (3-4), 55-61.
- Mao, J., Burdett, H. L., McGill, R. A., Newton, J., Gulliver, P., Kamenos, N. A. (2020). Carbon burial over the last four
 millennia is regulated by both climatic and land use change. Global Change Biology, 26(4), 2496-2504.
- 1059 Marion, A. F. (1883). Esquisse d'une topographie zoologique du golfe de Marseille (Vol. 1, No. 1). Cayer et cie..
- Martin, S., Hall-Spencer, J. M. (2017). Effects of ocean warming and acidification on rhodolith/maërl beds. In
 Rhodolith/maërl beds: A global perspective, Springer, 55-85.
- 1062 Martin, S., Clavier, J., Chauvaud, L., Thouzeau, G. (2007). Community metabolism in temperate maerl beds. I. Carbon and 1063 carbonate fluxes. Marine Ecology Progress Series, 335, 19-29.
- Martin, C. S., Giannoulaki, M., De Leo, F., Scardi, M., Salomidi, M., Knittweis, L. et al. (2014). Coralligenous and maërl
 habitats: predictive modelling to identify their spatial distributions across the Mediterranean Sea. Scientific Reports, 4(1),
 1-9.
- Meinesz, A., Belsher, T., Thibaut, T., Antolic, B., Mustapha, K. B., Boudouresque, C. F. et al. (2001). The introduced green
 alga *Caulerpa taxifolia* continues to spread in the Mediterranean. Biological invasions, 3(2), 201-210.
- 1069 Meinesz, A., Boudouresque, C. F., Falconetti, C., Astier, J. M., Bay, D., Blanc, J. J., Bourcier, M., Cinelli, F., Cirik, S.,
- 1070 Cristiani, G., Di Geronimo, I., Giaccone, G., Harmelin, J. G., Laubier, L., Lovric, A. Z., Molinier, R., Soyer, J., Vamvakas,
 1071 C. (1983). Normalisation des symboles pour la représentation et la cartographie des biocénoses benthiques littorales de
 1072 Méditerranée. Annales de l'Institut Océanographique, 59 (2), 155-172.
- Michez, N., Dirberg, G., Bellan-Santini, D., Verlaque, M., Bellan, G., Pergent, G. et al. (2011). Typologie des biocénoses
 benthiques de Méditerranée, Liste de référence française et correspondances. Rapport SPN–2011 13, MNHN, Paris, 50 p.
- Michez, N., Fourt, M., Aish, A., Bellan, G., Bellan-Santini, D., Chevaldonné, P. et al. (2014). Typologie des biocénoses
 benthiques de Méditerranée Version 2. Rapport SPN–2014 33, MNHN, Paris, 26 p.
- 1077 Monnier, B. (2020). Quantification et dynamique spatio-temporelle des puits de carbone associés aux herbiers à *Posidonia*
- 1078 *oceanica*. (Manuscrit de thèse, Université de Corse Pascal Paoli FRES 3041 UMR CNRS SPE 6134 Faculté des sciences
- 1079 et techniques), 239 p.

- 1080 Monnier, B., Pergent, G., Mateo, M. Á., Carbonell, R., Clabaut, P., Pergent-Martini, C. (2021). Sizing the carbon sink
- 1081 associated with *Posidonia oceanica* seagrass meadows using very high-resolution seismic reflection imaging. Marine
- 1082 Environmental Research, 170, 105415.
- Monnier, B., Pergent, G., Mateo, M. Á., Clabaut, P., Pergent-Martini, C. (2022). Quantification of blue carbon stocks
 associated with *Posidonia oceanica* seagrass meadows in Corsica (NW Mediterranean). Science of The Total Environment,
 155864.
- Montefalcone, M. (2009). Ecosystem health assessment using the Mediterranean seagrass *Posidonia oceanica*: a review.
 Ecological Indicators, 9(4), 595-604.
- 1088 Montefalcone, M., Albertelli, G., Morri, C., Bianchi, C. N. (2007). Urban seagrass: status of *Posidonia oceanica* off Genoa city waterfront (Italy). Marine Pollution Bulletin, 54, 206-213.
- 1090 Montefalcone, M., Morri, C., Parravicini, V., Bianchi, C. N. (2015b). A tale of two invaders: divergent spreading kinetics 1091 of the alien green algae *Caulerpa taxifolia* and *Caulerpa cylindracea*. Biological Invasions, 17(9), 2717-2728.
- Montefalcone, M., Vassallo, P., Gatti, G., Parravicini, V., Paoli, C., Morri, C., Bianchi, C. N. (2015a). The exergy of a
 phase shift: ecosystem functioning loss in seagrass meadows of the Mediterranean Sea. Estuarine, Coastal and Shelf
 Science, 156, 186-194.
- Morri, C., Bavestrello, G., Bianchi, C. N. (1991). Faunal and ecological notes on some benthic cnidarian species from the
 Tuscan Archipelago and eastern Ligurian Sea (western Mediterranean). Bollettino dei Musei e degli Istituti Biologici
 dell'Università di Genova, 54-55 (1988-1989), 27-47.
- 1098 Morri, C., Peirano, A., Bianchi, C. N., Rodolfo-Metalpa, R. (2000). *Cladocora caespitosa*: a colonial zooxanthellate 1099 Mediterranean coral showing constructional ability. Reef Encounter, 27, 22-25.
- Mostajir, B., Amblard, C., Buffan-Dubau, E., de Wit, R., Lensi, R., Sime-Ngando, T. (2012). Les réseaux trophiques
 microbiens des milieux aquatiques et terrestres. J.C. Bertrand et al. Presses Universitaires de Pau et des Pays de l'Adour,
 28 p.
- Noisette, F., Egilsdottir, H., Davoult, D., Martin, S. (2013). Physiological responses of three temperate coralline algae from
 contrasting habitats to near-future ocean acidification. Journal of Experimental Marine Biology and Ecology, 448, 179 1105
- 1106 Odum, E. P. (1971): Fundamentals of ecology. 574 pp.; Philadelphia (W. B. Saunders Co)
- 1107 Oprandi, A., Bianchi, C. N., Karayali, O., Morri, C., Rigo, I., Montefalcone, M. (2021). RESQUE: A novel comprehensive 1108 approach to compare the performance of different indices in evaluating seagrass health. Ecological Indicators, 131, 108118.
- Oprandi, A., Mancini, I., Bianchi, C. N., Morri, C., Azzola, A., Montefalcone, M. (2022). Indices from the past: relevance
 in the status assessment of *Posidonia oceanica* meadows. In: Bouafif, C., Ouerghi, A. (eds), Proceedings of the 7th
 Mediterranean Symposium on Marine Vegetation. SPA/RAC, Tunis, 72-77.
- 1112 Ordines, F., Ramón, M., Rivera, J., Rodríguez-Prieto, C., Farriols, M. T., Guijarro, B. et al. (2017). Why long term trawled 1113 red algae beds off Balearic Islands (western Mediterranean) still persist? Regional Studies in Marine Science, 15, 39-49.
- Orekhova, N. A., Ovsyany, E. I. (2020). Organic Carbon and Particle-Size Distribution in the Littoral Bottom Sediments
 of the Laspi Bay (the Black Sea). Physical Oceanography, 27(3), 266-277.
- Paoli, C., Morten, A., Bianchi. C. N., Morri, C., Fabiano, M., Vassallo, P. (2016). Capturing ecological complexity: OCI,
 a novel combination of ecological indices as applied to benthic marine habitats. Ecological Indicators, 66, 86-102.
- 1118 Pérès, J. M. (1967). The Mediterranean benthos. Oceanography and Marine Biology Annual Review, 5, 449–533.
- 1119 Pérès, J. M. (1982). Zonations and organismic assemblages. In: Kinne, O. (ed.) Marine ecology, Vol. V, Ocean management, Part 1. Wiley, Chichester, 9-642.
- 1121 Pérès, J. M., Picard, J. (1951): Note sur les fonds coralligènes de la région de Marseille. Archives de zoologie 1122 expérimentale et générale, 88: 24-38.
- Pérès, J. M., Picard, J. (1964). Nouveau manuel de bionomie benthique de la mer Méditerranée. Recueil des Travaux de la
 Station marine d Endoume, 31 (47): 5-137.
- 1125 Pergent, G., Agnesi, S., Antonioli, P. A., Babbini, L., Belbacha, S., Ben Mustapha, K., Bianchi, C. N., Bitar, G., Cocito, S.,
- 1126 Deter, J., Garrabou, J., Harmelin, J. G., Holon, F., Mo, G., Montefalcone, M., Morri, C., Parravacini, V., Peirano, A.,

- Ramos-Esplá, A., Relini, G., Sartoretto, S., Semroud, R., Tunesi, L., Verlaque, M. (2015). Standard methods for
 inventorying and monitoring coralligenous and rhodoliths assemblages. RAC/SPA, Tunis, 20 pp.
- Pergent-Martini, C., Pergent, G., Monnier, B., Boudouresque, C. F., Morri, C., Valette-Sansevin, A. (2021). Contribution
 of *Posidonia oceanica* meadows in the context of climate change mitigation in the Mediterranean Sea. Marine
 Environmental Research, 165, 105236.
- 1132 Personnic, S., Boudouresque, C. F., Astruch, P., Ballesteros, E., Blouet, S., Bellan-Santini, D. et al. (2014). An Ecosystem-
- Based Approach to Assess the Status of a Mediterranean Ecosystem, the *Posidonia oceanica* Seagrass Meadow. PLoS ONE
 9(6): e98994.
- Piazzi, L., Cinelli, F. (2000). Effet' de l'expansion des Rhodophyceae introduites Acrothamnion preissii et Womersleyella *setacea* sur les communautés algales des rhizomes de Posidonia oceanica de Méditerranée occidentale. Cryptogamie
 Algologie, 21(3), 291-300.
- Piazzi, L., Balata, D., Cinelli, F. (2007). Invasions of alien macroalgae in Mediterranean coralligenous assemblages.
 Cryptogamie-Algologie, 28(3), 289-302.
- Piazzi, L., Gennaro, P., Cecchi, E., Bianchi, C. N., Cinti, M. F., Gatti, G., Guala, I., Morri, C., Sartoretto, F., Serena, F.,
 Montefalcone, M. (2021). Ecological status of coralligenous assemblages: ten years of application of the ESCA index from
 local to wide scale validation. Ecological Indicators, 121, 107077.
- Piazzi, L., Gennaro, P., Montefalcone, M., Bianchi, C. N., Cecchi, E., Morri, C., Serena, F. (2019). STAR: An integrated
 and standardized procedure to evaluate the ecological status of coralligenous reefs. Aquatic Conservation: Marine and
 Freshwater Ecosystems, 29, 189-201.
- Picard, J. (1965). Recherches qualitatives sur les biocénoses marines des substrats meubles dragables de la region
 marseillaise. Recueil des Travaux de la Station Marine d'Endoume, 52(36), 1-160 (10).
- Pikaver, A. H., Gilbert, C., Breton, F. (2004). An indicator set to measure the progress in the implementation of integrated
 coastal zone management in Europe. Ocean & Coastal Management, 47: 449-462.
- Provan, J. I. M., Murphy, S., Maggs, C. A. (2005). Tracking the invasive history of the green alga *Codium fragile* ssp.
 tomentosoides. Molecular Ecology, 14(1), 189-194.
- Quemmerais-Amice, F., Barrere, J., La Rivière, M., Contin, G., Bailly, D. (2020). A methodology and tool for mapping the
 risk of cumulative effects on benthic habitats. Frontiers in Marine Science, 7, 569205.
- R core team (2022). R: A language and environment for statistical computing. R Foundation for Statistical Computing,
 Vienna, Austria. URL <u>https://www.R-project.org/</u>.
- Rastorgueff, P. A., Bellan-Santini, D., Bianchi C. N., Bussotti, S., Chevaldonné, P., Guidetti, P. et al. (2015). An ecosystembased approach to evaluate the ecological quality of Mediterranean undersea caves. Ecological Indicators, 54: 137-152.
- 1158 Rees, I. (1999). Lag Veneer: a missing piece in the benthic biotopes jigsaw? Newsletter PMNHS, 2, 24-26.
- Rendina, F., Ferrigno, F., Appolloni, L., Donnarumma, L., Sandulli, R., Fulvio, G. (2020). Anthropic pressure due to lost
 fishing gears and marine litter on different rhodolith beds off the Campania Coast (Tyrrhenian Sea, Italy). Ecological
 Questions, 31(4), 1-17.
- Reynes, L., Thibaut, T., Mauger, S., Blanfuné, A., Holon, F., Cruaud, C., Couloux A. et al. (2021). Genomic signatures of
 clonality in the deep water kelp *Laminaria rodriguezii*. Molecular Ecology, 30(8), 1806-1822.
- Rowe, G., Wright, G. (1999). The Delphi technique as a forecasting tool: issues and analysis. International Journal of Forecasting, Volume 15, Issue 4, October 1999.
- Ruitton, S., Astruch, P., Blanfuné, A., Cabral, M., Thibaut, T., Boudouresque, C.F. (2020). Bridging risk assessment of
 human pressure and ecosystem status. Vie et Milieu/Life & Environment, 70(3-4), 37-53.
- Ruitton, S., Boudouresque, C. F., Thibaut T., Rastorgueff, P. A., Personnic, S., Boissery, P. et al. (2017). Guide
 méthodologique pour l'évaluation écosystémique des habitats marins. Frances. MIO publ., 161 p. DOI:
 10.13140/RG.2.2.23411.02085
- 1171 Ruitton, S., Personnic, S., Ballesteros, E., Bellan-Santini, D., Boudouresque, C. F., Chevaldonné, P., et al. (2014). An 1172 ecosystem-based approach to assess the status of the Mediterranean coralligenous habitat. *Proceedings of the 2nd*
- 1172 ecosystem-based approach to assess the status of the Mediterranean coralligenous habitat. *Proceedings of the 2nd* 1173 *Mediterranean symposium on the conservation of coralligenous and other calcareous bio-concretions*. Bouafif, C., Langar,
- 1174 H., Ouerghi, A. (eds.), RAC/SPA publ., Tunis: 153-158.

- 1175 Sala, E., Mayorga, J., Bradley, D., Cabral, R. B., Atwood, T. B., Auber, A., et al. (2021). Protecting the global ocean for 1176 biodiversity, food and climate. Nature, 1-6. https://doi.org/10.1038/s41586-021-03371-z
- 1177 Salomidi, M., Katsanevakis, S., Borja, A., Braeckman, U., Damalas, D., et al., 2012. Assessment of goods and services, 1178 vulnerability, and conservation status of European seabed biotopes: a stepping stone towards ecosystem-based marine
- 1179 spatial management. Mediterranean Marine Science, 13 (1), 49-88.
- 1180 Santos, R. O., James, W. R., Nelson, J. A., Rehage, J. S., Serafy, J., Pittman, S. J., Lirman, D. (2022). Influence of seascape 1181 spatial pattern on the trophic niche of an omnivorous fish. Ecosphere, 13(2), e3944.
- 1182 Sanz-Lázaro, C., Belando, M. D., Marín-Guirao, L., Navarrete-Mier, F., Marín, A. (2011). Relationship between
- 1183 sedimentation rates and benthic impact on maerl beds derived from fish farming in the Mediterranean. Marine
- 1184 Environmental Research, 71(1), 22-30.
- 1185 Sartoretto, S., Schohn, T., Bianchi, C. N., Morri, C., Garrabou, J., Ballesteros, E., Ruitton, S., Verlaque, M., Daniel, B., 1186 Charbonnel, E., Blouet, S., David, R., Féral, J. P., Gatti, G. (2017). An integrated method to evaluate and monitor the 1187 conservation state of coralligenous habitats: the INDEX-COR approach. Marine Pollution Bulletin, 120, 222-231.
- 1188 Savini, A., Basso, D., Bracchi, V. A., Corselli, C., Pennetta, M. (2012). Maerl-bed mapping and carbonate quantification 1189 on submerged terraces offshore the Cilento peninsula (Tyrrhenian Sea, Italy), Geodiversitas, 34(1), 77-98.
- 1190 Scémama, P., Kermagoret, C., Accornero-Picon, A., Alban, F., Astruch, P., Boemare, C., et al. (2020). A strategic approach 1191 to assess the bundle of ecosystem services provided by Posidonia oceanica meadows in the Bay of Marseille. Vie et 1192 Milieu/Life & Environment, 70(3-4), 197-207.
- 1193 Schiaparelli, S., Castellano, M., Povero, P., Sartoni, G., Cattaneo-Vietti, R. (2007). A benthic mucilage event in North-1194 Western Mediterranean Sea and its possible relationships with the summer 2003 European heatwave: short term effects on 1195 littoral rocky assemblages. Marine Ecology, 28(3), 341-353.
- 1196 Sciberras, M., Rizzo, M., Mifsud, J.R., Camilleri, K., Borg, J. A., Lanfranco, E. et al. (2009). Habitat structure and 1197 biological characteristics of maerl bed off the northeastern coast of the Maltese Islands (central Mediterranean). Marine. 1198 Biodiversity, 39, 251-264.
- 1199 Seitz, R. D., Wennhage, H., Bergström, U., Lipcius, R. N., Ysebaert, T. (2014). Ecological value of coastal habitats for 1200 commercially and ecologically important species. ICES Journal of Marine Science, 71(3), 648-665.
- 1201 Somaschini, A., Martini, N., Gravina, M. F., Belluscio, A., Corsi, F., Ardizzone, G. D. (1998). Characterization and 1202 cartography of some Mediterranean soft-bottom benthic communities (Ligurian Sea, Italy). Scientia Marina, 62 (1-2), 27-1203 36.
- 1204 Soykan, O., İlkyaz, A. T., Metin, G., Kinacigil, H. T. (2010). Growth and reproduction of blotched picarel (Spicara maena 1205 Linnaeus, 1758) in the central Aegean Sea, Turkey. Turkish Journal of Zoology, 34(4), 453-459.
- 1206 Souto, J., Reverter-Gil, O., Fernandez-Pulpeiro, E. 2010. Bryozoa from detritic bottoms in the Menorca Channel (Balearic 1207 Islands, western Mediterranean), with notes on the genus Cribellopora. Zootaxa, 2536(1), 36-52.
- 1208 Stamouli, C., Zenetos, A., Kallianiotis, A., Voultsiadou, E. 2022. Megabenthic invertebrate diversity in Mediterranean 1209 trawlable soft bottoms: a synthesis of current knowledge. Mediterranean Marine Science, 23 (3): 447-459.
- 1210 Steller, D. L., Riosmena-Rodríguez, R., Foster, M. S., Roberts, C. A. (2003). Rhodolith bed diversity in the Gulf of 1211 California: the importance of rhodolith structure and consequences of disturbance. Aquatic conservation: marine and 1212 freshwater ecosystems, 13(S1), S5-S20.
- 1213 Thibaut, T., Blanfuné, A., Boudouresque, C. F., Personnic, S., Ruitton, S., Ballesteros, E., et al. (2017). An ecosystem-1214 based approach to assess the status of Mediterranean algae-dominates shallow rocky reefs. Marine Pollution Bulletin 117: 1215 311-329.
- 1216 Thibaut, T., Blanfuné, A., Verlaque, M., Boudouresque, C. F., Ruitton, S. 2016. The Sargassum conundrum: very rare, 1217 threatened or locally extinct in the NW Mediterranean and still lacking protection. Hydrobiologia, 781(1), 3-23.
- 1218 Thiriet, P., Cheminée, A., Mangialajo, L., Francour, P. (2014). How 3D complexity of macrophyte-formed habitats affect 1219 the processes structuring fish assemblages within coastal temperate seascapes?. In Underwater Seascapes (pp. 185-199). 1220 Springer, Cham.
- 1221 Valette-Sansevin, A., Pergent, G., Buron, K., Pergent-Martini C., Damier, E. (2019). Continuous mapping of benthic
- 1222 habitats along the coast of Corsica: A tool for the inventory and monitoring of blue carbon ecosystems. Mediterranean 1223

- Van der Heijden, L. H., Kamenos, N. A. (2015). Reviews and syntheses: calculating the global contribution of coralline
 algae to total carbon burial. Biogeosciences, 12(21), 6429-6441.
- Vassallo, P., Bianchi, C. N., Paoli, C., Holon, F., Navone, A., Bavestrello, G., Cattaneo Vietti, R., Morri C. (2018). A
 predictive approach to benthic marine habitat mapping: Efficacy and management implications. Marine Pollution Bulletin,
 131, 218-232.
- Velimirov, B., Herndl, G., Kavka, G. (1984). Biomass distribution and physiological capabilities of bacteria in the water
 column above a sea grass system. In 2. Colloque International de Bacteriologie Marine, Brest (France), 1-5.
- Verlaque, M. (1990). Relations entre *Sarpa salpa* (Linnaeus, 1758) (Téléostéen, Sparidae), les autres poissons brouteurs et
 le phytobenthos algal méditerranéen. Oceanologica acta, 13(3), 373-388.
- 1233 Vidondo, B., Duarte, C. M. (1995). Seasonal growth of Codium bursa, a slow-growing Mediterranean macroalga: in situ
 1234 experimental evidence of nutrient limitation. Marine Ecology Progress Series, 123, 185-191.
- Watanabe, K., Yoshida, G., Hori, M., Umezawa, Y., Moki, H., Kuwae, T. (2020). Macroalgal metabolism and lateral carbon
 flows can create significant carbon sinks. Biogeosciences, 17(9), 2425-2440.
- 1237 Weinberg, S. (1996). Decouvrir la Méditerranée. Nathan Nature, Avon, France, 352 pp.
- 1238 Wilkie, I. C., Carnevali, M. C., Andrietti, F. (1996). Mechanical properties of the peristomial membrane of the cidaroid 1239 sea-urchin *Stylocidaris affinis*. Journal of Zoology, 238(3), 557-569.
- 1240 Wirtz, P., Debelius, H. (2003). Mediterranean and Atlantic invertebrate guide from Spain to Turkey, from Norway to
- 1241 Equator, ConchBooks, Hackenheim, Allemagne, 305p.

Table 1. Sampling sites position (DD: decimal degrees), depth at upper and deep zones (m) and

1	24	4
T	47	-

management level (MPA: Marine Protected area; NTZ: No-take zone; MUM: Multi-use management).

		U	pper zone		Ι				
Code	Sites	Latitude Longitude DD DD		Z (m)	Latitude DD	Longitude DD	Z (m)	Management level	
01COU	La Couronne	43.318006	5.068738	36	43.309006	5.069218	54	Natura 2000	
02CAR	Carry	43.322321	5.181404	37	43.31703	5.185064	51	Natura 2000	
03PRA	Baie du Prado	43.249276	5.341165	32	43.238208	5.311782	51	MPA-MUM	
04PLA	Planier	43.189937	5.224995	33	43.187317	5.226625	58	MPA-NTZ	
05PR	Passe de Riou	43.183998	5.367319	42	43.185715	5.355298	59	MPA-NTZ	
06SUG	Sugiton	43.207808	5.461533	40	43.20354	5.461815	62	MPA-MUM	
07CC	Cap Canaille	43.188278	5.550706	39	43.186743	5.547737	62	MPA-NTZ	
08IVE	Île Verte	43.158016	5.614341	49	43.154661	5.608425	68	MPA-MUM	
09EMB	Embiez	43.077151	5.740709	38	43.076248	5.733459	63	Natura 2000	
10AMP	Amphitria	43.043668	5.84977	39	43.041536	5.850354	61	Natura 2000	
11DF	Deux Frères	43.052152	5.869729	41	43.051563	5.875795	62	Natura 2000	
12TGR	Toulon Grande Rade	43.094181	6.001158	37	43.075055	5.995539	64	No protection	
13FG	Fourmigue de Giens	43.042368	6.067969	42	43.035908	6.068579	64	MPA-MUM	
14POR	Porquerolles Est	43.013374	6.257428	38	43.03322	6.297224	49	MPA-MUM	
15HB	Baie d'Hyères	43.064543	6.273882	40	43.054147	6.360791	63	MPA-MUM	
16BAG	Passe de Bagaud	43.015193	6.376252	41	43.022061	6.383424	63	MPA-MUM	
17VAI	Vaisseau	42.993327	6.404658	41	42.9905	6.404757	65	MPA-NTZ	
18CAV	Cavalaire	43.173947	6.555193	39	43.16926	6.560022	58	Natura 2000	
19CT	Cap Taillat	43.166685	6.659678	43	43.152653	6.669391	79	Natura 2000	
20CAM	Cap Camarat	43.193892	6.712775	41	43.188749	6.718136	68	Natura 2000	
21PAM	Pampelonne	43.255746	6.758933	42	43.255049	6.766981	66	No protection	
22ST	Saint Tropez	43.288836	6.642193	35	43.292658	6.664679	51	No protection	
23SAR	Sardinaux	43.31683	6.697555	44	43.318675	6.707096	60	No protection	
24DRA	Dramont	43.408298	6.842286	43	43.406108	6.836703	60	Natura 2000	
25AGA	Agay	43.41966	6.86717	41	43.417686	6.871251	61	Natura 2000	
26EST	Esterel	43.4493	6.92991	39	43.449293	6.934245	61	MPA-NTZ	
27TH	Théoule sur mer	43.50549	6.957715	28	43.506943	6.960811	50	MPA-MUM	
28ANT	Cap Antibes	43.541966	7.127123	36	43.537103	7.126363	59	Natura 2000	
29VIL	Villefranche sur mer	43.691278	7.319585	41	43.692724	7.314388	58	Natura 2000	

Table 2. Boxes, descriptors, weight (W) and status for the EBQI assessment (POM: Particulate Organic
Matter; HOM: High Organic Matter; LOM: Low Organic Matter).

						Status		
	Box	Descriptors	W	4	3	2	1	0
1	Rhodoliths	% cover (upper zone)	6	\geq 20 %	$20 > x \ge 10 \%$	$10 > x \ge 5 \%$	5 > x > 0 %	0 %
		% cover (deep zone)	-	\geq 10 %	$10 > x \ge 5 \%$	$5 > x \ge 1 \%$	1 > x > 0 %	0 %
2	Perennial macroalgae	% cover (upper zone)	4	\geq 2 %	$2 > x \ge 1 \%$	$1 > x \ge 0.2$ %	$0.2>x\geq 0~\%$	0 %
3-4	Seasonal erected	% cover (upper zone)		\geq 10 %	$10>x \ge 5\%$	$5 > x \ge 1 \%$	1 > x > 0 %	0 %
3-4	macroalgae	% cover (deep zone)	4	≥ 5 %	$5 > x \ge 2 \%$	$2 > x \ge 1 \%$	1 > x > 0 %	0 %
5	Herbivores	Alpha taxonomic richness	2	≥ 2		1		0
6	Sedimented POM	% pelitic (< 63 μ m) in the sediment	2	<0.02 %	$0.05 > x \ge 0.02 \%$	$0.1 > x \ge 0.05 \%$	$1 > x \ge 0.1 \%$	$\geq 1 \%$
7	Infauna	% Organic Matter in the sediment (status +2 if matte or remains of <i>Posidonia oceanica</i> in the sample)	5	$3 > x \ge 2 \%$	$4 > x \ge 3 \%$	$5 > x \ge 4 \%$	$2 > x \ge 0 \%$	≥5 %
8	Organic macrodetritus	% cover by litter	2	$10 > x \ge 5 \%$	$5 > x \ge 1$ %	< 1 %	$25 > x \ge 10 \%$	≥25 %
9a	Detritivores HOM	Mean density per m ²		0	0.6 > x > 0	$1 > x \ge 0.6$	2>x≥1	≥ 2
9b	Detritivores LOM	Mean density per m ²	- 3	≥ 2	$2 > x \ge 1$	$1 > x \ge 0.6$	0.6 > x > 0	0
10	Filter- and Suspension-feeders	Mean density per m ²	4	≥30	$30 > x \ge 15$	$15 > x \ge 10$	$10 > x \ge 5$	< 5
11	Planktivores	Alpha specific richness	1	≥ 2	-	1	-	0
12a	Carnivorous invertebrates	Alpha taxonomic richness	- 3	≥ 5	4	3	2	≤1
12b	Carnivorous vertebrates	Alpha taxonomic richness	3	≥5	4	3	2	≤ 1

1249

Box	Descriptors	Method						
	% cover (upper zone)	Photoquadrats (80 cm \times 80 cm) at upper zone						
Rhodoliths	% cover (deep zone)	Photoquadrats (80 cm \times 80 cm) at intermediate zone						
Perennial macroalgae	% cover (upper zone)	Photoquadrats (80 cm \times 80 cm) at upper zone						
Sassonal	% cover (upper zone)	Photoquadrats (80 cm \times 80 cm) at upper zone						
macroalgae	% cover (deep zone)	Photoquadrats (80 cm \times 80 cm) at intermediate zone						
Herbivores	Alpha taxonomic richness	SCUBA, photoquadrats and seascape videos						
Sedimented POM	% pelitic (< 63 μ m) in the sediment	3 sediment cores sampled per site. Grain size analysis (< 63 μ m)						
Infauna	% OM in the sediment (status +2 if matte or <i>Posidonia oceanica</i> remains in the sample)	3 sediment cores sampled per site. After drying the samples 48h at 60°C, burn it 4h at 400°C. The difference between the dry weight and the remain after burning is the dry mass of OM.						
Organic macrodetritus	% cover by litter	Photoquadrats (80 cm \times 80 cm) at the 2 depths						
Detritivores HOM	Mean density per m ²	Photoquadrats (80 cm \times 80 cm) at the 2 depths						
Detritivores LOM	Mean density per m ²	Photoquadrats (80 cm \times 80 cm) at the 2 depths						
Filter- and Suspension- feeders	Mean density per m ²	Photoquadrats (80 cm \times 80 cm) at the 2 depths						
Planktivores	Alpha specific richness	SCUBA, photoquadrats and seascape videos						
Carnivorous invertebrates	Alpha taxonomic richness	SCUBA, photoquadrats and seascape videos						
Carnivorous vertebrates	Alpha taxonomic richness	SCUBA, photoquadrats and seascape videos						
	RhodolithsPerennial macroalgaeSeasonal macroalgaeHerbivoresSedimented POMInfaunaOrganic macrodetritusDetritivores HOMDetritivores HOMFilter- and Suspension- feedersPlanktivoresCarnivorous invertebratesCarnivorous	Rhodoliths% cover (upper zone)Perennial macroalgae% cover (deep zone)Perennial macroalgae% cover (upper zone)Seasonal macroalgae% cover (upper zone)Herbivores% cover (deep zone)HerbivoresAlpha taxonomic 						

1251 Table 3. Method for the assessment of the descriptors for each functional compartment.

1252

1253 Table 4. Ecological status according to EBQI notation.

Colour code	Ecological status	EBQI notation
	Very good	$EBQI \ge 7.5$
	Good	$7.5 > EBQI \ge 6$
	Intermediate	$6 > EBQI \ge 4.5$
	Poor	$4.5 > \text{EBQI} \ge 3.5$
	Bad	EBQI < 3.5

1254

- 1256 1257 Table 5. Confidence index (CI) related with data quality or expert judgement (Criteria from Personnic
- et al., 2014).

CI	Criteria
4	Field data available, recent, and suitable with the recommended methods
3	Field data recent, partially completed with expert judgement
2	No quantitative field data but recent expert judgement
1	No quantitative field data but ancient expert judgement
0	No quantitative field data and no suitable expert judgement

1258

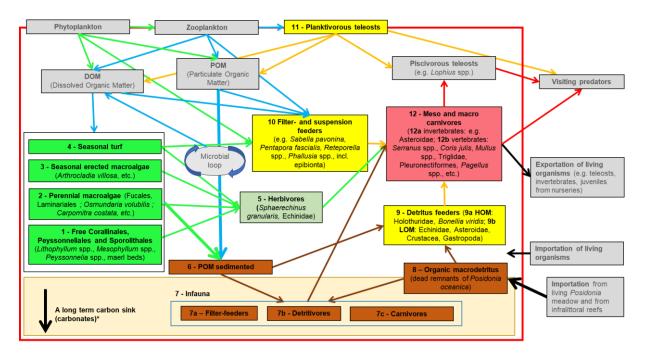
1260 Table 6. EBQI notation, status per box and Circularity value (Cir.) for the 29 sampling sites (see Fig.

1261 2 for location). Red: Poor; Yellow: Bad; Green: Intermediate; Blue: Good; Dark Blue: Very Good. UZ:

1262 Upper zone; DZ: Deep zone.

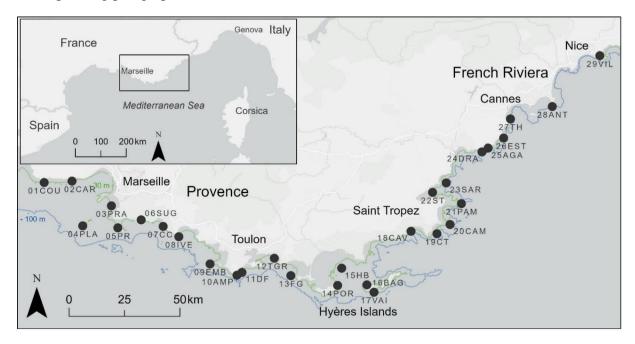
Code	Sites	1- UZ	1- DZ	2	3-4- UZ	3-4- DZ	5	6	7	8	9a	9b	10	11	12a	12b	EBQI	Cir.
01COU	La Couronne	0	0	0	1	0	0	1	4	2	4	3	0	0	0	2	2.88	0.44
02CAR	Carry	1	0	1	1	0	4	2	4	3	3	0	1	4	0	4	4.55	0.27
03PRA	Baie du Prado	1	1	1	2	1	2	1	2	3	4	1	2	0	2	4	4.34	0.46
04PLA	Planier	1	2	1	3	2	0	3	4	4	4	2	2	2	2	4	5.9	0.56
05PR	Passe de Riou	2	1	1	2	1	0	1	2	2	3	0	1	0	3	3	3.65	0.45
06SUG	Sugiton	1	1	1	1	1	0	1	1	4	1	0	3	2	1	1	3.30	0.42
07CC	Cap Canaille	1	1	0	1	1	4	3	4	3	1	0	0	2	1	1	3.92	0.58
08IVE	Île Verte	3	1	2	4	2	2	4	4	1	1	3	4	0	3	4	6.84	0.46
09EMB	Embiez	4	2	2	3	2	4	4	3	2	2	3	4	0	1	3	6.98	0.63
10AMP	Amphitria	0	1	0	1	1	0	2	4	3	3	1	0	0	1	0	3.09	0.58
11DF	Deux Frères	1	0	0	1	0	2	1	4	3	3	1	1	0	2	0	3.47	0.48
12TGR	Toulon Grande Rade	1	1	0	2	3	2	1	4	3	1	0	4	0	1	0	4.65	0.29
13FG	Fourmigue de Giens	1	2	2	3	1	0	3	4	3	1	1	3	0	3	2	5.52	0.41
14POR	Porquerolles Est	3	4	4	2	4	2	1	4	2	1	3	1	0	3	2	6.70	0.48
15HB	Baie d'Hyères	4	2	2	4	4	4	2	0	2	4	3	1	0	4	3	5.76	0.48
16BAG	Passe de Bagaud	4	4	4	4	4	4	1	3	2	1	2	1	2	4	1	7.15	0.52
17VAI	Vaisseau	4	2	4	4	4	0	3	4	3	3	1	4	0	0	3	7.53	0.39
18CAV	Cavalaire	1	3	1	2	2	4	1	4	3	0	1	3	0	4	1	5.63	0.27
19CT	Cap Taillat	4	2	1	2	1	4	1	0	2	2	3	4	2	4	1	5.21	0.41
20CAM	Cap Camarat	4	3	1	3	2	4	1	4	2	3	4	1	0	1	1	6.01	0.40
21PAM	Pampelonne	4	4	2	4	4	4	4	4	2	4	3	2	2	2	3	8.06	0.73
22ST	Saint Tropez	0	0	0	1	0	0	1	4	3	1	0	0	2	2	2	2.74	0.51
23SAR	Sardinaux	4	0	1	4	1	2	1	3	2	0	0	3	4	0	4	5.07	0.33
24DRA	Dramont	4	1	2	3	1	2	1	1	3	0	3	4	4	2	4	5.66	0.54
25AGA	Agay	1	1	1	2	1	0	1	4	1	1	3	0	0	4	4	4.03	0.33
26EST	Esterel	3	4	2	2	2	4	1	3	2	3	4	2	0	2	4	6.49	0.49
27TH	Théoule sur mer	1	0	0	2	1	2	0	0	3	3	1	0	0	1	2	2.05	0.43
28ANT	Cap Antibes	1	2	1	2	1	4	0	2	0	3	1	3	0	4	4	4.65	0.25
29VIL	Villefranche sur mer	1	0	1	2	1	2	1	4	4	1	2	2	2	3	4	5.00	0.54

1263

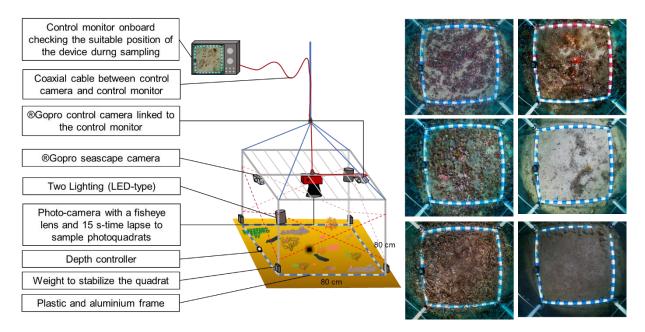


1265

Figure 1. Conceptual functional model of the Coastal Detrital Bottom Ecosystem. Arrows correspond to a flux of organic matter between boxes. Light grey boxes are not assessed directly. *See corresponding paragraph for more details about Carbon sink.



1270 Figure 2. Study area along the French Mediterranean coast and location of the 29 sampling sites.



1271

Figure 3. Diagram of the Biocube device. The pictures on the right show different types of CDB sampled on photoquadrats.

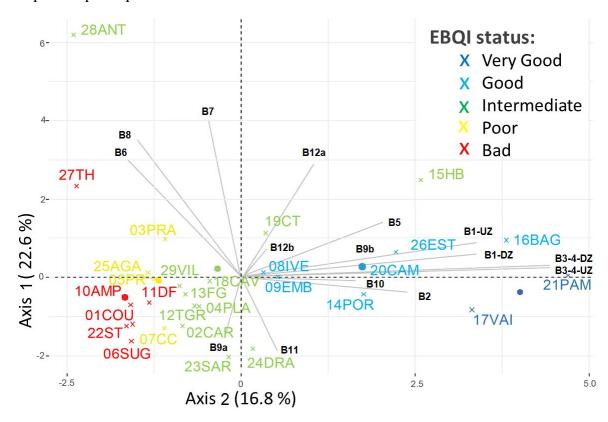
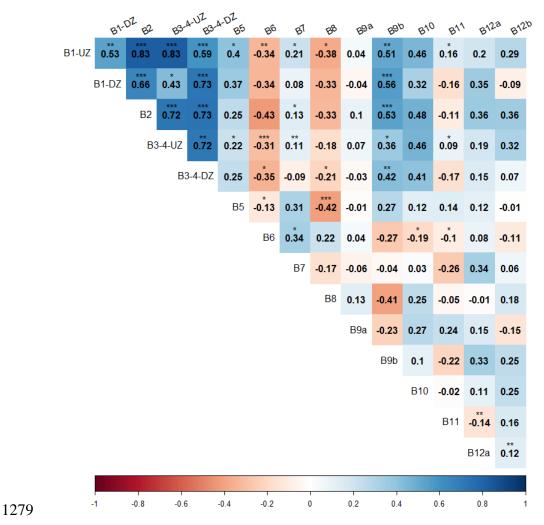
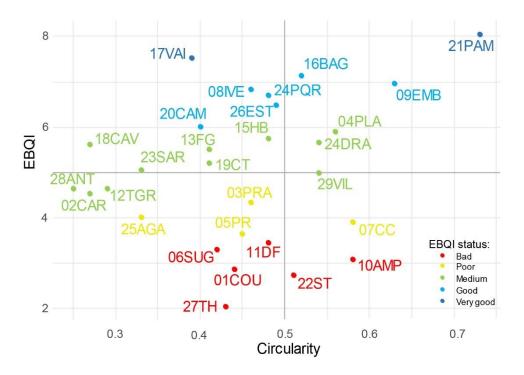


Figure 4. Principal Component Analysis. Sampling sites are coloured according to their EBQI notation.
Boxes descriptors are projected in light grey. Red: Poor; Yellow: Bad; Green: Intermediate; Blue:

- 1277 Good; Dark Blue: Very Good.
- 1278

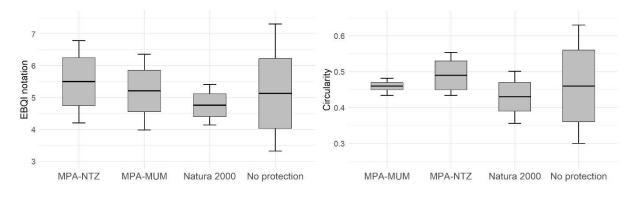


1280Figure 5. Spearman rank correlation between the fifteen descriptors related to ecosystem boxes of the1281coastal detrital bottoms. The number in bold is the correlation coefficient R. *: p < 0.05; **: p < 0.01;1282***: p < 0.001. Blue: positive correlation; Red: Negative correlation.



1283

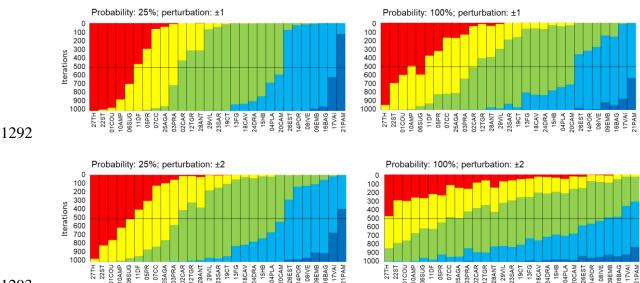
Figure 6. Scores of EBQI and Circularity for the 29 sites. Red: Poor; Yellow: Bad; Green: Intermediate;
Blue: Good; Dark Blue: Very Good.



1286

Figure 7. Box plots showing EBQI notation (left) and circularity value (right) according management
 level. The black crossbar corresponds to the mean EBQI notation, the grey rectangle corresponds to

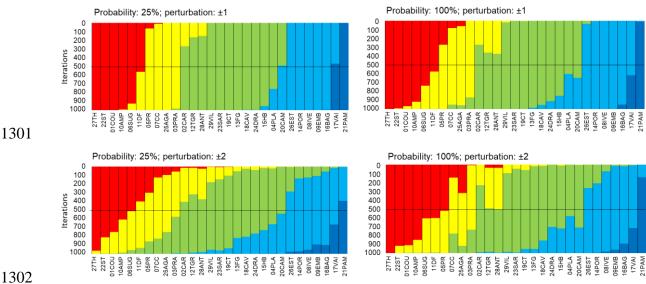
1289 the standard error, the vertical bars correspond to the 95% confidence interval.





1291

1294 Figure 8. Robustness of the EBQI with regard to the Ecological status per box. Sampling sites are 1295 sorted in ascending order according to the EBQI notation from left to right. In order to test the effect 1296 of the status per box on the EBQI (robustness), status values have been randomly perturbed (above, 1297 ± 1 ; below, ± 2) 25% (left) and 100% (right) of probability; 1000 iterations were performed. The change 1298 of the EBQI notation (bad through very good) of a site, for a given iteration, is shown by the colour of 1299 the new class in which it falls). Red: Poor; Yellow: Bad; Green: Intermediate; Blue: Good; Dark Blue: 1300 Very Good.



1303 Figure 9. Robustness of the EBQI with regard to the weighting per box. Sampling sites are sorted in 1304 ascending order according to the EBQI notation from left to right. In order to test the effect of the 1305 weighting per box on the EBQI (robustness), status values have been randomly perturbed (above, ± 1 ; 1306 below, ± 2) 25% (left) and 100% (right) of probability; 1000 iterations were performed. The change of the EBQI notation (bad through very good) of a site, for a given iteration, is shown by the colour of 1307 1308 the new class within which it falls. Red: Poor; Yellow: Bad; Green: Intermediate; Blue: Good; Dark 1309 Blue: Very Good.